Action Plan

Grantee: Columbus, OH

Grant: B-08-MN-39-0005

LOCCS Authorized Amount: Grant Award Amount: Status:	\$ 22,845,495.00 \$ 22,845,495.00 Reviewed and Approved
Estimated PI/RL Funds:	\$ 2,400,000.00
Total Budget:	\$ 25,245,495.00

Funding Sources

No Funding Sources Found

Narratives

Areas of Greatest Need:

Summary needs data identifying the geographic areas of greatest need in the grantee's jurisdiction - In the analysis of data related to the Neighborhood Stabilization Program (NSP) application, the City of Columbus (Columbus) examined data published by HUD under the NSP program and data provided at the local level by Columbus Staff and other local entities. As required under Section 2301(c)(2) of the Housing and Economic Recovery Act (HERA), the data is focused on three areas: 1. areas with the greatest percentage of home foreclosures, 2. areas with the highest percentage of homes financed by a sub-prime mortgage related loan, and 3. areas identified as likely to face a significant rise in the rate of home foreclosures. The data suggests a consistent pattern of areas most affected by foreclosures and the amount of vacant housing. HUD Data - HUD provided each jurisdiction receiving a NSP allocation data to suggest which areas currently experience foreclosure related problems and areas that may experience foreclosure related problems in the future. Each dataset is based either at the Census Block Group or Census Tract level and draws upon data from several sources that are used to predict whether or not a neighborhood has a high or low risk for foreclosed and abandoned homes. Map One illustrates which Census Block Groups within the City of Columbus scored the highest (worst) risk score for foreclosure and abandonment—a score of 10 on a scale between 1 and 10. Map Two shows which Census Block Groups within the City of Columbus have a high predicted "underlying problem foreclosure rate" based on data from the previous 18 months. The data sources used to compute the risk scores for each of these two maps are the same data sources used by HUD to determine allocations to each jurisdiction. Census Block Groups with 51% or more of the population with 120% or less Area Median Income are shown on Map Three. Local Data - A local non-profit research center, Community Research Partners (CRP) has performed extensive research on foreclosure filings and properties sold at the Franklin County Sheriff's Sale within the City of Columbus. Map Four illustrates those areas within the City with the greatest numbers of foreclosure filings per square mile, between January, 2007 and March, 2008. A measurement of density (as opposed to percentage) highlights areas with a mass of properties under foreclosure. Map Five highlights areas with the greatest density of properties subject to Sheriff's Sale between January, 2005 and March, 2008. The Areas with the highest density of mortgages with high interest rates are shown on Map Six (data originates from Real Quest June, 2008). The City of Columbus Department of Development tracks properties with vacant structures. As of October, 2008 the Vacant Housing list contained over 4,600 residential properties, excluding those that were momentarily vacant (for sale, for rent, etc.). Typically, these properties have been vacant for more than 6 months. Conclusions - The above described maps illustrate a large number of foreclosures and vacant structures in the center city neighborhoods around downtown. Map Seven combines the two HUD Datasets and the City Vacant Housing List. The areas colored brown represent those with a "foreclosure and abandonment" risk score of 10and an "underlying problem foreclosure rate" of 12.05%, the 75th percentile for the City. The map contains points representing vacant structures, generally suggesting a strong relationship between these three datasets. This data highlights the areas of Columbus in which the City will focus the majority of its NSP resources. The city will undertake additional research on this data and complete a market analysis to determine what eligible activities are best suited for each area. The original application and





the above described maps can be found at: http://finance.columbus.gov/con

Distribution and and Uses of Funds:

Foreclosed and vacant properties exist throughout the City, with pockets of abandoned and vacant properties affecting most Columbus neighborhoods - even neighborhoods that are otherwise stable. In fact, many areas outside the ones identified on Map 7, have high "abandonment and foreclosure" risk scores and many vacant properties. For this reason, the City will utilize its Land Banking efforts, such as demolition, property maintenance, and select acquisition, in an extended area. Map Three illustrates census block groups that qualify for NSP assisted Land Banking efforts. Although most Land Banking efforts will be focused on the areas of greatest need, the City anticipates some of these activities to occur throughout qualifying areas of the City, as defined in Map 3.

In general, the data examined by City Staff exhibits a concentrated pattern of home foreclosures, Sheriff Sales, and subprime mortgages in the neighborhoods around downtown Columbus and surrounding areas. These areas also contain a high number of structures on the City's Vacant Structures list. This is not to say vacant and foreclosed properties are confined strictly to these areas, but rather these areas have the highest concentration of foreclosures, vacant properties, mortgages with high interest rates, and evidence of this trend to continue (high vacancy rate, high predicted underlying problem foreclosure rate). The majority of NSP funds will focus on these areas, such as those areas highlighted on Map Seven. NSP funds will be used for the acquisition of abandoned and foreclosed properties, demolition of blighted structures, and the rehabilitation and redevelopment of vacant properties. Fortunately, several dedicated not-for-profit organizations work to distribute the NSP funds, it will study what types of activities should occur and where (such as identifying the areas are most suitable for homeownership projects), determine what other resources can be leveraged, and create a fair and open process by which the funds are distributed.

Definitions and Descriptions:

Low Income Targeting:

Acquisition and Relocation:

Public Comment:

Project Summary

Project #	Project Title	Grantee Activity #	Activity Title	Grantee Program
9999	Restricted Balance	No activities in t		
ADF-C	(C)Land Banking; Acquisition &	440502-010000505-898 S 22ND ST 440502-010001805-898 HEYL AVE.	ACQ-25% SETASIDE-898 S. 22ND ST. ACQ-898 HEYL AVE.	
		440502-010002338-1358 FULTON ST	ACQ-1358 FULTON ST	
		440502-010002709-588 RHOADS AVE	ACQ-588 RHOADS AVE	
		440502-010003215-899 LEONA AVE	ACQ-899 LEONA AVE	
		440502-010003509-871 GILBERT ST.	ACQ-25% SETASIDE-871 GILBERT ST.	
		440502-010003798-1072 E. LONG ST.	ACQ-1072 E, LONG ST.	
		440502-010004322-1444 OAK ST.	ACQ-1444 OAK ST.	
		440502-010004492-959 MILLER AVE	ACQ-959 MILLER AVE	
		440502-010004533-501 KIMBALL PL	ACQ-501 KIMBALL PL	
		440502-010005443-870 WAGER ST	ACQ-570 WAGER ST.	
		440502-010006444-272 N	ACQ-272 N 17TH ST	



17TH ST ACO-272 N 17TH ST 440502-010007071-388 S EUREKA AVE EUREKA AVE 440502-010007149-210 WEST PARK AVE WEST PARK AVE 440502-010007376-382 S WARREN AVE 440502-010007796-609-611 CARPENTER ST ST 440502-010009004-838-840 E. 4th Ave. 440502-010009020-817-819 BELLOWS AVE. BELLOWS AVE. 440502-010009303-1497 N FOURTH ST 440502-010009591-1092 S 22ND ST 440502-010010356-392 STODDARD AVE 440502-010010756-720 SIEBERT ST SIEBERT ST 440502-010010987-571 SIEBERT ST SIEBERT ST 440502-010011251-147-149 DAKOTA AVE DAKOTA AVE 440502-010011349-82 S WARREN AVE 440502-010011457-972 **CLEVELAND AVE** 440502-010011748-1111-1113 E 16TH AVE 440502-010011999-134 W PARK AVE PARK AVE 440502-010013529-985 CARPENTER ST 440502-010014027-853-855 ACQ-853-855 SEYMOUR SEYMOUR 440502-010014296-1035 LINWOOD AVE 440502-010014797-847-849 ACQ-25% SETASIDE-847-849 W RICH ST W RICH ST 440502-010015634-28 N OAKLEY AVE 440502-010015871-280 S. EUREKA AVE EUREKA AVE 440502-010017172-1221-1227 S 22ND ST 1227 S 22ND ST 440502-010017369-44 MEEK ACQ-44 MEEK AVE AVE 440502-010017384-28-30 CYPRESS AVE CYPRESS AVE 440502-010017866-773-775 E SECOND AVE AVE 440502-010018173-740 MILLER AVE 440502-010018651-142 STEVENS AVE 440502-010019403-961 OAKWOOD AVE OAKWOOD AVE 440502-010020332-323 S FURFKA AVF FURFKA AVF 440502-010021069-370 S OAKLEY AVE 440502-010021504-154 S WARREN AVE 440502-010021647-1122 HILDRETH AVE 440502-010021809-1036 **REINHARD AVE** 440502-010021918-795 S. CHAMPION AVE CHAMPION AVE 440502-010022491-939 ACQ-25% SETASIDE-939

ACQ-25% SETASIDE-388 S ACQ-25% SETASIDE-210 ACQ-382 S WARREN AVE ACQ-609-611 CARPENTER ACQ-838-840 E. 4th Ave. ACQ-25% SETASIDE-817-819 ACO-1497 N FOURTH ST ACQ-1092 S 22ND ST ACQ-392 STODDARD AVE ACQ-25% SETASIDE-720 ACQ-25% SETASIDE-571 ACQ-25% SETASIDE-147-149 ACQ-82 S WARREN AVE ACQ-972 CLEVELAND AVE ACQ-1111-1113 E 16TH AVE ACQ-25% SETASIDE-134 W ACQ-985 CARPENTER ST ACQ-1035 LINWOOD AVE ACQ-28 N OAKLEY AVE ACQ-25% SETASIDE-280 S. ACQ-25% SETASIDE-1221-ACQ-25% SETASIDE 28-30 ACQ-773-775 E SECOND ACQ-740 MILLER AVE ACQ-142 STEVENS AVE ACQ-25% SETASIDE-961 ACQ-25% SETASIDE-323 S ACQ-370 S OAKLEY AVE ACQ-154 S WARREN AVE ACQ-1122 HILDRETH AVE ACQ-1036 REINHARD AVE ACQ-25% SETASIDE-795 S.



WILSON AVE WILSON AVE 440502-010022642-206 N ACQ-206 N 22ND ST 22ND ST 440502-010024543-1253-ACQ-1253-1255 N FIFTH AVE 1255 N FIFTH AVE 440502-010024574-1292-ACO-1292-1294 N 5TH ST 1294 N. 5TH ST 440502-010025516-263-265 ACQ-263-265 S MONROE S MONROF AVE AVF 440502-010026114-1435 ACQ-1435 OAK OAK 440502-010026162-83 S. ACQ-25% SETASIDE-83 S. EUREKA AVE EUREKA AVE. 440502-010026980-939 ACQ-25% SETASIDE-939 STUDER AVE STUDER AVE 440502-010027120-2036 ACQ-010027120 FLORAL AVE 440502-010027964-1425-ACQ-1425-1427 HILDRETH 1427 HILDRETH AVE AVE 440502-010030287-41 ACQ-25% SETASIDE-41 DAKOTA AVE DAKOTA AVE 440502-010031025-143 ACQ-143 WILSON AVE WILSON AVE 440502-010031525-968-970 ACQ-968-970 HEYL AVE HEYL AVE 440502-010031986-363 ST. ACQ-363 ST.CLAIR AVE CLAIR AVE 440502-010033130-274 ACQ-25% SETASIDE-274 AVONDALE AVE AVONDALE AVE 440502-010033159-934 E ACQ-934 E 13TH AVE 13TH AVE 440502-010033749-1323 E ACQ-1373 E 17TH AVE 17TH AVE 440502-010033822-1078 E. ACQ-1078 E. 16TH AVE. 16TH AVE 440502-010034579-90 N ACQ-90 N RICHARDSON **RICHARDSON AVE** AVF ACQ-24-26 N EUREKA AVE 440502-010034641-24-26 N EUREKA AVE 440502-010035414-287 S ACQ-25% SETASIDE-287 S EUREKA AVE EUREKA AVE 440502-010035488-1540 -ACQ-1540-1542 OAK ST 1542 OAK ST 440502-010035803-146 N ACQ-25% SETASIDE-146 N OGDEN AVE OGDEN AVE 440502-010035977-806 S ACQ-806 S OHIO AVE OHIO AVE 440502-010036853-1643-ACQ-1643-1645 OAK ST 1645 OAK ST 440502-010037592-147 ACQ-25% SETASIDE-147 BEI VIDERE AVE BELVIDERE AVE 440502-010038418-297 ACQ-25% SETASIDE-297 WEST PARK AVE WEST PARK AVE 440502-010038679-42 WEST ACQ-25% SETASIDE-42 PARK AVE WEST PARK AVE 440502-010038837-208 S. ACQ-25% SETASIDE-208 S. PRINCETON AVE PRINCETON 440502-010038896-871 ACQ-25% SETASIDE-871 WILSON AVE WILSON AVE 440502-010038966-337 S ACQ-25% SETASIDE-337 S OGDEN AVE OGDEN AVE 440502-010040838-905 E ACQ-905 E 13TH 13TH 440502-010043623-973 ACQ-25% SETASIDE-973 WILSON AVE WILSON AVE ACQ-25% SETASIDE-334 N 440502-010044025-334 N OGDEN AVE OGDEN AVE 440502-010046173-1889 ACQ-1889 BUCHER ST BUCHER ST 440502-010046946/050986-ACQ-25% SETASIDE-1129 E 1129 E COLUMBUS ST COLUMBUS ST



440502-010047265-1399 ACQ-1399 GAULT ST. GAULT ST 440502-010047602-273-275 ACQ-273-275 N 17TH ST N 17TH ST 440502-010047999-617 E **GIBBARD AVE** 440502-010048319-1601 N **CLEVELAND AVE** AVE 440502-010048320-1597 CLEVELAND AVE 440502-010048398-1088 E. 15TH AVE. 440502-010048808-714 **REINHARD AVE** 440502-010049277-134 N. HARRIS AVE. 440502-010049561-1268 E 23RD AVE 440502-010050431-705 OAKWOOD 440502-010050823-1469 N CLEVELAND AVE AVE 440502-010051235-287 S. TERRACE AVE 440502-010051752-876 LINWOOD AVE 440502-010051979-789 **REINHARD AVE** 440502-010052742-156 N 20TH 440502-010053547-905 HEYL AVE 440502-010053702-1532 **RICHMOND AVE** 440502-010055107-230 S. EUREKA AVE. 440502-010055296-740 S **18TH ST** 440502-010055695-89-91 WHITETHORNE AVE AV/F 440502-010055984-344 LOEFFLER AVE 440502-010056249-82 CYPRESS AVE 440502-010056557-2672 SULLIVANT AVE 440502-010056649-992 WILSON AVE 440502-010057316-320 MIDLAND AVE 440502-010057412-865 LEONARD AVE 440502-010058459-261-263 HAWKES AVE 440502-010059214-1641-1643 MYRTLE AVE AVF 440502-010059397-1666 MINNESOTA AVE 440502-010059450-1455 MYRTLE AVE 440502-010059705-1707 MANCHESTER AVE AVE 440502-010059726-1486 **BRIARWOOD AVE** 440502-010060660-1414 E 18TH AVF 440502-010060715-1399 MAYNARD AVE 440502-010060722-1551 26TH AVE 440502-010060725-1337 E ACQ-1337 E 18TH AVE 18TH AVE

ACQ-617 E GIBBARD AVE ACQ-1601 N CLEVELAND ACQ-1597 CLEVELAND AVE ACQ-1088 E. 15TH AVE. ACQ-714 REINHARD AVE ACQ-134 N. HARRIS AVE. ACQ-1268 E 23RD AVE ACQ-705 OAKWOOD ACQ-1469 N CLEVELAND ACQ-287 S. TERRACE AVE ACQ-25% SETASIDE-876 LINWOOD AVE ACQ-789 REINHARD AVE ACQ-156 N 20TH ACQ-905 HEYL AVE ACQ-1532 RICHMOND AVE ACQ-25% SETASIDE-230 S. EUREKA AVE. ACQ-740 S 18TH ST ACQ-89-91 WHITETHORNE 344 LOEFFLE AVE ACQ-25% SETASIDE-82 CYPRESS AVE ACQ-2672 SULLIVANT AVE ACQ-25% SETASIDE-992 WILSON AVE ACQ-25% SETASIDE-320 MIDLAND AVE ACQ-865 LEONARD AVE ACQ-25% SETASIDE-261-63 HAWKES AVE. ACQ-1641-1643 MYRTLE ACQ-25% SETASIDE-1666 MINNESOTA AVE ACQ-25% SETASIDE-1455 MYRTLE AVE ACQ-1707 MANCHESTER ACQ-1486 BRIARWOOD AVE ACQ-1414 E 18TH AVE ACQ-1399 MAYNARD AVE ACQ-1551 26TH AVE



440502-010060727-1528-ACQ-1528-1530 DUXBERRY 1530 DUXBERRY AVE 440502-010060739-1434 MAYNARD AVE 440502-010060895-1569 CORDELL AVE 440502-010061039-1407 E 18TH AVE 440502-010061424-1485 **BRIARWOOD AVE** 440502-010062118-822 E. GIBBARD AVE 440502-010063642-490-492 ACQ-490-492 LILLEY AVE LILLEY AVE 440502-010063643-494-496 ACQ-494-496 LILLEY AVE LILLEY AVE 440502-010065033-1612 E **KENMORE RD** 440502-010065796-2227 SAFFORD AVE 440502-010067343-682 S OGDEN AVE 440502-010069207-661 **BINNS BLVD** 440502-010069489-2501 PARKWOOD AVE 440502-010070793-1876 E HUDSON AVE 440502-010070925-1925 GENESSEE AVE 440502-010073330-1217-1223 21ST AVE 440502-010074517-1238 LORETTA AVE 440502-010076355-948 E. 18TH AVE 440502-010076359-968 E 18TH AVE 440502-010076418-955 E. 18TH AVE 440502-010076619-1192 DUXBERRY 440502-010077049-883 MANSFIELD AVE 440502-010077147-2410 BANCROFT ST 440502-010079497-1118 25TH AVE 440502-010079544-1114-1116 E 23RD AVE 440502-010080305-1082 SEYMOUR 440502-010085871-1127-1129 E. 21ST AVE. 440502-010098776-1996 JOYCE AVE 440502-010108816-2094 PARKWOOD AVE 440502-010109029-2080 **BERRELL AVE** 440502-010109171-2119 DANBY DR 440502-010132085-2814 FERN AVE 440502-010166984-1827 **JERMAIN** 440502-2010 LAND BANK ACQUISITION 440502-2010 PROPERTY ACQUISITIONS-25% LH SET-ASIDE 440502-APPRAISALS-LAND BANKING

AVE ACQ-1434 MAYNARD AVE ACQ-1569 CORDELL AVE ACQ-1407 E 18TH AVE ACQ-1485 BRIARWOOD AVE ACQ-822 E. GIBBARD AVE. ACQ-1612 E KENMORE RD ACQ-25% SETASIDE - 2227 SAFFORD AVE ACQ-25% SETASIDE-682 S OGDEN AVE ACQ-661 BINNS BLVD ACQ-2501 PARKWOOD AVE ACQ-1876 E HUDSON AVE ACQ-1925 GENESSEE AVE ACQ-1217-1223 21ST ST ACQ-1238 LORETTA AVE ACQ-948 E. 18TH AVE ACQ-916 E 18TH AVE ACQ-955 E. 18TH AVE ACQ-1192 DUXBERRY ACQ-883 MANSFIELD AVE ACQ-2410 BANCROFT ST ACQ-1118 25TH AVE ACQ-1114-1116 E 23RD AVE ACQ-25% SETASIDE-1082 SEYMOUR ACQ-1127-1129 E. 21ST AVE. ACQ-1996 JOYCE AVE ACQ-2094 PARKWOOD AVE ACQ-2080 BERRELL AVE ACQ-2119 DANBY DR ACQ-2814 FERN AVE ACQ-1827 JERMAIN 2010 LAND BANK ACQUISITION 2010-PROPERTY ACQUISITIONS-25% LH SET-ASIDE APPRAISALS-LAND BANKING



ADF-D	(D)Demolish; Acquisition &	440502-HOLDING COSTS- LAND BANKING 440502-ASBESTOS TESTING & ABATEMENT- LAND BANKING 440502-DEMOLITION - LAND BANKING	HOLDING COSTS-LAND BANKING ASBESTOS TESTING & ABATEMENT - LAND BANK PROGRAM DEMOLITION-LANDBANKING
ADMIN-ADC	(B,C,D,E); Activity Delivery Costs	440501 - Land Bank Staff	Land Redevelopment Office
		440505 - Housing ADC 440505 - Housing Staff	Housing Activity Delivery Costs Housing Staff
		499049 - Environmental Nuisance Staff	Environmental Nuisance Staffing
ADMIN-P&A	10% Planning & Admin Cap	440500 - Fiscal Office	Development Fiscal Office
		440507-NSF Contracts	NSF Contracts
		450500 - Finance Staff	Finance and Management
		450500-Finance Staff Contracts	Staff Finance and Mgt. Staff
NSF-GS-E	(E)Redevelop; NSF-Guts to Studs	No activities in th	nis project
NSF-HO-E	(E)Redevelop; NSF-	440506-CDFAP 930 CARPENTER	CDFAP 930 CARPENTER
		440506-CHP 1304 LEE	CHP 1304 LEE
		440506-CHP 1309 SAMPSON	CHP 1309 SAMPSON
		440506-CHP 1312 LEE	CHP 1312 LEE
		440506-CHP 1333 SIGSBEE 440506-CHP 1347 SIGSBEE	
		440506-CHP 1352 Lee	CHP 1352 Lee
		440506-CHP 153 N 20th	CHP 153 N 20th
		440506-CHP 157 N 20th	CHP 157 N 20th
		440506-CHP 1585 E 12TH	CHP 1585 E 12TH
		440506-CHP 173 N 20th	CHP 173 N 20th
		440506-CHP 206 N 20th	CHP 206 N 20TH
		440506-COLUMBUS COMPACT-Lease Purchase	COLUMBUS COMPACT
		440506-FDA 136 Dakota	FDA 136 Dakota
		440506-FDA 140 W Park	FDA 140 W Park
		440506-FDA 145 CYPRESS	FDA 145 CYPRESS
		440506-FDA 149 CYPRESS	FDA 149 CYPRESS
		440506-FDA 158 W Park	FDA 158 W Park
		440506-FDA-36 Martin	FDA-36 Martin
		4410-440506-CCC-CONDO PROJECTS 4410-440506-CDFAP	NPSI/CCC/MAINMCALLISTE R/09 CDFAP
		4410-440506-CHP	CHP- SINGLE FAMILY
		4410-440506-CHP-1072 LONG CONDO PROJECTS 4410-440506/AHT/CUL	HOUSING COLUMBUS HOUSING PART. AFFORDABLE HOUSING TRUST/CUL
		4410-440509 COLUMBUS URBAN LEAGUE	CUL/HOMEBUYER ED
		4410-440509 MORPC/HOMEBUYER ED	MORPC/HOMEBUYER ED
4410-440509- OSU/Homebuyer Ed		Homebuyer Ed-OSU-440509	
		4410-	CHP/HOMEBUYER ED



		440509/CHP/HOMEBUYER ED	440509
		4410- 440509/HOTH/HOMEBUYER ED	HOTH/HOMEBUYER ED
NSF-RO-E	(E) Rental Over 50% AMI	440506-COLUMBUS COMPACT-Rental	Compact-Rental
SetAside-HO-B	(B) Purchase & Rehab; 25%	4410-440510-HFHGC	HFHGC-25% SET ASIDE
SetAside-RO-B	(B) Purchase & Rehab; 25%	4410-440511 BOULEVARD HOMES - 25% - RENTAL 4410-440511 CHP - WHITTIER 25% SET ASIDE - RENTAL 4410-440511 FRANKLINTON - 25% - RENTAL	
		4410-440511 HILLTOP-25% RENTAL 4410-440511-AHT 25% - RENTAL	HILLTOP HOUSING/NSP1/7- 0109/265 AHT/CORNERSTONE/NSP1/ 2-2610/272



Activities

Project # / ADF-C / (C)Land Banking; Acquisition & Demolition Fund

Grantee Activity Number:	440502-010000505-898 S 22ND ST
Activity Title:	ACQ-25% SETASIDE-898 S. 22ND ST.

Activity Type:	Activity Status:	
Land Banking - Acquisition (NSP Only)	Completed	
Project Number:	Project Title:	
ADF-C	(C)Land Banking; Acquisit	tion &
Projected Start Date:	Projected End Date:	
07/01/2009	09/01/2009	
Project Draw Block by HUD:	Project Draw Block Da	ate by HUD:
Not Blocked		
Activity Draw Block by HUD:	Activity Draw Block D	ate by HUD:
Not Blocked		
Block Drawdown By Grantee:	Total Budget:	\$ 22,233.50
Not Blocked	Most Impacted and	
National Objective:	Distressed Budget:	\$ 0.00
LH25: Funds targeted for housing for households whose incomes	Other Funds:	\$ 0.00
are at or under 50% Area Median Income.	Total Funds:	\$ 22,233.50

Benefit Report Type:

Area Benefit (Census)

Proposed Beneficiaries # of Persons	Total 5377	Low 2815	Mod 1122	Low/Mod% 73.22
Proposed Accomplishments # of Singlefamily Units # of Housing Units # of Properties	To 1 1 1	tal		
LMI%:				73.22

Proposed budgets for organizations carrying out Activity:

Responsible Organization	Organization Type	Proposed Budget
City of Columbus1	Unknown	\$ 22,233.50

Location Description:





898 S. 22ND STREET

Activity Description:

24CRF570.201(a) Acquisition -PROPERTY ACQUISITION FOR 25% SETASIDE

DEVELOPMENT PROJECT NAME: WHITTIER LANDING

Environmental Assessment:

Environmental Reviews: None

Activity Attributes: None

Activity Supporting Documents:





440502-010001805-898 HEYL AVE. ACQ-898 HEYL AVE.

Activity Type:	Activity Status:	
Land Banking - Acquisition (NSP Only)	Completed	
Project Number:	Project Title:	
ADF-C	(C)Land Banking; Acquis	ition &
Projected Start Date:	Projected End Date:	
08/18/2009	10/18/2009	
Project Draw Block by HUD:	Project Draw Block D	ate by HUD:
Not Blocked		
Activity Draw Block by HUD:	Activity Draw Block D	ate by HUD:
Not Blocked		
Block Drawdown By Grantee:	Total Budget:	\$ 14,698.47
Not Blocked	Most Impacted and	
National Objective:	Distressed Budget:	\$ 0.00
LMMI: Low, Moderate and Middle Income National Objective for	Other Funds:	\$ 0.00
NSP Only	Total Funds:	\$ 14,698.47

Benefit Report Type:

Area Benefit (Census)

Proposed Beneficiaries	Total	Low	Mod	Low/Mod%
# of Persons	2375	1303	619	80.93
Proposed Accomplishments	То	otal		
# of Singlefamily Units	1			
# of Housing Units	1			
# of Properties	1			
L				
LMI%:				80.93

Proposed budgets for organizations carrying out Activity:

Responsible Organization	Organization Type	Proposed Budget
City of Columbus1	Unknown	\$ 15,845.00

Location Description:

898 HEYL AVENUE

Activity Description:

24CRF570.201(a) Acquisition - LAND BANK PROPERTY ACQUISITION DEVELOPMENT PROJECT NAME: COMMUNITY DEVELOPMENT FOR ALL PEOPLE



Environmental Assessment:	
Environmental Reviews:	None
Activity Attributes:	None





440502-010002338-1358 FULTON ST ACQ-1358 FULTON ST

Activity Type:	Activity Status:		
Land Banking - Acquisition (NSP Only)	Completed		
Project Number:	Project Title:		
ADF-C	(C)Land Banking; Acquis	ition &	
Projected Start Date:	Projected End Date:		
05/21/2009	08/27/2009		
Project Draw Block by HUD:	Project Draw Block Date by HUD:		
Not Blocked			
Activity Draw Block by HUD:	Activity Draw Block D	ate by HUD:	
Not Blocked			
Block Drawdown By Grantee:	Total Budget:	\$ 2,077.26	
Not Blocked	Most Impacted and		
National Objective:	Distressed Budget:	\$ 0.00	
LMMI: Low, Moderate and Middle Income National Objective for	Other Funds:	\$ 0.00	
NSP Only	Total Funds:	\$ 2,077.26	

Benefit Report Type:

Area Benefit (Census)

Proposed Beneficiaries	Total	Low	Mod	Low/Mod%
# of Persons	1930	1182	271	75.28
Proposed Accomplishments	Тс	otal		
# of Singlefamily Units	1			
# of Housing Units	1			
# of Properties	1			
LMI%:				75.28

Proposed budgets for organizations carrying out Activity:

Responsible Organization	Organization Type	Proposed Budget
City of Columbus1	Unknown	\$ 2,077.26

Location Description:

1358 E. FULTON STREET, PARCEL 010-002338

Activity Description:





Environmental Assessment:	COMPLETED	
Environmental Reviews:	None	
Activity Attributes:	None	





440502-010002709-588 RHOADS AVE ACQ-588 RHOADS AVE

Activity Type:	Activity Status:		
Land Banking - Acquisition (NSP Only)	Completed		
Project Number:	Project Title:		
ADF-C	(C)Land Banking; Acquisi	tion &	
Projected Start Date:	Projected End Date:		
11/02/2009	01/02/2010		
Project Draw Block by HUD:	Project Draw Block Date by HUD:		
Not Blocked			
Activity Draw Block by HUD:	Activity Draw Block D	ate by HUD:	
Not Blocked			
Block Drawdown By Grantee:	Total Budget:	\$ 13,728.08	
Not Blocked	Most Impacted and		
National Objective:	Distressed Budget:	\$ 0.00	
MMI: Low, Moderate and Middle Income National Objective for	Other Funds:	\$ 0.00	
NSP Only	Total Funds:	\$ 13,728.08	

Benefit Report Type:

Area Benefit (Census)

Proposed Beneficiaries	Total	Low	Mod	Low/Mod%
# of Persons	1930	1182	271	75.28
Proposed Accomplishments	Тс	otal		
# of Singlefamily Units	1			
# of Housing Units	1			
# of Properties	1			
LMI%:				75.28

Proposed budgets for organizations carrying out Activity:

Responsible Organization	Organization Type	Proposed Budget
City of Columbus1	Unknown	\$ 14,855.00

Location Description:

588 RHOADS AVENUE, PARCEL 010-002709

Activity Description:



Environmental Assessment:	COMPLETED	
Environmental Reviews:	None	
Activity Attributes:	None	





440502-010003215-899 LEONA AVE ACQ-899 LEONA AVE

Activity Type:	Activity Status:			
Land Banking - Acquisition (NSP Only)	Completed			
Project Number:	Project Title:			
ADF-C	(C)Land Banking; Acquis	ition &		
Projected Start Date:	Projected End Date:			
10/13/2009	12/13/2009	•		
Project Draw Block by HUD:	Project Draw Block Date by HUD:			
Not Blocked				
Activity Draw Block by HUD:	Activity Draw Block D	ate by HUD:		
Not Blocked				
Block Drawdown By Grantee:	Total Budget:	\$ 5,222.55		
Not Blocked	Most Impacted and			
National Objective:	Distressed Budget:	\$ 0.00		
LMMI: Low, Moderate and Middle Income National Objective for	Other Funds:	\$ 0.00		
NSP Only	Total Funds:	\$ 5,222.55		

Benefit Report Type:

Area Benefit (Census)

Proposed Beneficiaries	Total	Low	Mod	Low/Mod%
# of Persons	2242	1421	559	88.31
Proposed Accomplishments	То	tal		
# of Singlefamily Units	1			
# of Housing Units	1			
# of Properties	1			
LMI%:				88.31

Proposed budgets for organizations carrying out Activity:

Responsible Organization	Organization Type	Proposed Budget
City of Columbus1	Unknown	\$ 6,440.00

Location Description:

899 LEONA AVENUE

Activity Description:



Environmental Assessment:	COMPLETED	
Environmental Reviews:	None	
Activity Attributes:	None	





440502-010003509-871 GILBERT ST. ACQ-25% SETASIDE-871 GILBERT ST.

Activity Type:	Activity Status:	
Land Banking - Acquisition (NSP Only)	Completed	
Project Number:	Project Title:	
ADF-C	(C)Land Banking; Acquisi	tion &
Projected Start Date:	Projected End Date:	
07/01/2009	08/27/2009	
Project Draw Block by HUD:	Project Draw Block D	ate by HUD:
Not Blocked		
Activity Draw Block by HUD:	Activity Draw Block D	ate by HUD:
Not Blocked		
Block Drawdown By Grantee:	Total Budget:	\$ 7,253.70
Not Blocked	Most Impacted and	
National Objective:	Distressed Budget:	\$ 0.00
LH25: Funds targeted for housing for households whose incomes	Other Funds:	\$ 0.00
are at or under 50% Area Median Income.	Total Funds:	\$ 7,253.70

Benefit Report Type:

Area Benefit (Census)

Proposed Beneficiaries	Total	Low	Mod	Low/Mod%
# of Persons	2375	1303	619	80.93
Proposed Accomplishments	Тс	otal		
# of Singlefamily Units	1			
# of Housing Units	1			
# of Properties	1			
LMI%:				80.93

Proposed budgets for organizations carrying out Activity:

Responsible Organization	Organization Type	Proposed Budget
City of Columbus1	Unknown	\$ 7,253.70

Location Description:

871 GILBERT STREET, PARCEL #010-003509

Activity Description:

24CRF570.201(a) Acquisition -PROPERTY ACQUISITION FOR 25% SETASIDE DEVELOPMENT PROJECT NAME: WHITTIER LANDING





Environmental Assessment:COMPLETEDEnvironmental Reviews:NoneActivity Attributes:NoneActivity Supporting Documents:

Community Development Systems Disaster Recovery Grant Reporting System (DRGR)



440502-010003798-1072 E. LONG ST. ACQ-1072 E, LONG ST.

Activity Type:	Activity Status:	
Land Banking - Acquisition (NSP Only)	Completed	
Project Number:	Project Title:	
ADF-C	(C)Land Banking; Acquis	ition &
Projected Start Date:	Projected End Date:	
05/21/2009	09/30/2009	
Project Draw Block by HUD:	Project Draw Block D	ate by HUD:
Not Blocked		
Activity Draw Block by HUD:	Activity Draw Block D	Date by HUD:
Not Blocked		
Block Drawdown By Grantee:	Total Budget:	\$ 7,268.78
Not Blocked	Most Impacted and	
National Objective:	Distressed Budget:	\$ 0.00
LMMI: Low, Moderate and Middle Income National Objective for	Other Funds:	\$ 0.00
NSP Only	Total Funds:	\$ 7,268.78

Benefit Report Type:

Area Benefit (Census)

Proposed Beneficiaries	Total	Low	Mod	Low/Mod%
# of Persons	1779	1104	300	78.92
Proposed Accomplishments	То	otal		
# of Singlefamily Units	1			
# of Housing Units	1			
# of Properties	1			
LMI%:				78.92

Proposed budgets for organizations carrying out Activity:

Responsible Organization	Organization Type	Proposed Budget
City of Columbus1	Unknown	\$ 7,518.78

Location Description:

1072 E. LONG ST, PARCEL #010-003798

Activity Description:

24CRF570.201(a) Acquisition - LAND BANK PROPERTY ACQUISITION DEVELOPMENT PROJECT NAME: 1072 LONG CONDO PROJECTS/NOBO CONDOS



Environmental Assessment:	COMPLETED	
Environmental Reviews:	None	
Activity Attributes:	None	
Activity Supporting Document	s:	No

Community Development Systems Disaster Recovery Grant Reporting System (DRGR)



440502-010004322-1444 OAK ST. ACQ-1444 OAK ST.

Activity Type:	Activity Status:	
Land Banking - Acquisition (NSP Only)	Completed	
Project Number:	Project Title:	
ADF-C	(C)Land Banking; Acquisi	ition &
Projected Start Date:	Projected End Date:	
07/30/2009	09/30/2009	
Project Draw Block by HUD:	Project Draw Block D	ate by HUD:
Not Blocked		
Activity Draw Block by HUD:	Activity Draw Block D	ate by HUD:
Not Blocked		
Block Drawdown By Grantee:	Total Budget:	\$ 22,071.76
Not Blocked	Most Impacted and	
National Objective:	Distressed Budget:	\$ 0.00
LMMI: Low, Moderate and Middle Income National Objective for	Other Funds:	\$ 0.00
NSP Only	Total Funds:	\$ 22,071.76

Benefit Report Type:

Area Benefit (Census)

Proposed Beneficiaries	Total	Low	Mod	Low/Mod%
# of Persons	4010	2126	645	69.10
Proposed Accomplishments	Тс	otal		
# of Singlefamily Units	1			
# of Housing Units	1			
# of Properties	1			
LMI%:				69.1

Proposed budgets for organizations carrying out Activity:

Responsible Organization	Organization Type	Proposed Budget
City of Columbus1	Unknown	\$ 22,091.76

Location Description:

1444 OAK ST.

Activity Description:



Environmental Assessment:	COMPLETED	
Environmental Reviews:	None	
Activity Attributes:	None	





440502-010004492-959 MILLER AVE ACQ-959 MILLER AVE

Activity Type:	Activity Status:	
Land Banking - Acquisition (NSP Only)	Completed	
Project Number:	Project Title:	
ADF-C	(C)Land Banking; Acquisi	tion &
Projected Start Date:	Projected End Date:	
11/02/2009	01/02/2010	
Project Draw Block by HUD:	Project Draw Block D	ate by HUD:
Not Blocked		
Activity Draw Block by HUD:	Activity Draw Block D	ate by HUD:
Not Blocked		
Block Drawdown By Grantee:	Total Budget:	\$ 16,824.14
Not Blocked	Most Impacted and	
National Objective:	Distressed Budget:	\$ 0.00
LMMI: Low, Moderate and Middle Income National Objective for	Other Funds:	\$ 0.00
NSP Only	Total Funds:	\$ 16,824.14

Benefit Report Type:

Area Benefit (Census)

Proposed Beneficiaries	Total	Low	Mod	Low/Mod%
# of Persons	5377	2815	1122	73.22
Proposed Accomplishments	Тс	otal		
# of Singlefamily Units	1			
# of Housing Units	1			
# of Properties	1			
LMI%:				73.22

Proposed budgets for organizations carrying out Activity:

Responsible Organization	Organization Type	Proposed Budget
City of Columbus1	Unknown	\$ 18,000.00

Location Description:

959 MILLER AVENUE, PARCEL 010-004492

Activity Description:



Environmental Assessment:	COMPLETED	
Environmental Reviews:	None	
Activity Attributes:	None	





440502-010004533-501 KIMBALL PL ACQ-501 KIMBALL PL

Activity Type:	Activity Status:	
Land Banking - Acquisition (NSP Only)	Completed	
Project Number:	Project Title:	
ADF-C	(C)Land Banking; Acquis	ition &
Projected Start Date:	Projected End Date:	
12/03/2009	02/03/2010	
Project Draw Block by HUD:	Project Draw Block D	ate by HUD:
Not Blocked		
Activity Draw Block by HUD:	Activity Draw Block D	ate by HUD:
Not Blocked		
Block Drawdown By Grantee:	Total Budget:	\$ 14,941.88
Not Blocked	Most Impacted and	
National Objective:	Distressed Budget:	\$ 0.00
LMMI: Low, Moderate and Middle Income National Objective for	Other Funds:	\$ 0.00
NSP Only	Total Funds:	\$ 14,941.88

Benefit Report Type:

Area Benefit (Census)

Proposed Beneficiaries	Total	Low	Mod	Low/Mod%
# of Persons	1930	1182	271	75.28
Proposed Accomplishments	Тс	otal		
# of Singlefamily Units	1			
# of Housing Units	1			
# of Properties	1			
LMI%:				75.28

Proposed budgets for organizations carrying out Activity:

Responsible Organization	Organization Type	Proposed Budget
City of Columbus1	Unknown	\$ 16,340.00

Location Description:

501 KIMBALL PLACE, PARCEL 010-045333

Activity Description:



Environmental Assessment:	COMPLETED	
Environmental Reviews:	None	
Activity Attributes:	None	





440502-010005443-870 WAGER ST ACQ-570 WAGER ST.

Activity Type:	Activity Status:	
Land Banking - Acquisition (NSP Only)	Completed	
Project Number:	Project Title:	
ADF-C	(C)Land Banking; Acquisi	ition &
Projected Start Date:	Projected End Date:	
08/13/2009	10/13/2009	
Project Draw Block by HUD:	Project Draw Block D	ate by HUD:
Not Blocked		
Activity Draw Block by HUD:	Activity Draw Block D	ate by HUD:
Not Blocked		
Block Drawdown By Grantee:	Total Budget:	\$ 11,597.44
Not Blocked	Most Impacted and	
National Objective:	Distressed Budget:	\$ 0.00
LMMI: Low, Moderate and Middle Income National Objective for	Other Funds:	\$ 0.00
NSP Only	Total Funds:	\$ 11,597.44

Benefit Report Type:

Area Benefit (Census)

Proposed Beneficiaries	Total	Low	Mod	Low/Mod%
# of Persons	2375	1303	619	80.93
Proposed Accomplishments	То	tal		
# of Singlefamily Units	1			
# of Housing Units	1			
# of Properties	1			
LMI%:				80.93

Proposed budgets for organizations carrying out Activity:

Responsible Organization	Organization Type	Proposed Budget
City of Columbus1	Unknown	\$ 11,597.44

Location Description:

870 WAGER ST.

Activity Description:



Environmental Assessment:	COMPLETED	
Environmental Reviews:	None	
Activity Attributes:	None	





440502-010006444-272 N 17TH ST ACQ-272 N 17TH ST

Activity Type:	Activity Status:	
Land Banking - Acquisition (NSP Only)	Completed	
Project Number:	Project Title:	
ADF-C	(C)Land Banking; Acquis	tion &
Projected Start Date:	Projected End Date:	
11/18/2009	01/18/2010	
Project Draw Block by HUD:	Project Draw Block Date by HUD:	
Not Blocked		
Activity Draw Block by HUD:	Activity Draw Block D	ate by HUD:
Not Blocked		
Block Drawdown By Grantee:	Total Budget:	\$ 13,318.84
Not Blocked	Most Impacted and	
National Objective:	Distressed Budget:	\$ 0.00
MMI: Low, Moderate and Middle Income National Objective for	Other Funds:	\$ 0.00
NSP Only	Total Funds:	\$ 13,318.84

Benefit Report Type:

Area Benefit (Census)

Proposed Beneficiaries	Total	Low	Mod	Low/Mod%
# of Persons	1779	1104	300	78.92
Proposed Accomplishments	То	tal		
# of Singlefamily Units	1			
# of Housing Units	1			
# of Properties	1			
L				
LMI%:				78.92

Proposed budgets for organizations carrying out Activity:

Responsible Organization	Organization Type	Proposed Budget
City of Columbus1	Unknown	\$ 14,360.00

Location Description:

272 N. 17TH STREET, PARCEL 010-006444

Activity Description:



Environmental Assessment:	COMPLETED	
Environmental Reviews:	None	
Activity Attributes:	None	





440502-010007071-388 S EUREKA AVE ACQ-25% SETASIDE-388 S EUREKA AVE

Activity Type:	Activity Status:		
Land Banking - Acquisition (NSP Only)	Completed		
Project Number:	Project Title:		
ADF-C	(C)Land Banking; Acquisi	ition &	
Projected Start Date:	Projected End Date:		
11/02/2009	01/02/2010		
Project Draw Block by HUD:	Project Draw Block Date by HUD:		
Not Blocked			
Activity Draw Block by HUD:	Activity Draw Block Date by HUD:		
Not Blocked			
Block Drawdown By Grantee:	Total Budget:	\$ 15,580.46	
Not Blocked	Most Impacted and		
National Objective:	Distressed Budget:	\$ 0.00	
LH25: Funds targeted for housing for households whose incomes	Other Funds:	\$ 0.00	
are at or under 50% Area Median Income.	Total Funds:	\$ 15,580.46	

Benefit Report Type:

Area Benefit (Census)

Proposed Beneficiaries	Total	Low	Mod	Low/Mod%
# of Persons	5512	2489	1147	65.97
Proposed Accomplishments	То	tal		
# of Singlefamily Units	1			
# of Housing Units	1			
# of Properties	1			
				05.07
LMI%:				65.97

Proposed budgets for organizations carrying out Activity:

Responsible Organization	Organization Type	Proposed Budget
City of Columbus1	Unknown	\$ 16,835.00

Location Description:

388 S. EUREKA AVENUE, PARCEL 010-007071

Activity Description:

24CRF570.201(a) Acquisition -PROPERTY ACQUISITION FOR 25% SETASIDE DEVELOPMENT PROJECT NAME: HABITAT





Environmental Assessment:COMPLETEDEnvironmental Reviews:NoneActivity Attributes:NoneActivity Supporting Documents:

Community Development Systems Disaster Recovery Grant Reporting System (DRGR)



440502-010007149-210 WEST PARK AVE ACQ-25% SETASIDE-210 WEST PARK AVE

Activity Type:	Activity Status:			
and Banking - Acquisition (NSP Only)	Completed			
Project Number:	Project Title:			
ADF-C	(C)Land Banking; Acquisi	ition &		
Projected Start Date:	Projected End Date:	Projected End Date:		
07/06/2009	08/27/2009			
Project Draw Block by HUD:	Project Draw Block Date by HUD:			
Not Blocked				
Activity Draw Block by HUD:	Activity Draw Block Date by HUD:			
Not Blocked				
Block Drawdown By Grantee:	Total Budget:	\$ 10,117.42		
Not Blocked	Most Impacted and			
National Objective:	Distressed Budget:	\$ 0.00		
H25: Funds targeted for housing for households whose incomes	Other Funds:	\$ 0.00		
are at or under 50% Area Median Income.	Total Funds:	\$ 10,117.42		

Benefit Report Type:

Area Benefit (Census)

Proposed Beneficiaries	Total	Low	Mod	Low/Mod%
# of Persons	6343	3717	1353	79.93
Proposed Accomplishments	Тс	otal		
# of Singlefamily Units	1			
# of Housing Units	1			
# of Properties	1			
LMI%:				79.93

Proposed budgets for organizations carrying out Activity:

Responsible Organization	Organization Type	Proposed Budget
City of Columbus1	Unknown	\$ 10,117.42

Location Description:

210 WEST PARK AVE, PARCEL #010-007149

Activity Description:

24CRF570.201(a) Acquisition -PROPERTY ACQUISITION FOR 25% SETASIDE DEVELOPMENT PROJECT NAME: BOULEVARD HOMES/FRANKLINTON DEV. GROUP



DEVELOPMENT PROJECT NAME: BOULEVARD HOMES

Environmental Assessment:	COMPLETED		
Environmental Reviews:	None		
Activity Attributes:	None		
Activity Supporting Documents:		None	





440502-010007376-382 S WARREN AVE ACQ-382 S WARREN AVE

Activity Type:	Activity Status:		
Land Banking - Acquisition (NSP Only)	Completed		
Project Number:	Project Title:		
ADF-C	(C)Land Banking; Acquisi	tion &	
Projected Start Date:	Projected End Date:		
11/02/2009	01/02/2010		
Project Draw Block by HUD:	Project Draw Block Date by HUD:		
Not Blocked			
Activity Draw Block by HUD:	Activity Draw Block D	ate by HUD:	
Not Blocked			
Block Drawdown By Grantee:	Total Budget:	\$ 23,897.10	
Not Blocked	Most Impacted and		
National Objective:	Distressed Budget:	\$ 0.00	
LMMI: Low, Moderate and Middle Income National Objective for	Other Funds:	\$ 0.00	
NSP Only	Total Funds:	\$ 23,897.10	

Benefit Report Type:

Area Benefit (Census)

Proposed Beneficiaries	Total	Low	Mod	Low/Mod%
# of Persons	5512	2489	1147	65.97
Proposed Accomplishments	То	tal		
# of Singlefamily Units	1			
# of Housing Units	1			
# of Properties	1			
LMI%:				65.97

Proposed budgets for organizations carrying out Activity:

Responsible Organization	Organization Type	Proposed Budget
City of Columbus1	Unknown	\$ 25,250.00

Location Description:

382 S. WARREN AVENUE, PARCEL 010-007378

Activity Description:





Environmental Assessment:	COMPLETED	
Environmental Reviews:	None	
Activity Attributes:	None	





Grantee Activity Number:

440502-010007796-609-611 CARPENTER ST

Activity Title:

ACQ-609-611 CARPENTER ST

Activity Type:	Activity Status:		
Land Banking - Acquisition (NSP Only)	Completed		
Project Number:	Project Title:		
ADF-C	(C)Land Banking; Acquis	ition &	
Projected Start Date:	Projected End Date:		
09/17/2009	11/17/2009		
Project Draw Block by HUD:	Project Draw Block Date by HUD:		
Not Blocked			
Activity Draw Block by HUD:	Activity Draw Block D	Date by HUD	
Not Blocked			
Block Drawdown By Grantee:	Total Budget:	\$ 25,142.7 ²	
Not Blocked	Most Impacted and		
National Objective:	Distressed Budget:	\$ 0.00	
LMMI: Low, Moderate and Middle Income National Objective for	Other Funds:	\$ 0.00	
NSP Only	Total Funds:	\$ 25,142.71	

Benefit Report Type:

Area Benefit (Census)

Proposed Beneficiaries # of Persons	Total 3401	Low 2151	Mod 553	Low/Mod% 79.51
Proposed Accomplishments # of Singlefamily Units	To 2	tal		
# of Housing Units	2			
# of Properties	1			
LMI%:				79.51

Proposed budgets for organizations carrying out Activity:

Responsible Organization	Organization Type	Proposed Budget
City of Columbus1	Unknown	\$ 25,250.00

Location Description:

609-611 CARPENTER STREET, PARCEL 010-088++

Activity Description:



Environmental Assessment:	COMPLETED
Environmental Reviews:	None
Activity Attributes:	None





440502-010009004-838-840 E. 4th Ave. ACQ-838-840 E. 4th Ave.

Activity Type:	Activity Status:		
Land Banking - Acquisition (NSP Only)	Completed		
Project Number:	Project Title:		
ADF-C	(C)Land Banking; Acquis	ition &	
Projected Start Date:	Projected End Date:		
11/16/2009	01/16/2010		
Project Draw Block by HUD:	Project Draw Block Date by HUD:		
Not Blocked			
Activity Draw Block by HUD:	Activity Draw Block D	Date by HUD:	
Not Blocked			
Block Drawdown By Grantee:	Total Budget:	\$ 14,748.45	
Not Blocked	Most Impacted and		
National Objective:	Distressed Budget:	\$ 0.00	
LMMI: Low, Moderate and Middle Income National Objective for	Other Funds:	\$ 0.00	
NSP Only	Total Funds:	\$ 14,748.45	

Benefit Report Type:

Area Benefit (Census)

Proposed Beneficiaries	Total	Low	Mod	Low/Mod%
# of Persons	1782	1088	379	82.32
Proposed Accomplishments	Тс	otal		
# of Singlefamily Units	2			
# of Housing Units	2			
# of Properties	1			
LMI%:				82.32

Proposed budgets for organizations carrying out Activity:

Responsible Organization	Organization Type	Proposed Budget
City of Columbus1	Unknown	\$ 17,000.00

Location Description:

838-840 E. 4th AVENUE, PARCEL 010-009004

Activity Description:



Environmental Assessment:	COMPLETED	
Environmental Reviews:	None	
Activity Attributes:	None	





Grantee Activity Number:

440502-010009020-817-819 BELLOWS AVE.

Activity Title:

ACQ-25% SETASIDE-817-819 BELLOWS AVE.

Activity Type:	Activity Status:	
Land Banking - Acquisition (NSP Only)	Completed	
Project Number:	Project Title:	
ADF-C	(C)Land Banking; Acquis	ition &
Projected Start Date:	Projected End Date:	
08/17/2009	10/17/2009	
Project Draw Block by HUD:	Project Draw Block D	ate by HUD:
Not Blocked		
Activity Draw Block by HUD:	Activity Draw Block D	Date by HUD:
Not Blocked		
Block Drawdown By Grantee:	Total Budget:	\$ 16,575.09
Not Blocked	Most Impacted and	
National Objective:	Distressed Budget:	\$ 0.00
LH25: Funds targeted for housing for households whose incomes	Other Funds:	\$ 0.00
are at or under 50% Area Median Income.	Total Funds:	\$ 16,575.09

Benefit Report Type:

Area Benefit (Census)

Proposed Beneficiaries # of Persons	Total 6343	Low 3717	Mod 1353	Low/Mod% 79.93
Proposed Accomplishments		tal	1000	10.00
# of Singlefamily Units # of Housing Units	2			
# of Properties	-			
LMI%:				79.93

Proposed budgets for organizations carrying out Activity:

Responsible Organization	Organization Type	Proposed Budget
City of Columbus1	Unknown	\$ 16,575.09

Location Description:

817-819 BELLOWS AVE.

Activity Description:



24CRF570.201(a) Acquisition -

PROPERTY ACQUISITION FOR 25% SETASIDE DEVELOPMENT PROJECT NAME: FRANKLINTON-25%-RENTAL-LUCAS HOMES

Environmental Assessment:	COMPLETED	
Environmental Reviews:	None	
Activity Attributes:	None	
Activity Supporting Documents	:	None





440502-010009303-1497 N FOURTH ST ACQ-1497 N FOURTH ST

Activity Type:	Activity Status:		
Land Banking - Acquisition (NSP Only)	Completed		
Project Number:	Project Title:		
ADF-C	(C)Land Banking; Acquis	ition &	
Projected Start Date:	Projected End Date:		
11/02/2009	01/02/2010		
Project Draw Block by HUD:	Project Draw Block Date by HUD:		
Not Blocked			
Activity Draw Block by HUD:	Activity Draw Block D	ate by HUD:	
Not Blocked			
Block Drawdown By Grantee:	Total Budget:	\$ 16,465.53	
Not Blocked	Most Impacted and		
National Objective:	Distressed Budget:	\$ 0.00	
LMMI: Low, Moderate and Middle Income National Objective for	Other Funds:	\$ 0.00	
NSP Only	Total Funds:	\$ 16,465.53	

Benefit Report Type:

Area Benefit (Census)

Proposed Beneficiaries	Total	Low	Mod	Low/Mod%
# of Persons	2214	1709	159	84.37
Proposed Accomplishments	То	tal		
# of Singlefamily Units	1			
# of Housing Units	1			
# of Properties	1			
LMI%:				84.37

Proposed budgets for organizations carrying out Activity:

Responsible Organization	Organization Type	Proposed Budget
City of Columbus1	Unknown	\$ 17,825.00

Location Description:

1497 N. FOURTH STREET, PARCEL 010-009303

Activity Description:



Environmental Assessment:	COMPLETED	
Environmental Reviews:	None	
Activity Attributes:	None	





440502-010009591-1092 S 22ND ST ACQ-1092 S 22ND ST

Activity Type:	Activity Status:		
Land Banking - Acquisition (NSP Only)	Completed		
Project Number:	Project Title:		
ADF-C	(C)Land Banking; Acquisi	ition &	
Projected Start Date:	Projected End Date:		
10/27/2009	12/27/2009		
Project Draw Block by HUD:	Project Draw Block Date by HUD:		
Not Blocked			
Activity Draw Block by HUD:	Activity Draw Block D	ate by HUD	
Not Blocked			
Block Drawdown By Grantee:	Total Budget:	\$ 9,349.98	
Not Blocked	Most Impacted and		
National Objective:	Distressed Budget:	\$ 0.00	
LMMI: Low, Moderate and Middle Income National Objective for	Other Funds:	\$ 0.00	
NSP Only	Total Funds:	\$ 9,349.98	

Benefit Report Type:

Area Benefit (Census)

Proposed Beneficiaries	Total	Low	Mod	Low/Mod%
# of Persons	3148	1211	779	63.21
Proposed Accomplishments	Т	otal		
# of Singlefamily Units	1			
# of Housing Units	1			
# of Properties	1			
LMI%:				63.21

Proposed budgets for organizations carrying out Activity:

Responsible Organization	Organization Type	Proposed Budget
City of Columbus1	Unknown	\$ 9,410.00

Location Description:

1092 S. 22ND STREET, PARCEL 010-009591

Activity Description:



Environmental Assessment:	COMPLETED	
Environmental Reviews:	None	
Activity Attributes:	None	





440502-010010356-392 STODDARD AVE ACQ-392 STODDARD AVE

Activity Type:	Activity Status:			
Land Banking - Acquisition (NSP Only)	Completed			
Project Number:	Project Title:	Project Title:		
ADF-C	(C)Land Banking; Acquisi	ition &		
Projected Start Date:	Projected End Date:			
10/05/2009	12/05/2009			
Project Draw Block by HUD:	Project Draw Block Date by HUD:			
Not Blocked				
Activity Draw Block by HUD:	Activity Draw Block D	ate by HUD:		
Not Blocked				
Block Drawdown By Grantee:	Total Budget:	\$ 15,224.43		
Not Blocked	Most Impacted and			
National Objective:	Distressed Budget:	\$ 0.00		
LMMI: Low, Moderate and Middle Income National Objective for	Other Funds:	\$ 0.00		
NSP Only	Total Funds:	\$ 15,224.43		

Benefit Report Type:

Area Benefit (Census)

Total	Low	Mod	Low/Mod%
4010	2126	645	69.10
То	tal		
1			
1			
1			
			69.1
	4010		4010 2126 645

Proposed budgets for organizations carrying out Activity:

Responsible Organization	Organization Type	Proposed Budget
City of Columbus1	Unknown	\$ 16,241.00

Location Description:

392 STODDARD AVENUE, PARCEL 010-010356

Activity Description:





Environmental Assessment:	COMPLETED	
Environmental Reviews:	None	
Activity Attributes:	None	





440502-010010756-720 SIEBERT ST ACQ-25% SETASIDE-720 SIEBERT ST

Activity Type:	Activity Status:			
Land Banking - Acquisition (NSP Only)	Completed	Completed		
Project Number:	Project Title:	Project Title:		
ADF-C	(C)Land Banking; Acquisi	tion &		
Projected Start Date:	Projected End Date:			
09/17/2009	11/17/2009			
Project Draw Block by HUD:	Project Draw Block Date by HUD:			
Not Blocked				
Activity Draw Block by HUD:	Activity Draw Block Date by HUD			
Not Blocked				
Block Drawdown By Grantee:	Total Budget:	\$ 21,568.46		
Not Blocked	Most Impacted and			
National Objective:	Distressed Budget:	\$ 0.00		
LH25: Funds targeted for housing for households whose incomes	Other Funds:	\$ 0.00		
are at or under 50% Area Median Income.	Total Funds:	\$ 21,568.46		

Benefit Report Type:

Area Benefit (Census)

Proposed Beneficiaries	Total	Low	Mod	Low/Mod%
# of Persons	2958	1270	744	68.09
Proposed Accomplishments	То	otal		
# of Singlefamily Units	1			
# of Housing Units	1			
# of Properties	1			
L MIQ/ -				CD 00
LMI%:				68.09

Proposed budgets for organizations carrying out Activity:

Responsible Organization	Organization Type	Proposed Budget
City of Columbus1	Unknown	\$ 22,500.00

Location Description:

720 SIEBERT STREET, PARCEL 010-010756

Activity Description:

24CRF570.201(a) Acquisition -PROPERTY ACQUISITION FOR 25% SETASIDE DEVELOPMENT PROJECT NAME: WHITTIER LANDING





Environmental Assessment:COMPLETEDEnvironmental Reviews:NoneActivity Attributes:NoneActivity Supporting Documents:

Community Development Systems Disaster Recovery Grant Reporting System (DRGR)



440502-010010987-571 SIEBERT ST ACQ-25% SETASIDE-571 SIEBERT ST

Activity Type:	Activity Status:		
Land Banking - Acquisition (NSP Only)	Completed	Completed	
Project Number:	Project Title:	Project Title:	
ADF-C	(C)Land Banking; Acquisi	ition &	
Projected Start Date:	Projected End Date:		
10/13/2009	12/13/2009		
Project Draw Block by HUD:	Project Draw Block Date by HUD:		
Not Blocked			
Activity Draw Block by HUD:	Activity Draw Block Date by HUD		
Not Blocked			
Block Drawdown By Grantee:	Total Budget:	\$ 22,145.30	
Not Blocked	Most Impacted and		
National Objective:	Distressed Budget:	\$ 0.00	
LH25: Funds targeted for housing for households whose incomes	Other Funds:	\$ 0.00	
are at or under 50% Area Median Income.	Total Funds:	\$ 22,145.30	

Benefit Report Type:

Area Benefit (Census)

Proposed Beneficiaries	Total	Low	Mod	Low/Mod%
# of Persons	2958	1270	744	68.09
Proposed Accomplishments	T	otal		
# of Singlefamily Units	1			
# of Housing Units	1			
# of Properties	1			
L M10/ -				68.00
LMI%:				68.09

Proposed budgets for organizations carrying out Activity:

Responsible Organization	Organization Type	Proposed Budget
City of Columbus1	Unknown	\$ 25,300.00

Location Description:

571 SIEBERT STREET

Activity Description:

24CRF570.201(a) Acquisition -PROPERTY ACQUISITION FOR 25% SETASIDE DEVELOPMENT PROJECT NAME: WHITTIER LANDING





Environmental Assessment:COMPLETEDEnvironmental Reviews:NoneActivity Attributes:NoneActivity Supporting Documents:

Community Development Systems Disaster Recovery Grant Reporting System (DRGR)



440502-010011251-147-149 DAKOTA AVE ACQ-25% SETASIDE-147-149 DAKOTA AVE

Activity Type:	Activity Status:	
Land Banking - Acquisition (NSP Only)	Completed	
Project Number:	Project Title:	
ADF-C	(C)Land Banking; Acquisi	tion &
Projected Start Date:	Projected End Date:	
12/03/2009	02/03/2010	
Project Draw Block by HUD:	Project Draw Block Date by HUD:	
Not Blocked		
Activity Draw Block by HUD:	Activity Draw Block Date by HUI	
Not Blocked		
Block Drawdown By Grantee:	Total Budget:	\$ 19,955.52
Not Blocked	Most Impacted and	
National Objective:	Distressed Budget:	\$ 0.00
LH25: Funds targeted for housing for households whose incomes	Other Funds:	\$ 0.00
are at or under 50% Area Median Income.	Total Funds:	\$ 19,955.52

Benefit Report Type:

Area Benefit (Census)

Proposed Beneficiaries	Total	Low	Mod	Low/Mod%
# of Persons	6343	3717	1353	79.93
Proposed Accomplishments	Тс	otal		
# of Singlefamily Units	2			
# of Housing Units	2			
# of Properties	1			
LMI%:				79.93

Proposed budgets for organizations carrying out Activity:

Responsible Organization	Organization Type	Proposed Budget
City of Columbus1	Unknown	\$ 21,500.00

Location Description:

147-149 DAKOTA AVENUE, PARCEL 010-011251

Activity Description:

24CRF570.201(a) Acquisition -PROPERTY ACQUISITION FOR 25% SETASIDE DEVELOPMENT PROJECT NAME: SULLIVANT HOMES



Environmental Assessment:COMPLETEDEnvironmental Reviews:NoneActivity Attributes:NoneActivity Supporting Documents:

Community Development Systems Disaster Recovery Grant Reporting System (DRGR)



440502-010011349-82 S WARREN AVE ACQ-82 S WARREN AVE

Activity Type:	Activity Status:			
Land Banking - Acquisition (NSP Only)	Completed	Completed		
Project Number:	Project Title:	Project Title:		
ADF-C	(C)Land Banking; Acquis	ition &		
Projected Start Date:	Projected End Date:	Projected End Date:		
05/21/2009	08/27/2009			
Project Draw Block by HUD:	Project Draw Block Date by HUD:			
Not Blocked				
Activity Draw Block by HUD:	Activity Draw Block Date by HUD:			
Not Blocked				
Block Drawdown By Grantee:	Total Budget:	\$ 5,879.32		
Not Blocked	Most Impacted and			
National Objective:	Distressed Budget:	\$ 0.00		
LMMI: Low, Moderate and Middle Income National Objective for	Other Funds:	\$ 0.00		
NSP Only	Total Funds:	\$ 5,879.32		

Benefit Report Type:

Area Benefit (Census)

Proposed Beneficiaries	Total	Low	Mod	Low/Mod%
# of Persons	2960	1178	824	67.64
Proposed Accomplishments	То	tal		
# of Singlefamily Units	1			
# of Housing Units	1			
# of Properties	1			
LMI%:				67.64

Proposed budgets for organizations carrying out Activity:

Responsible Organization	Organization Type	Proposed Budget
City of Columbus1	Unknown	\$ 5,879.32

Location Description:

82 S. WARREN AVENUE, PARCEL 010-011349

Activity Description:



Environmental Assessment:	COMPLETED	
Environmental Reviews:	None	
Activity Attributes:	None	





440502-010011457-972 CLEVELAND AVE ACQ-972 CLEVELAND AVE

Activity Type:	Activity Status:		
Land Banking - Acquisition (NSP Only)	Completed		
Project Number:	Project Title:		
ADF-C	(C)Land Banking; Acquisi	ition &	
Projected Start Date:	Projected End Date:		
09/24/2009	11/24/2009		
Project Draw Block by HUD:	Project Draw Block Date by HUD:		
lot Blocked			
Activity Draw Block by HUD:	Activity Draw Block D	ate by HUD	
Not Blocked			
Block Drawdown By Grantee:	Total Budget:	\$ 4,076.38	
Not Blocked	Most Impacted and		
National Objective:	Distressed Budget:	\$ 0.00	
MMI: Low, Moderate and Middle Income National Objective for	Other Funds:	\$ 0.00	
NSP Only	Total Funds:	\$ 4,076.38	

Benefit Report Type:

Area Benefit (Census)

Proposed Beneficiaries	Total	Low	Mod	Low/Mod%
# of Persons	1782	1088	379	82.32
Proposed Accomplishments	То	tal		
# of Singlefamily Units	1			
# of Housing Units	1			
# of Properties	1			
LMI%:				82.32

Proposed budgets for organizations carrying out Activity:

Responsible Organization	Organization Type	Proposed Budget
City of Columbus1	Unknown	\$ 5,500.00

Location Description:

972 CLEVELAND AVENUE, PARCEL 010-011457

Activity Description:





Environmental Assessment:	COMPLETED	
Environmental Reviews:	None	
Activity Attributes:	None	





440502-010011748-1111-1113 E 16TH AVE ACQ-1111-1113 E 16TH AVE

Activity Type:	Activity Status:		
Land Banking - Acquisition (NSP Only)	Completed		
Project Number:	Project Title:		
ADF-C	(C)Land Banking; Acquisi	tion &	
Projected Start Date:	Projected End Date:		
10/05/2009	12/05/2009		
Project Draw Block by HUD:	Project Draw Block Date by HUD:		
Not Blocked			
Activity Draw Block by HUD:	Activity Draw Block Date by HUD		
Not Blocked			
Block Drawdown By Grantee:	Total Budget:	\$ 11,452.09	
Not Blocked	Most Impacted and		
National Objective:	Distressed Budget:	\$ 0.00	
LMMI: Low, Moderate and Middle Income National Objective for	Other Funds:	\$ 0.00	
NSP Only	Total Funds:	\$ 11,452.09	

Benefit Report Type:

Area Benefit (Census)

Proposed Beneficiaries	Total	Low	Mod	Low/Mod%
# of Persons	1778	999	461	82.11
Proposed Accomplishments	То	otal		
# of Singlefamily Units	2			
# of Housing Units	2			
# of Properties	1			
LMI%:				82.11

Proposed budgets for organizations carrying out Activity:

Responsible Organization	Organization Type	Proposed Budget
City of Columbus1	Unknown	\$ 12,380.00

Location Description:

1111-1113 E. 16TH AVENUE, PARCEL 010-011748

Activity Description:



Environmental Assessment:	COMPLETED	
Environmental Reviews:	None	
Activity Attributes:	None	





440502-010011999-134 W PARK AVE ACQ-25% SETASIDE-134 W PARK AVE

Activity Type:	Activity Status:		
Land Banking - Acquisition (NSP Only)	Completed		
Project Number:	Project Title:		
ADF-C	(C)Land Banking; Acquis	ition &	
Projected Start Date:	Projected End Date:		
11/02/2009	12/02/2010		
Project Draw Block by HUD:	Project Draw Block Date by HUD:		
Not Blocked			
Activity Draw Block by HUD:	Activity Draw Block D	ate by HUD:	
Not Blocked			
Block Drawdown By Grantee:	Total Budget:	\$ 13,289.36	
Not Blocked	Most Impacted and		
National Objective:	Distressed Budget:	\$ 0.00	
LH25: Funds targeted for housing for households whose incomes	Other Funds:	\$ 0.00	
are at or under 50% Area Median Income.	Total Funds:	\$ 13,289.36	

Benefit Report Type:

Area Benefit (Census)

Proposed Beneficiaries	Total	Low	Mod	Low/Mod%
# of Persons	6343	3717	1353	79.93
Proposed Accomplishments	Тс	otal		
# of Singlefamily Units	1			
# of Housing Units	1			
# of Properties	1			
LMI%:				79.93

Proposed budgets for organizations carrying out Activity:

Responsible Organization	Organization Type	Proposed Budget
City of Columbus1	Unknown	\$ 14,360.00

Location Description:

134 W PARK AVENUE, PARCEL 010-011999

Activity Description:

24CRF570.201(a) Acquisition -PROPERTY ACQUISITION FOR 25% SETASIDE DEVELOPMENT PROJECT NAME: BOULEVARD HOMES





Environmental Assessment:COMPLETEDEnvironmental Reviews:NoneActivity Attributes:NoneActivity Supporting Documents:

Community Development Systems Disaster Recovery Grant Reporting System (DRGR)



440502-010013529-985 CARPENTER ST ACQ-985 CARPENTER ST

Activity Type:	Activity Status:		
Land Banking - Acquisition (NSP Only)	Completed		
Project Number:	Project Title:		
ADF-C	(C)Land Banking; Acquis	tion &	
Projected Start Date:	Projected End Date:		
08/31/2009	10/30/2009		
Project Draw Block by HUD:	Project Draw Block Date by HUD:		
Not Blocked			
Activity Draw Block by HUD:	Activity Draw Block D	ate by HUD:	
Not Blocked			
Block Drawdown By Grantee:	Total Budget:	\$ 10,456.50	
Not Blocked	Most Impacted and		
National Objective:	Distressed Budget:	\$ 0.00	
LMMI: Low, Moderate and Middle Income National Objective for	Other Funds:	\$ 0.00	
NSP Only	Total Funds:	\$ 10,456.50	

Benefit Report Type:

Area Benefit (Census)

Proposed Beneficiaries	Total	Low	Mod	Low/Mod%
# of Persons	2375	1303	619	80.93
Proposed Accomplishments	То	otal		
# of Singlefamily Units	1			
# of Housing Units	1			
# of Properties	1			
L				
LMI%:				80.93

Proposed budgets for organizations carrying out Activity:

Responsible Organization	Organization Type	Proposed Budget
City of Columbus1	Unknown	\$ 11,500.00

Location Description:

985 CARPENTER ST, PARCEL 010-013529

Activity Description:





Environmental Assessment:	COMPLETED	
Environmental Reviews:	None	
Activity Attributes:	None	





440502-010014027-853-855 SEYMOUR ACQ-853-855 SEYMOUR

Activity Type:	Activity Status:		
Land Banking - Acquisition (NSP Only)	Completed		
Project Number:	Project Title:		
ADF-C	(C)Land Banking; Acquis	ition &	
Projected Start Date:	Projected End Date:		
10/05/2009	12/05/2009		
Project Draw Block by HUD:	Project Draw Block Date by HUD:		
Not Blocked			
Activity Draw Block by HUD:	Activity Draw Block D	ate by HUD:	
Not Blocked			
Block Drawdown By Grantee:	Total Budget:	\$ 17,414.49	
Not Blocked	Most Impacted and		
National Objective:	Distressed Budget:	\$ 0.00	
LMMI: Low, Moderate and Middle Income National Objective for	Other Funds:	\$ 0.00	
NSP Only	Total Funds:	\$ 17,414.49	

Benefit Report Type:

Area Benefit (Census)

Proposed Beneficiaries	Total	Low	Mod	Low/Mod%
# of Persons	2513	1366	419	71.03
Proposed Accomplishments	То	tal		
# of Singlefamily Units	2			
# of Housing Units	2			
# of Properties	1			
LMI%:				71.03

Proposed budgets for organizations carrying out Activity:

Responsible Organization	Organization Type	Proposed Budget
City of Columbus1	Unknown	\$ 19,211.00

Location Description:

853-855 SEYMOUR, PARCEL 010-014027

Activity Description:



Environmental Assessment:	COMPLETED	
Environmental Reviews:	None	
Activity Attributes:	None	
Activity Supporting Document	s:	No

Community Development Systems Disaster Recovery Grant Reporting System (DRGR)



440502-010014296-1035 LINWOOD AVE ACQ-1035 LINWOOD AVE

Activity Type:	Activity Status:		
Land Banking - Acquisition (NSP Only)	Completed		
Project Number:	Project Title:		
ADF-C	(C)Land Banking; Acquisition &		
Projected Start Date:	Projected End Date:		
11/02/2009	01/02/2010		
Project Draw Block by HUD:	Project Draw Block Date by HUD:		
Not Blocked			
Activity Draw Block by HUD:	Activity Draw Block D	ate by HUD:	
Not Blocked			
Block Drawdown By Grantee:	Total Budget:	\$ 23,872.04	
Not Blocked	Most Impacted and		
National Objective:	Distressed Budget:	\$ 0.00	
LMMI: Low, Moderate and Middle Income National Objective for	Other Funds:	\$ 0.00	
NSP Only	Total Funds:	\$ 23,872.04	

Benefit Report Type:

Area Benefit (Census)

Proposed Beneficiaries	Total	Low	Mod	Low/Mod%
# of Persons	5377	2815	1122	73.22
Proposed Accomplishments	То	otal		
# of Singlefamily Units	1			
# of Housing Units	1			
# of Properties	1			
LMI%:				73.22
				13.22

Proposed budgets for organizations carrying out Activity:

Responsible Organization	Organization Type	Proposed Budget
City of Columbus1	Unknown	\$ 25,250.00

Location Description:

1035 LINWOOD AVENUE, PARCEL 010-014296

Activity Description:





Environmental Assessment:	COMPLETED	
Environmental Reviews:	None	
Activity Attributes:	None	





440502-010014797-847-849 W RICH ST ACQ-25% SETASIDE-847-849 W RICH ST

Activity Type:	Activity Status:		
and Banking - Acquisition (NSP Only)	Completed		
Project Number:	Project Title:		
ADF-C	(C)Land Banking; Acquisition &		
Projected Start Date:	Projected End Date:		
10/05/2009	12/05/2009		
Project Draw Block by HUD:	Project Draw Block Date by HUD:		
Not Blocked			
Activity Draw Block by HUD:	Activity Draw Block Date by HUD:		
Not Blocked			
Block Drawdown By Grantee:	Total Budget:	\$ 18,657.05	
Not Blocked	Most Impacted and		
National Objective:	Distressed Budget:	\$ 0.00	
_H25: Funds targeted for housing for households whose incomes	Other Funds:	\$ 0.00	
are at or under 50% Area Median Income.	Total Funds:	\$ 18,657.05	

Benefit Report Type:

Area Benefit (Census)

Proposed Beneficiaries	Total	Low	Mod	Low/Mod%
# of Persons	6343	3717	1353	79.93
Proposed Accomplishments	Тс	otal		
# of Singlefamily Units	2			
# of Housing Units	2			
# of Properties	1			
LMI%:				79.93

Proposed budgets for organizations carrying out Activity:

Responsible Organization	Organization Type	Proposed Budget
City of Columbus1	Unknown	\$ 19,805.00

Location Description:

847-849 W. RICH STREET, PARCEL 010-014797

Activity Description:

24CRF570.201(a) Acquisition -PROPERTY ACQUISITION FOR 25% SETASIDE DEVELOPMENT PROJECT NAME: BOULEVARD HOMES







Environmental Assessment:COMPLETEDEnvironmental Reviews:NoneActivity Attributes:NoneActivity Supporting Documents:

Community Development Systems Disaster Recovery Grant Reporting System (DRGR)



440502-010015634-28 N OAKLEY AVE ACQ-28 N OAKLEY AVE

Activity Type:	Activity Status:			
Land Banking - Acquisition (NSP Only)	Completed	Completed		
Project Number:	Project Title:	Project Title:		
ADF-C	(C)Land Banking; Acquis	ition &		
Projected Start Date:	Projected End Date:			
12/03/2009	02/03/2010			
Project Draw Block by HUD:	Project Draw Block Date by HUD:			
Not Blocked				
Activity Draw Block by HUD:	Activity Draw Block D	ate by HUD:		
Not Blocked				
Block Drawdown By Grantee:	Total Budget:	\$ 13,990.64		
Not Blocked	Most Impacted and			
National Objective:	Distressed Budget:	\$ 0.00		
LMMI: Low, Moderate and Middle Income National Objective for	Other Funds:	\$ 0.00		
NSP Only	Total Funds:	\$ 13,990.64		

Benefit Report Type:

Area Benefit (Census)

Proposed Beneficiaries	Total	Low	Mod	Low/Mod%
# of Persons	5237	1956	1595	67.81
Proposed Accomplishments	То	tal		
# of Singlefamily Units	1			
# of Housing Units	1			
# of Properties	1			
LMI%:				67.81

Proposed budgets for organizations carrying out Activity:

Responsible Organization	Organization Type	Proposed Budget
City of Columbus1	Unknown	\$ 15,350.00

Location Description:

28 N. OAKLEY AVE., PARCEL 010-015634

Activity Description:



Environmental Assessment:	COMPLETED	
Environmental Reviews:	None	
Activity Attributes:	None	





440502-010015871-280 S. EUREKA AVE ACQ-25% SETASIDE-280 S. EUREKA AVE

Activity Type:	Activity Status:	
Land Banking - Acquisition (NSP Only)	Completed	
Project Number:	Project Title:	
ADF-C	(C)Land Banking; Acquisi	tion &
Projected Start Date:	Projected End Date:	
09/28/2009	11/28/2009	
Project Draw Block by HUD:	Project Draw Block Date by HUD:	
Not Blocked		
Activity Draw Block by HUD:	Activity Draw Block Date by HUD	
Not Blocked		
Block Drawdown By Grantee:	Total Budget:	\$ 14,135.1 ²
Not Blocked	Most Impacted and	
National Objective:	Distressed Budget:	\$ 0.00
LH25: Funds targeted for housing for households whose incomes	Other Funds:	\$ 0.00
are at or under 50% Area Median Income.	Total Funds:	\$ 14,135.11

Benefit Report Type:

Area Benefit (Census)

Proposed Beneficiaries	Total	Low	Mod	Low/Mod%
# of Persons	5512	2489	1147	65.97
Proposed Accomplishments		Total		
# of Singlefamily Units		1		
# of Housing Units		1		
# of Properties		1		
LMI%:				65.97
				05.97

Proposed budgets for organizations carrying out Activity:

Responsible Organization	Organization Type	Proposed Budget
City of Columbus1	Unknown	\$ 15,350.00

Location Description:

280 S. EUREKA AVENUE, PARCEL 010-015871

Activity Description:

24CRF570.201(a) Acquisition -PROPERTY ACQUISITION FOR 25% SETASIDE DEVELOPMENT PROJECT NAME: HABITAT



Environmental Assessment:COMPLETEDEnvironmental Reviews:NoneActivity Attributes:NoneActivity Supporting Documents:

Community Development Systems Disaster Recovery Grant Reporting System (DRGR)



440502-010017172-1221-1227 S 22ND ST ACQ-25% SETASIDE-1221-1227 S 22ND ST

Activity Type:	Activity Status:	
Land Banking - Acquisition (NSP Only)	Completed	
Project Number:	Project Title:	
ADF-C	(C)Land Banking; Acquisi	ition &
Projected Start Date:	Projected End Date:	
12/03/2009	02/03/2010	
Project Draw Block by HUD:	Project Draw Block Date by HUD:	
Not Blocked		
Activity Draw Block by HUD:	Activity Draw Block Date by HUD	
Not Blocked		
Block Drawdown By Grantee:	Total Budget:	\$ 18,988.80
Not Blocked	Most Impacted and	
National Objective:	Distressed Budget:	\$ 0.00
LH25: Funds targeted for housing for households whose incomes	Other Funds:	\$ 0.00
are at or under 50% Area Median Income.	Total Funds:	\$ 18,988.80

Benefit Report Type:

Area Benefit (Census)

Proposed Beneficiaries	Total	Low	Mod	Low/Mod%
# of Persons	2958	1270	744	68.09
Proposed Accomplishments	Тс	otal		
# of Singlefamily Units	4			
# of Housing Units	4			
# of Properties	1			
h				
LMI%:				68.09

Proposed budgets for organizations carrying out Activity:

Responsible Organization	Organization Type	Proposed Budget
City of Columbus1	Unknown	\$ 22,280.00

Location Description:

1221-1227 S. 22ND STREET, PARCEL 010-017172

Activity Description:

24CRF570.201(a) Acquisition -PROPERTY ACQUISITION FOR 25% SETASIDE DEVELOPMENT PROJECT NAME: AFFORDABLE HOUSING TRUST-CORNERSTONE COMMONS



Environmental Assessment:COMPLETEDEnvironmental Reviews:NoneActivity Attributes:NoneActivity Supporting Documents:

Community Development Systems Disaster Recovery Grant Reporting System (DRGR)



440502-010017369-44 MEEK AVE ACQ-44 MEEK AVE

Activity Type:	Activity Status:		
Land Banking - Acquisition (NSP Only)	Completed	Completed	
Project Number:	Project Title:		
ADF-C	(C)Land Banking; Acquis	ition &	
Projected Start Date:	Projected End Date:		
12/14/2009	02/14/2010		
Project Draw Block by HUD:	Project Draw Block Date by HUD:		
Not Blocked			
Activity Draw Block by HUD:	Activity Draw Block D	ate by HUD:	
Not Blocked			
Block Drawdown By Grantee:	Total Budget:	\$ 10,089.30	
Not Blocked	Most Impacted and		
National Objective:	Distressed Budget:	\$ 0.00	
LMMI: Low, Moderate and Middle Income National Objective for	Other Funds:	\$ 0.00	
NSP Only	Total Funds:	\$ 10,089.30	

Benefit Report Type:

Area Benefit (Census)

Proposed Beneficiaries	Total	Low	Mod	Low/Mod%
# of Persons	4250	1769	772	59.79
Proposed Accomplishments	То	tal		
# of Singlefamily Units	1			
# of Housing Units	1			
# of Properties	1			
LMI%:				59.79

Proposed budgets for organizations carrying out Activity:

Responsible Organization	Organization Type	Proposed Budget
City of Columbus1	Unknown	\$ 10,500.00

Location Description:

44 MEEK AVENUE, PARCEL #010-017369

Activity Description:





Environmental Assessment:	COMPLETED	
Environmental Reviews:	None	
Activity Attributes:	None	





440502-010017384-28-30 CYPRESS AVE ACQ-25% SETASIDE 28-30 CYPRESS AVE

Activity Type:	Activity Status:			
Land Banking - Acquisition (NSP Only)	Completed			
Project Number:	Project Title:			
ADF-C	(C)Land Banking; Acquis	(C)Land Banking; Acquisition &		
Projected Start Date:	Projected End Date:			
11/02/2009	01/02/2010			
Project Draw Block by HUD:	Project Draw Block Date by HUD:			
Not Blocked				
Activity Draw Block by HUD:	Activity Draw Block D	Activity Draw Block Date by HUD:		
Not Blocked				
Block Drawdown By Grantee:	Total Budget:	\$ 15,818.60		
Not Blocked	Most Impacted and			
National Objective:	Distressed Budget:	\$ 0.00		
LH25: Funds targeted for housing for households whose incomes	Other Funds:	\$ 0.00		
are at or under 50% Area Median Income.	Total Funds:	\$ 15,818.60		

Benefit Report Type:

Area Benefit (Census)

Proposed Beneficiaries	Total	Low	Mod	Low/Mod%
# of Persons	6343	3717	1353	79.93
Proposed Accomplishments	Тс	otal		
# of Singlefamily Units	2			
# of Housing Units	2			
# of Properties	1			
				70.00
LMI%:				79.93

Proposed budgets for organizations carrying out Activity:

Responsible Organization	Organization Type	Proposed Budget
City of Columbus1	Unknown	\$ 17,330.00

Location Description:

28-30 CYPRESS AVENUE, PARCEL 010-017384

Activity Description:

24CRF570.201(a) Acquisition -PROPERTY ACQUISITION FOR 25% SETASIDE DEVELOPMENT PROJECT NAME: SULLIVANT HOMES





Environmental Assessment:COMPLETEDEnvironmental Reviews:NoneActivity Attributes:NoneActivity Supporting Documents:

Community Development Systems Disaster Recovery Grant Reporting System (DRGR)



Grantee Activity Number:

440502-010017866-773-775 E SECOND AVE

Activity Title:

ACQ-773-775 E SECOND AVE

Activity Type:	Activity Status:			
Land Banking - Acquisition (NSP Only)	Completed			
Project Number:	Project Title:			
ADF-C	(C)Land Banking; Acquisi	(C)Land Banking; Acquisition &		
Projected Start Date:	Projected End Date:			
10/05/2009	12/05/2009			
Project Draw Block by HUD:	Project Draw Block Date by HUD:			
Not Blocked				
Activity Draw Block by HUD:	Activity Draw Block Date by HUD:			
Not Blocked				
Block Drawdown By Grantee:	Total Budget:	\$ 17,483.74		
lot Blocked	Most Impacted and	. ,		
National Objective:	Distressed Budget:	\$ 0.00		
	Other Funds:	\$ 0.00		
NSP Only	Total Funds:	\$ 17,483.74		

Benefit Report Type:

Area Benefit (Census)

Proposed Beneficiaries # of Persons	Total 1782	Low 1088	Mod 379	Low/Mod% 82.32
Proposed Accomplishments # of Singlefamily Units	Tc 2	otal		
# of Housing Units	2			
# of Properties	1			00.00
LMI%:				82.32

Proposed budgets for organizations carrying out Activity:

Responsible Organization	Organization Type	Proposed Budget
City of Columbus1	Unknown	\$ 18,320.00

Location Description:

773-775 E. SECOND AVENUE, PARCEL 010-017866

Activity Description:



Environmental Assessment:	COMPLETED	
Environmental Reviews:	None	
Activity Attributes:	None	





440502-010018173-740 MILLER AVE ACQ-740 MILLER AVE

Activity Type:	Activity Status:			
Land Banking - Acquisition (NSP Only)	Completed			
Project Number:	Project Title:	Project Title:		
ADF-C	(C)Land Banking; Acquisi	ition &		
Projected Start Date:	Projected End Date:	Projected End Date:		
05/27/2009	08/27/2009			
Project Draw Block by HUD:	Project Draw Block Date by HUD:			
Not Blocked				
Activity Draw Block by HUD:	Activity Draw Block Date by HUD:			
Not Blocked				
Block Drawdown By Grantee:	Total Budget:	\$ 10,073.81		
Not Blocked	Most Impacted and			
National Objective:	Distressed Budget:	\$ 0.00		
LMMI: Low, Moderate and Middle Income National Objective for	Other Funds:	\$ 0.00		
NSP Only	Total Funds:	\$ 10,073.81		

Benefit Report Type:

Area Benefit (Census)

Total	Low	Mod	Low/Mod%
2513	1366	419	71.03
Тс	otal		
1			
1			
1			
			71.03
	2513		2513 1366 419

Proposed budgets for organizations carrying out Activity:

Responsible Organization	Organization Type	Proposed Budget
City of Columbus1	Unknown	\$ 10,073.81

Location Description:

740 MILLER AVENUE, PARCEL 010-018173

Activity Description:



Environmental Assessment:	COMPLETED	
Environmental Reviews:	None	
Activity Attributes:	None	





440502-010018651-142 STEVENS AVE ACQ-142 STEVENS AVE

Activity Type:	Activity Status:		
Land Banking - Acquisition (NSP Only)	Completed		
Project Number:	Project Title:		
ADF-C	(C)Land Banking; Acquis	ition &	
Projected Start Date:	Projected End Date:		
06/18/2009	08/27/2009		
Project Draw Block by HUD:	Project Draw Block D	ate by HUD:	
Not Blocked			
Activity Draw Block by HUD:	Activity Draw Block D	ate by HUD:	
Not Blocked			
Block Drawdown By Grantee:	Total Budget:	\$ 11,602.92	
Not Blocked	Most Impacted and		
National Objective:	Distressed Budget:	\$ 0.00	
LMMI: Low, Moderate and Middle Income National Objective for	Other Funds:	\$ 0.00	
NSP Only	Total Funds:	\$ 11,602.92	

Benefit Report Type:

Area Benefit (Census)

Proposed Beneficiaries	Total	Low	Mod	Low/Mod%
# of Persons	4250	1769	772	59.79
Proposed Accomplishments	То	tal		
# of Singlefamily Units	1			
# of Housing Units	1			
# of Properties	1			
LMI%:				59.79

Proposed budgets for organizations carrying out Activity:

Responsible Organization	Organization Type	Proposed Budget
City of Columbus1	Unknown	\$ 11,602.92

Location Description:

142 STEVENS AVENUE, PARCEL 010-018651

Activity Description:





Environmental Assessment:	COMPLETED	
Environmental Reviews:	None	
Activity Attributes:	None	





440502-010019403-961 OAKWOOD AVE ACQ-25% SETASIDE-961 OAKWOOD AVE

Activity Type:	Activity Status:		
Land Banking - Acquisition (NSP Only)	Completed		
Project Number:	Project Title:		
ADF-C	(C)Land Banking; Acquis	ition &	
Projected Start Date:	Projected End Date:		
09/28/2009	03/04/2010		
Project Draw Block by HUD:	Project Draw Block Date by HUD:		
Not Blocked			
Activity Draw Block by HUD:	Activity Draw Block D	Date by HUD:	
Not Blocked			
Block Drawdown By Grantee:	Total Budget:	\$ 10,416.45	
Not Blocked	Most Impacted and		
National Objective:	Distressed Budget:	\$ 0.00	
LH25: Funds targeted for housing for households whose incomes	Other Funds:	\$ 0.00	
are at or under 50% Area Median Income.	Total Funds:	\$ 10,416.45	

Benefit Report Type:

Area Benefit (Census)

Proposed Beneficiaries	Total	Low	Mod	Low/Mod%
# of Persons	5377	2815	1122	73.22
Proposed Accomplishments	То	tal		
# of Singlefamily Units	1			
# of Housing Units	1			
# of Properties	1			
LMI%:				73.22

Proposed budgets for organizations carrying out Activity:

Responsible Organization	Organization Type	Proposed Budget
City of Columbus1	Unknown	\$ 10,416.45

Location Description:

961 OAKWOOD AVENUE, PARCEL 010-019403

Activity Description:

24CRF570.201(a) Acquisition -PROPERTY ACQUISITION FOR 25% SETASIDE DEVELOPMENT PROJECT NAME: WHITTIER LANDING



Environmental Assessment:COMPLETEDEnvironmental Reviews:NoneActivity Attributes:NoneActivity Supporting Documents:



440502-010020332-323 S EUREKA AVE ACQ-25% SETASIDE-323 S EUREKA AVE

Activity Type:	Activity Status:	
Land Banking - Acquisition (NSP Only)	Completed	
Project Number:	Project Title:	
ADF-C	(C)Land Banking; Acquisi	ition &
Projected Start Date:	Projected End Date:	
06/18/2009	08/27/2009	
Project Draw Block by HUD:	Project Draw Block D	ate by HUD:
Not Blocked		
Activity Draw Block by HUD:	Activity Draw Block D	ate by HUD:
Not Blocked		
Block Drawdown By Grantee:	Total Budget:	\$ 10,172.89
Not Blocked	Most Impacted and	
National Objective:	Distressed Budget:	\$ 0.00
LH25: Funds targeted for housing for households whose incomes	Other Funds:	\$ 0.00
are at or under 50% Area Median Income.	Total Funds:	\$ 10,172.89

Benefit Report Type:

Area Benefit (Census)

Proposed Beneficiaries	Total	Low	Mod	Low/Mod%
# of Persons	5512	2489	1147	65.97
Proposed Accomplishments	То	tal		
# of Singlefamily Units	1			
# of Housing Units	1			
# of Properties	1			
				05.07
LMI%:				65.97

Proposed budgets for organizations carrying out Activity:

Responsible Organization	Organization Type	Proposed Budget
City of Columbus1	Unknown	\$ 10,172.89

Location Description:

323 S. EUREKA AVENUE, PARCEL 010-020332

Activity Description:

24CRF570.201(a) Acquisition -PROPERTY ACQUISITION FOR 25% SETASIDE DEVELOPMENT PROJECT NAME: HILLTOP HOMES





Environmental Assessment:COMPLETEDEnvironmental Reviews:NoneActivity Attributes:NoneActivity Supporting Documents:

Community Development Systems Disaster Recovery Grant Reporting System (DRGR)



440502-010021069-370 S OAKLEY AVE ACQ-370 S OAKLEY AVE

Activity Type:	Activity Status:			
Land Banking - Acquisition (NSP Only)	Completed			
Project Number:	Project Title:	Project Title:		
ADF-C	(C)Land Banking; Acquis	ition &		
Projected Start Date:	Projected End Date:			
12/03/2009	02/03/2010			
Project Draw Block by HUD:	Project Draw Block D	ate by HUD:		
Not Blocked				
Activity Draw Block by HUD:	Activity Draw Block D	ate by HUD:		
Not Blocked				
Block Drawdown By Grantee:	Total Budget:	\$ 10,727.38		
Not Blocked	Most Impacted and			
National Objective:	Distressed Budget:	\$ 0.00		
LMMI: Low, Moderate and Middle Income National Objective for	Other Funds:	\$ 0.00		
NSP Only	Total Funds:	\$ 10,727.38		

Benefit Report Type:

Area Benefit (Census)

Proposed Beneficiaries	Total	Low	Mod	Low/Mod%
# of Persons	5512	2489	1147	65.97
Proposed Accomplishments	Тс	otal		
# of Singlefamily Units	1			
# of Housing Units	1			
# of Properties	1			
LMI%:				65.97

Proposed budgets for organizations carrying out Activity:

Responsible Organization	Organization Type	Proposed Budget
City of Columbus1	Unknown	\$ 12,000.00

Location Description:

370 S. OAKLEY AVENUE, PARCEL 010-021069

Activity Description:





Environmental Assessment:	COMPLETED	
Environmental Reviews:	None	
Activity Attributes:	None	





440502-010021504-154 S WARREN AVE ACQ-154 S WARREN AVE

Activity Type:	Activity Status:	
Land Banking - Acquisition (NSP Only)	Completed	
Project Number:	Project Title:	
ADF-C	(C)Land Banking; Acquis	ition &
Projected Start Date:	Projected End Date:	
09/28/2009	11/28/2009	
Project Draw Block by HUD:	Project Draw Block D	ate by HUD:
Not Blocked		
Activity Draw Block by HUD:	Activity Draw Block D	ate by HUD:
Not Blocked		
Block Drawdown By Grantee:	Total Budget:	\$ 14,040.24
Not Blocked	Most Impacted and	
National Objective:	Distressed Budget:	\$ 0.00
LMMI: Low, Moderate and Middle Income National Objective for	Other Funds:	\$ 0.00
NSP Only	Total Funds:	\$ 14,040.24

Benefit Report Type:

Area Benefit (Census)

Proposed Beneficiaries	Total	Low	Mod	Low/Mod%
# of Persons	2960	1178	824	67.64
Proposed Accomplishments	То	tal		
# of Singlefamily Units	1			
# of Housing Units	1			
# of Properties	1			
LMI%:				67.64

Proposed budgets for organizations carrying out Activity:

Responsible Organization	Organization Type	Proposed Budget
City of Columbus1	Unknown	\$ 14,040.24

Location Description:

154 S. WARREN AVENUE, PARCEL 010-021504

Activity Description:





Environmental Assessment:	COMPLETED	
Environmental Reviews:	None	
Activity Attributes:	None	





440502-010021647-1122 HILDRETH AVE ACQ-1122 HILDRETH AVE

Activity Type:	Activity Status:		
Land Banking - Acquisition (NSP Only)	Completed		
Project Number:	Project Title:	Project Title:	
ADF-C	(C)Land Banking; Acquis	ition &	
Projected Start Date:	Projected End Date:		
10/05/2009	12/05/2009		
Project Draw Block by HUD:	Project Draw Block D	ate by HUD:	
Not Blocked		-	
Activity Draw Block by HUD:	Activity Draw Block D	Date by HUD:	
Not Blocked			
Block Drawdown By Grantee:	Total Budget:	\$ 12,016.13	
Not Blocked	Most Impacted and		
National Objective:	Distressed Budget:	\$ 0.00	
LMMI: Low, Moderate and Middle Income National Objective for	Other Funds:	\$ 0.00	
NSP Only	Total Funds:	\$ 12,016.13	

Benefit Report Type:

Area Benefit (Census)

Proposed Beneficiaries	Total	Low	Mod	Low/Mod%
# of Persons	2949	2197	576	94.03
Proposed Accomplishments	Тс	otal		
# of Singlefamily Units	1			
# of Housing Units	1			
# of Properties	1			
LMI%:				94.03

Proposed budgets for organizations carrying out Activity:

Responsible Organization	Organization Type	Proposed Budget
City of Columbus1	Unknown	\$ 13,000.00

Location Description:

1122 HILDRETH AVENUE, PARCEL 010-021647

Activity Description:



Environmental Assessment:	COMPLETED	
Environmental Reviews:	None	
Activity Attributes:	None	





440502-010021809-1036 REINHARD AVE ACQ-1036 REINHARD AVE

Activity Type:	Activity Status:	
Land Banking - Acquisition (NSP Only)	Completed	
Project Number:	Project Title:	
ADF-C	(C)Land Banking; Acquis	ition &
Projected Start Date:	Projected End Date:	
10/22/2009	12/22/2009	
Project Draw Block by HUD:	Project Draw Block D	ate by HUD:
Not Blocked		
Activity Draw Block by HUD:	Activity Draw Block D	ate by HUD:
Not Blocked		
Block Drawdown By Grantee:	Total Budget:	\$ 11,926.25
Not Blocked	Most Impacted and	
National Objective:	Distressed Budget:	\$ 0.00
LMMI: Low, Moderate and Middle Income National Objective for	Other Funds:	\$ 0.00
NSP Only	Total Funds:	\$ 11,926.25

Benefit Report Type:

Area Benefit (Census)

Proposed Beneficiaries	Total	Low	Mod	Low/Mod%
# of Persons	3148	1211	779	63.21
Proposed Accomplishments	Т	otal		
# of Singlefamily Units	1			
# of Housing Units	1			
# of Properties	1			
LMI%:				63.21

Proposed budgets for organizations carrying out Activity:

Responsible Organization	Organization Type	Proposed Budget
City of Columbus1	Unknown	\$ 13,000.00

Location Description:

1036 REINHARD AVENUE, PARCEL 010-021809

Activity Description:





Environmental Assessment:	COMPLETED	
Environmental Reviews:	None	
Activity Attributes:	None	
Activity Supporting Document	s:	No

Community Development Systems Disaster Recovery Grant Reporting System (DRGR)



440502-010021918-795 S. CHAMPION AVE ACQ-25% SETASIDE-795 S. CHAMPION AVE

Activity Type:	Activity Status:			
Land Banking - Acquisition (NSP Only)	Completed	Completed		
Project Number:	Project Title:			
ADF-C	(C)Land Banking; Acquisi	ition &		
Projected Start Date:	Projected End Date:	Projected End Date:		
08/31/2009	10/30/2009			
Project Draw Block by HUD:	Project Draw Block Date by HUD:			
Not Blocked				
Activity Draw Block by HUD:	Activity Draw Block Date by HUD			
Not Blocked				
Block Drawdown By Grantee:	Total Budget:	\$ 14,980.76		
Not Blocked	Most Impacted and			
National Objective:	Distressed Budget:	\$ 0.00		
LH25: Funds targeted for housing for households whose incomes	Other Funds:	\$ 0.00		
are at or under 50% Area Median Income.	Total Funds:	\$ 14,980.76		

Benefit Report Type:

Area Benefit (Census)

Proposed Beneficiaries	Total	Low	Mod	Low/Mod%
# of Persons	5377	2815	1122	73.22
Proposed Accomplishments	Тс	otal		
# of Singlefamily Units	1			
# of Housing Units	1			
# of Properties	1			
LMI%:				73.22

Proposed budgets for organizations carrying out Activity:

Responsible Organization	Organization Type	Proposed Budget
City of Columbus1	Unknown	\$ 15,845.00

Location Description:

795 S. CHAMPION AVENUE, PARCEL 010-021918

Activity Description:

24CRF570.201(a) Acquisition -PROPERTY ACQUISITION FOR 25% SETASIDE DEVELOPMENT PROJECT NAME: WHITTIER LANDING



Environmental Assessment:COMPLETEDEnvironmental Reviews:NoneActivity Attributes:NoneActivity Supporting Documents:



440502-010022491-939 WILSON AVE ACQ-25% SETASIDE-939 WILSON AVE

Activity Type:	Activity Status:			
Land Banking - Acquisition (NSP Only)	Completed	Completed		
Project Number:	Project Title:			
ADF-C	(C)Land Banking; Acquisi	tion &		
Projected Start Date:	Projected End Date:			
11/02/2009	01/02/2010			
Project Draw Block by HUD:	Project Draw Block Date by HUD:			
Not Blocked				
Activity Draw Block by HUD:	Activity Draw Block Date by HUD			
Not Blocked				
Block Drawdown By Grantee:	Total Budget:	\$ 9,004.05		
Not Blocked	Most Impacted and			
National Objective:	Distressed Budget:	\$ 0.00		
LH25: Funds targeted for housing for households whose incomes	Other Funds:	\$ 0.00		
are at or under 50% Area Median Income.	Total Funds:	\$ 9,004.05		

Benefit Report Type:

Area Benefit (Census)

Proposed Beneficiaries	Total	Low	Mod	Low/Mod%
# of Persons	5377	2815	1122	73.22
Proposed Accomplishments	Тс	otal		
# of Singlefamily Units	1			
# of Housing Units	1			
# of Properties	1			
				70.00
LMI%:				73.22

Proposed budgets for organizations carrying out Activity:

Responsible Organization	Organization Type	Proposed Budget
City of Columbus1	Unknown	\$ 10,400.00

Location Description:

939 WILSON AVENUE, PARCEL 010-022491

Activity Description:

24CRF570.201(a) Acquisition -PROPERTY ACQUISITION FOR 25% SETASIDE DEVELOPMENT PROJECT NAME: WHITTIER LANDING



Environmental Assessment:COMPLETEDEnvironmental Reviews:NoneActivity Attributes:NoneActivity Supporting Documents:



440502-010022642-206 N 22ND ST ACQ-206 N 22ND ST

Activity Type:	Activity Status:			
Land Banking - Acquisition (NSP Only)	Completed	Completed		
Project Number:	Project Title:			
ADF-C	(C)Land Banking; Acquis	ition &		
Projected Start Date:	Projected End Date:	Projected End Date:		
10/29/2009	12/29/2009			
Project Draw Block by HUD:	Project Draw Block Date by HUD:			
Not Blocked				
Activity Draw Block by HUD:	Activity Draw Block Date by HUD:			
Not Blocked				
Block Drawdown By Grantee:	Total Budget:	\$ 11,406.45		
Not Blocked	Most Impacted and			
National Objective:	Distressed Budget:	\$ 0.00		
LMMI: Low, Moderate and Middle Income National Objective for	Other Funds:	\$ 0.00		
NSP Only	Total Funds:	\$ 11,406.45		

Benefit Report Type:

Area Benefit (Census)

Proposed Beneficiaries	Total	Low	Mod	Low/Mod%
# of Persons	1779	1104	300	78.92
Proposed Accomplishments	То	tal		
# of Singlefamily Units	1			
# of Housing Units	1			
# of Properties	1			
LMI%:				78.92

Proposed budgets for organizations carrying out Activity:

Responsible Organization	Organization Type	Proposed Budget
City of Columbus1	Unknown	\$ 12,380.00

Location Description:

206N. 22ND STREET, PARCEL 010-022642

Activity Description:



Environmental Assessment:	COMPLETED	
Environmental Reviews:	None	
Activity Attributes:	None	
Activity Supporting Documents:		No

Community Development Systems Disaster Recovery Grant Reporting System (DRGR)



Grantee Activity Number:

440502-010024543-1253-1255 N FIFTH AVE

Activity Title:

ACQ-1253-1255 N FIFTH AVE

Activity Type:	Activity Status:	
Land Banking - Acquisition (NSP Only)	Completed	
Project Number:	Project Title:	
ADF-C	(C)Land Banking; Acquis	ition &
Projected Start Date:	Projected End Date:	
10/05/2009	12/05/2009	
Project Draw Block by HUD:	Project Draw Block Date by HUD:	
Not Blocked		
Activity Draw Block by HUD:	Activity Draw Block D	ate by HUD:
Not Blocked		
Block Drawdown By Grantee:	Total Budget:	\$ 21,611.12
Not Blocked	Most Impacted and	
National Objective:	Distressed Budget:	\$ 0.00
LMMI: Low, Moderate and Middle Income National Objective for	Other Funds:	\$ 0.00
NSP Only	Total Funds:	\$ 21,611.12

Benefit Report Type:

Area Be	nefit (C	ensus)
---------	----------	--------

Proposed Beneficiaries # of Persons	Total 2214	Low 1709	Mod 159	Low/Mod% 84.37
Proposed Accomplishments # of Singlefamily Units	To 2	tal		
# of Housing Units # of Properties	2 1			
LMI%:				84.37

Proposed budgets for organizations carrying out Activity:

Responsible Organization	Organization Type	Proposed Budget
City of Columbus1	Unknown	\$ 22,775.00

Location Description:

1253-1255 N. FIFTH AVENUE, PARCEL 010-024543

Activity Description:



Environmental Assessment:	COMPLETED	
Environmental Reviews:	None	
Activity Attributes:	None	





440502-010024574-1292-1294 N. 5TH ST ACQ-1292-1294 N. 5TH ST

Activity Type:	Activity Status:		
Land Banking - Acquisition (NSP Only)	Completed		
Project Number:	Project Title:		
ADF-C	(C)Land Banking; Acquis	ition &	
Projected Start Date:	Projected End Date:		
06/08/2009	08/27/2009		
Project Draw Block by HUD:	Project Draw Block Date by HUD:		
Not Blocked			
Activity Draw Block by HUD:	Activity Draw Block D	ate by HUD:	
Not Blocked			
Block Drawdown By Grantee:	Total Budget:	\$ 12,589.80	
Not Blocked	Most Impacted and		
National Objective:	Distressed Budget:	\$ 0.00	
LMMI: Low, Moderate and Middle Income National Objective for	Other Funds:	\$ 0.00	
NSP Only	Total Funds:	\$ 12,589.80	

Benefit Report Type:

Area Benefit (Census)

Proposed Beneficiaries	Total	Low	Mod	Low/Mod%
# of Persons	2214	1709	159	84.37
Proposed Accomplishments	Тс	otal		
# of Singlefamily Units	2			
# of Housing Units	2			
# of Properties	1			
LMI%:				84.37

Proposed budgets for organizations carrying out Activity:

Responsible Organization	Organization Type	Proposed Budget
City of Columbus1	Unknown	\$ 12,589.80

Location Description:

1292-1294 N. 5TH STREET, PARCEL 010-024574

Activity Description:



Environmental Assessment:	COMPLETED	
Environmental Reviews:	None	
Activity Attributes:	None	
Activity Supporting Document	s:	No



Grantee Activity Number:

440502-010025516-263-265 S MONROE AVE

Activity Title:

ACQ-263-265 S MONROE AVE

Activity Type:	Activity Status:		
Land Banking - Acquisition (NSP Only)	Completed		
Project Number:	Project Title:		
ADF-C	(C)Land Banking; Acquisi	ition &	
Projected Start Date:	Projected End Date:		
10/05/2009	12/05/2009		
Project Draw Block by HUD:	Project Draw Block Date by HUD:		
Not Blocked			
Activity Draw Block by HUD:	Activity Draw Block D	ate by HUD	
Not Blocked			
Block Drawdown By Grantee:	Total Budget:	\$ 11,775.03	
Not Blocked	Most Impacted and		
National Objective:	Distressed Budget:	\$ 0.00	
LMMI: Low, Moderate and Middle Income National Objective for	Other Funds:	\$ 0.00	
NSP Only	Total Funds:	\$ 11,775.03	

Benefit Report Type:

Area Benefit (Census)

Proposed Beneficiaries # of Persons	Total 3401	Low 2151	Mod 553	Low/Mod% 79.51
Proposed Accomplishments # of Singlefamily Units	T c 2	otal		
# of Housing Units # of Properties	2			
LMI%:				79.51

Proposed budgets for organizations carrying out Activity:

Responsible Organization	Organization Type	Proposed Budget
City of Columbus1	Unknown	\$ 13,271.00

Location Description:

263-265 S. MONROE AVENUE, PARCEL 010-025516

Activity Description:



Environmental Assessment:	COMPLETED	
Environmental Reviews:	None	
Activity Attributes:	None	

Activity Supporting Documents:





440502-010026114-1435 OAK ACQ-1435 OAK

Activity Type:	Activity Status:		
Land Banking - Acquisition (NSP Only)	Completed		
Project Number:	Project Title:		
ADF-C	(C)Land Banking; Acquis	ition &	
Projected Start Date:	Projected End Date:		
05/21/2009	08/27/2009		
Project Draw Block by HUD:	Project Draw Block Date by HUD:		
Not Blocked			
Activity Draw Block by HUD:	Activity Draw Block D	ate by HUD	
Not Blocked			
Block Drawdown By Grantee:	Total Budget:	\$ 2,377.44	
Not Blocked	Most Impacted and		
National Objective:	Distressed Budget:	\$ 0.00	
LMMI: Low, Moderate and Middle Income National Objective for	Other Funds:	\$ 0.00	
NSP Only	Total Funds:	\$ 2,377.44	

Benefit Report Type:

Area Benefit (Census)

Proposed Beneficiaries	Total	Low	Mod	Low/Mod%
# of Persons	4010	2126	645	69.10
Proposed Accomplishments	То	tal		
# of Singlefamily Units	1			
# of Housing Units	1			
# of Properties	1			
LMI%:				69.1

Proposed budgets for organizations carrying out Activity:

Responsible Organization	Organization Type	Proposed Budget
City of Columbus1	Unknown	\$ 2,377.44

Location Description:

1435 OAK, PARCEL 010-026114

Activity Description:





Environmental Assessment:	COMPLETED	
Environmental Reviews:	None	
Activity Attributes:	None	
Activity Supporting Document	s:	No



440502-010026162-83 S. EUREKA AVE ACQ-25% SETASIDE-83 S. EUREKA AVE.

Activity Type:	Activity Status:	
and Banking - Acquisition (NSP Only)	Completed	
Project Number:	Project Title:	
ADF-C	(C)Land Banking; Acquisi	ition &
Projected Start Date:	Projected End Date:	
07/01/2009	08/27/2009	
Project Draw Block by HUD:	Project Draw Block D	ate by HUD:
Not Blocked		
Activity Draw Block by HUD:	Activity Draw Block D	ate by HUD
lot Blocked		
Block Drawdown By Grantee:	Total Budget:	\$ 9,701.29
lot Blocked	Most Impacted and	
National Objective:	Distressed Budget:	\$ 0.00
_H25: Funds targeted for housing for households whose incomes	Other Funds:	\$ 0.00
are at or under 50% Area Median Income.	Total Funds:	\$ 9,701.29

Benefit Report Type:

Area Benefit (Census)

Proposed Beneficiaries	Total	Low	Mod	Low/Mod%
# of Persons	5512	2489	1147	65.97
Proposed Accomplishments	Тс	otal		
# of Singlefamily Units	1			
# of Housing Units	1			
# of Properties	1			
LMI%:				65.97

Proposed budgets for organizations carrying out Activity:

Responsible Organization	Organization Type	Proposed Budget
City of Columbus1	Unknown	\$ 9,701.29

Location Description:

83 S. EUREKA AVENUE, PARCEL #010-026162

Activity Description:

24CRF570.201(a) Acquisition -PROPERTY ACQUISITION FOR 25% SETASIDE

DEVELOPMENT PROJECT NAME: HILLTOP HOMES



Environmental Assessment:	COMPLETED	
Environmental Reviews:	None	
Activity Attributes:	None	
Activity Supporting Documents	s:	None



440502-010026980-939 STUDER AVE ACQ-25% SETASIDE-939 STUDER AVE

Activity Type:	Activity Status:		
Land Banking - Acquisition (NSP Only)	Completed	Completed	
Project Number:	Project Title:		
ADF-C	(C)Land Banking; Acquisi	ition &	
Projected Start Date:	Projected End Date:		
12/03/2009	02/03/2010		
Project Draw Block by HUD:	Project Draw Block D	ate by HUD:	
Not Blocked			
Activity Draw Block by HUD:	Activity Draw Block D	ate by HUD:	
Not Blocked			
Block Drawdown By Grantee:	Total Budget:	\$ 14,748.78	
Not Blocked	Most Impacted and		
National Objective:	Distressed Budget:	\$ 0.00	
LH25: Funds targeted for housing for households whose incomes	Other Funds:	\$ 0.00	
are at or under 50% Area Median Income.	Total Funds:	\$ 14,748.78	

Benefit Report Type:

Area Benefit (Census)

Proposed Beneficiaries	Total	Low	Mod	Low/Mod%
# of Persons	5377	2815	1122	73.22
Proposed Accomplishments	То	tal		
# of Singlefamily Units	1			
# of Housing Units	1			
# of Properties	1			
LMI%:				73.22

Proposed budgets for organizations carrying out Activity:

Responsible Organization	Organization Type	Proposed Budget
City of Columbus1	Unknown	\$ 16,340.00

Location Description:

939 STUDER AVENUE, PARCEL 010-026980

Activity Description:

24CRF570.201(a) Acquisition -PROPERTY ACQUISITION FOR 25% SETASIDE DEVELOPMENT PROJECT NAME: WHITTIER LANDING



Environmental Assessment:COMPLETEDEnvironmental Reviews:NoneActivity Attributes:NoneActivity Supporting Documents:

Community Development Systems Disaster Recovery Grant Reporting System (DRGR)



440502-010027120-2036 FLORAL AVE ACQ-010027120

Activity Type:	Activity Status:	
and Banking - Acquisition (NSP Only)	Completed	
Project Number:	Project Title:	
ADF-C	(C)Land Banking; Acquisi	ition &
Projected Start Date:	Projected End Date:	
1/02/2009	01/02/2010	
Project Draw Block by HUD:	Project Draw Block D	ate by HUD:
lot Blocked		
Activity Draw Block by HUD:	Activity Draw Block D	ate by HUD:
Not Blocked		
Block Drawdown By Grantee:	Total Budget:	\$ 14,032.74
Not Blocked	Most Impacted and	
National Objective:	Distressed Budget:	\$ 0.00
MMI: Low, Moderate and Middle Income National Objective for	Other Funds:	\$ 0.00
NSP Only	Total Funds:	\$ 14,032.74

Benefit Report Type:

Area Benefit (Census)

Proposed Beneficiaries	Total	Low	Mod	Low/Mod%
# of Persons	6004	2348	1382	62.13
Proposed Accomplishments	Тс	otal		
# of Singlefamily Units	1			
# of Housing Units	1			
# of Properties	1			
LMI%:				62.13

Proposed budgets for organizations carrying out Activity:

Responsible Organization	Organization Type	Proposed Budget
City of Columbus1	Unknown	\$ 14,855.00

Location Description:

2036 FLORAL AVENUE, PARCEL 010-027120

Activity Description:





Environmental Assessment:	COMPLETED	
Environmental Reviews:	None	
Activity Attributes:	None	
Activity Supporting Document	s:	No



Grantee Activity Number:

440502-010027964-1425-1427 HILDRETH AVE

Activity Title:

ACQ-1425-1427 HILDRETH AVE

Activity Type:	Activity Status:	
Land Banking - Acquisition (NSP Only)	Completed	
Project Number:	Project Title:	
ADF-C	(C)Land Banking; Acquis	ition &
Projected Start Date:	Projected End Date:	
12/03/2009	02/03/2010	
Project Draw Block by HUD:	Project Draw Block Date by HUD:	
Not Blocked		
Activity Draw Block by HUD:	Activity Draw Block D	ate by HUD
Not Blocked		
Block Drawdown By Grantee:	Total Budget:	\$ 8,989.39
Not Blocked	Most Impacted and	
National Objective:	Distressed Budget:	\$ 0.00
LMMI: Low, Moderate and Middle Income National Objective for	Other Funds:	\$ 0.00
NSP Only	Total Funds:	\$ 8,989.39

Benefit Report Type:

Area Benefit (Census)

Proposed Beneficiaries # of Persons	Total 3381	Low 2081	Mod 585	Low/Mod% 78.85
Proposed Accomplishments # of Singlefamily Units	To 2	tal		
# of Housing Units	2			
# of Properties	1			78.85

Proposed budgets for organizations carrying out Activity:

Responsible Organization	Organization Type	Proposed Budget
City of Columbus1	Unknown	\$ 9,500.00

Location Description:

1425-1427 HILDRETH AVENUE, PARCEL 010-027964

Activity Description:



Environmental Assessment:	COMPLETED	
Environmental Reviews:	None	
Activity Attributes:	None	
Activity Supporting Document	s:	No



440502-010030287-41 DAKOTA AVE ACQ-25% SETASIDE-41 DAKOTA AVE

Activity Type:	Activity Status:			
and Banking - Acquisition (NSP Only)	Completed	Completed		
Project Number:	Project Title:	Project Title:		
ADF-C	(C)Land Banking; Acquisi	tion &		
Projected Start Date:	Projected End Date:			
11/02/2009	01/02/2010			
Project Draw Block by HUD:	Project Draw Block Date by HUD:			
Not Blocked				
Activity Draw Block by HUD:	Activity Draw Block D	Activity Draw Block Date by HUD:		
Not Blocked				
Block Drawdown By Grantee:	Total Budget:	\$ 13,397.81		
Not Blocked	Most Impacted and			
National Objective:	Distressed Budget:	\$ 0.00		
LH25: Funds targeted for housing for households whose incomes	Other Funds:	\$ 0.00		
are at or under 50% Area Median Income.	Total Funds:	\$ 13,397.81		

Benefit Report Type:

Area Benefit (Census)

Proposed Beneficiaries	Total	Low	Mod	Low/Mod%
# of Persons	6343	3717	1353	79.93
Proposed Accomplishments	Тс	otal		
# of Singlefamily Units	1			
# of Housing Units	1			
# of Properties	1			
LMI%:				79.93

Proposed budgets for organizations carrying out Activity:

Responsible Organization	Organization Type	Proposed Budget
City of Columbus1	Unknown	\$ 14,360.00

Location Description:

41 DAKOTA AVENUE, PARCEL 010-030287

Activity Description:

24CRF570.201(a) Acquisition -PROPERTY ACQUISITION FOR 25% SETASIDE DEVELOPMENT PROJECT NAME: BOULEVARD HOMES



Environmental Assessment:COMPLETEDEnvironmental Reviews:NoneActivity Attributes:NoneActivity Supporting Documents:

Community Development Systems Disaster Recovery Grant Reporting System (DRGR)



440502-010031025-143 WILSON AVE ACQ-143 WILSON AVE

Activity Type:	Activity Status:			
Land Banking - Acquisition (NSP Only)	Completed			
Project Number:	Project Title:			
ADF-C	(C)Land Banking; Acquis	ition &		
Projected Start Date:	Projected End Date:			
08/31/2009	10/30/2009			
Project Draw Block by HUD:	Project Draw Block Date by HUD:			
Not Blocked				
Activity Draw Block by HUD:	Activity Draw Block D	Activity Draw Block Date by HUD:		
Not Blocked				
Block Drawdown By Grantee:	Total Budget:	\$ 4,973.10		
Not Blocked	Most Impacted and			
National Objective:	Distressed Budget:	\$ 0.00		
LMMI: Low, Moderate and Middle Income National Objective for	Other Funds:	\$ 0.00		
NSP Only	Total Funds:	\$ 4,973.10		

Benefit Report Type:

Area Benefit (Census)

Proposed Beneficiaries	Total	Low	Mod	Low/Mod%
# of Persons	2122	877	490	64.42
Proposed Accomplishments	Тс	otal		
# of Singlefamily Units	1			
# of Housing Units	1			
# of Properties	1			
LMI%:				64.42

Proposed budgets for organizations carrying out Activity:

Responsible Organization	Organization Type	Proposed Budget
City of Columbus1	Unknown	\$ 5,500.00

Location Description:

143 WILSON AVENUE, PARCEL 010-031025

Activity Description:



Environmental Assessment:	COMPLETED	
Environmental Reviews:	None	
Activity Attributes:	None	
Activity Supporting Document	s:	No



440502-010031525-968-970 HEYL AVE ACQ-968-970 HEYL AVE

Activity Type:	Activity Status:			
Land Banking - Acquisition (NSP Only)	Completed	Completed		
Project Number:	Project Title:	Project Title:		
ADF-C	(C)Land Banking; Acquis	ition &		
Projected Start Date:	Projected End Date:	Projected End Date:		
08/31/2009	10/30/2009			
Project Draw Block by HUD:	Project Draw Block Date by HUD:			
Not Blocked				
Activity Draw Block by HUD:	Activity Draw Block D	Activity Draw Block Date by HUD		
Not Blocked				
Block Drawdown By Grantee:	Total Budget:	\$ 8,465.22		
Not Blocked	Most Impacted and			
National Objective:	Distressed Budget:	\$ 0.00		
LMMI: Low, Moderate and Middle Income National Objective for	Other Funds:	\$ 0.00		
NSP Only	Total Funds:	\$ 8,465.22		

Benefit Report Type:

Area Benefit (Census)

Proposed Beneficiaries	Total	Low	Mod	Low/Mod%
# of Persons	2375	1303	619	80.93
Proposed Accomplishments	То	otal		
# of Singlefamily Units	2			
# of Housing Units	2			
# of Properties	1			
LMI%:				80.93

Proposed budgets for organizations carrying out Activity:

Responsible Organization	Organization Type	Proposed Budget
City of Columbus1	Unknown	\$ 9,500.00

Location Description:

968-970 HEYL AVENUE, PARCEL 010-031525

Activity Description:



Environmental Assessment:	COMPLETED	
Environmental Reviews:	None	
Activity Attributes:	None	
Activity Supporting Document	s:	No



440502-010031986-363 ST. CLAIR AVE ACQ-363 ST.CLAIR AVE

Activity Type:	Activity Status:			
Land Banking - Acquisition (NSP Only)	Completed			
Project Number:	Project Title:			
ADF-C	(C)Land Banking; Acquis	tion &		
Projected Start Date:	Projected End Date:	Projected End Date:		
09/08/2009	11/08/2009			
Project Draw Block by HUD:	Project Draw Block Date by HUD:			
Not Blocked				
Activity Draw Block by HUD:	Activity Draw Block Date by HUD:			
Not Blocked				
Block Drawdown By Grantee:	Total Budget:	\$ 13,567.03		
Not Blocked	Most Impacted and			
National Objective:	Distressed Budget:	\$ 0.00		
LMMI: Low, Moderate and Middle Income National Objective for	Other Funds:	\$ 0.00		
NSP Only	Total Funds:	\$ 13,567.03		

Benefit Report Type:

Area Benefit (Census)

Proposed Beneficiaries	Total	Low	Mod	Low/Mod%
# of Persons	1444	872	192	73.68
Proposed Accomplishments	То	tal		
# of Singlefamily Units	1			
# of Housing Units	1			
# of Properties	1			
LMI%:				73.68
LIVII 70.				73.00

Proposed budgets for organizations carrying out Activity:

Responsible Organization	Organization Type	Proposed Budget
City of Columbus1	Unknown	\$ 15,000.00

Location Description:

363 ST. CLAIR AVENUE, PARCEL 010-031986

Activity Description:



Environmental Assessment:	COMPLETED	
Environmental Reviews:	None	
Activity Attributes:	None	
Activity Supporting Document	s:	No



440502-010033130-274 AVONDALE AVE ACQ-25% SETASIDE-274 AVONDALE AVE

Activity Type:	Activity Status:			
Land Banking - Acquisition (NSP Only)	Completed			
Project Number:	Project Title:			
ADF-C	(C)Land Banking; Acquis	ition &		
Projected Start Date:	Projected End Date:	Projected End Date:		
11/18/2009	01/18/2010			
Project Draw Block by HUD:	Project Draw Block Date by HUD:			
Not Blocked				
Activity Draw Block by HUD:	Activity Draw Block Date by HUD			
Not Blocked				
Block Drawdown By Grantee:	Total Budget:	\$ 14,424.1 ²		
Not Blocked	Most Impacted and			
National Objective:	Distressed Budget:	\$ 0.00		
LH25: Funds targeted for housing for households whose incomes	Other Funds:	\$ 0.00		
are at or under 50% Area Median Income.	Total Funds:	\$ 14,424.11		

Benefit Report Type:

Area Benefit (Census)

Proposed Beneficiaries	Total	Low	Mod	Low/Mod%
# of Persons	6343	3717	1353	79.93
Proposed Accomplishments	Тс	otal		
# of Singlefamily Units	1			
# of Housing Units	1			
# of Properties	1			
LMI%:				79.93

Proposed budgets for organizations carrying out Activity:

Responsible Organization	Organization Type	Proposed Budget
City of Columbus1	Unknown	\$ 15,350.00

Location Description:

274 AVONDALE AVENUE, PARCEL 010-033130

Activity Description:

24CRF570.201(a) Acquisition -PROPERTY ACQUISITION FOR 25% SETASIDE DEVELOPMENT PROJECT NAME: BOULEVARD HOMES



Environmental Assessment:COMPLETEDEnvironmental Reviews:NoneActivity Attributes:NoneActivity Supporting Documents:

Community Development Systems Disaster Recovery Grant Reporting System (DRGR)



440502-010033159-934 E 13TH AVE ACQ-934 E 13TH AVE

Activity Type:	Activity Status:		
Land Banking - Acquisition (NSP Only)	Completed		
Project Number:	Project Title:		
ADF-C	(C)Land Banking; Acquis	ition &	
Projected Start Date:	Projected End Date:		
05/27/2009	08/27/2009		
Project Draw Block by HUD:	Project Draw Block Date by HUD:		
Not Blocked			
Activity Draw Block by HUD:	Activity Draw Block D	ate by HUD:	
Not Blocked			
Block Drawdown By Grantee:	Total Budget:	\$ 13,488.00	
Not Blocked	Most Impacted and		
National Objective:	Distressed Budget:	\$ 0.00	
LMMI: Low, Moderate and Middle Income National Objective for	Other Funds:	\$ 0.00	
NSP Only	Total Funds:	\$ 13,488.00	

Benefit Report Type:

Area Benefit (Census)

Proposed Beneficiaries	Total	Low	Mod	Low/Mod%
# of Persons	1778	999	461	82.11
Proposed Accomplishments	То	tal		
# of Singlefamily Units	1			
# of Housing Units	1			
# of Properties	1			
LMI%:				82.11

Proposed budgets for organizations carrying out Activity:

Responsible Organization	Organization Type	Proposed Budget
City of Columbus1	Unknown	\$ 13,514.00

Location Description:

934 E. 13TH AVENUE, PARCEL 010-033159

Activity Description:



Environmental Assessment:	COMPLETED	
Environmental Reviews:	None	
Activity Attributes:	None	
Activity Supporting Document	s:	No



440502-010033749-1323 E 17TH AVE ACQ-1373 E 17TH AVE

Activity Type:	Activity Status:		
Land Banking - Acquisition (NSP Only)	Completed		
Project Number:	Project Title:		
ADF-C	(C)Land Banking; Acquis	ition &	
Projected Start Date:	Projected End Date:		
11/02/2009	01/02/2010		
Project Draw Block by HUD:	Project Draw Block D	ate by HUD:	
Not Blocked			
Activity Draw Block by HUD:	Activity Draw Block D	ate by HUD:	
Not Blocked			
Block Drawdown By Grantee:	Total Budget:	\$ 20,595.07	
Not Blocked	Most Impacted and		
National Objective:	Distressed Budget:	\$ 0.00	
LMMI: Low, Moderate and Middle Income National Objective for	Other Funds:	\$ 0.00	
NSP Only	Total Funds:	\$ 20,595.07	

Benefit Report Type:

Area Benefit (Census)

Proposed Beneficiaries	Total	Low	Mod	Low/Mod%
# of Persons	1778	999	461	82.11
Proposed Accomplishments	То	tal		
# of Singlefamily Units	1			
# of Housing Units	1			
# of Properties	1			
LMI%:				82.11

Proposed budgets for organizations carrying out Activity:

Responsible Organization	Organization Type	Proposed Budget
City of Columbus1	Unknown	\$ 22,000.00

Location Description:

1323 E. 17TH AVENUE, PARCEL 010-033749

Activity Description:



Environmental Assessment:	COMPLETED	
Environmental Reviews:	None	
Activity Attributes:	None	
Activity Supporting Document	s:	No



440502-010033822-1078 E. 16TH AVE ACQ-1078 E. 16TH AVE.

Activity Type:	Activity Status:		
Land Banking - Acquisition (NSP Only)	Completed		
Project Number:	Project Title:		
ADF-C	(C)Land Banking; Acquis	ition &	
Projected Start Date:	Projected End Date:		
09/23/2009	11/23/2009		
Project Draw Block by HUD:	Project Draw Block D	ate by HUD:	
Not Blocked			
Activity Draw Block by HUD:	Activity Draw Block D	ate by HUD:	
Not Blocked			
Block Drawdown By Grantee:	Total Budget:	\$ 14,382.02	
Not Blocked	Most Impacted and		
National Objective:	Distressed Budget:	\$ 0.00	
LMMI: Low, Moderate and Middle Income National Objective for	Other Funds:	\$ 0.00	
NSP Only	Total Funds:	\$ 14,382.02	

Benefit Report Type:

Area Benefit (Census)

Proposed Beneficiaries	Total	Low	Mod	Low/Mod%
# of Persons	1778	999	461	82.11
Proposed Accomplishments	То	tal		
# of Singlefamily Units	1			
# of Housing Units	1			
# of Properties	1			
LMI%:				82.11

Proposed budgets for organizations carrying out Activity:

Responsible Organization	Organization Type	Proposed Budget
City of Columbus1	Unknown	\$ 15,350.00

Location Description:

1078 E. 16TH AVENUE, PARCEL 010-033822

Activity Description:



Environmental Assessment:	COMPLETED	
Environmental Reviews:	None	
Activity Attributes:	None	
Activity Supporting Document	s:	No



Grantee Activity Number:

440502-010034579-90 N RICHARDSON AVE

Activity Title:

ACQ-90 N RICHARDSON AVE

Activity Type:	Activity Status:		
Land Banking - Acquisition (NSP Only)	Completed		
Project Number:	Project Title:		
ADF-C	(C)Land Banking; Acquisi	ition &	
Projected Start Date:	Projected End Date:		
10/14/2009	12/14/2009		
Project Draw Block by HUD:	Project Draw Block Date by HUD:		
Not Blocked			
Activity Draw Block by HUD:	Activity Draw Block D	ate by HUD:	
Not Blocked			
Block Drawdown By Grantee:	Total Budget:	\$ 14,473.94	
Not Blocked	Most Impacted and		
National Objective:	Distressed Budget:	\$ 0.00	
LMMI: Low, Moderate and Middle Income National Objective for	Other Funds:	\$ 0.00	
NSP Only	Total Funds:	\$ 14,473.94	

Benefit Report Type:

Area Benefit (Census)

Proposed Beneficiaries # of Persons	Total 5237	Low 1956	Mod 1595	Low/Mod% 67.81
Proposed Accomplishments # of Singlefamily Units	To 1	tal		
# of Housing Units # of Properties	1			
LMI%:				67.81

Proposed budgets for organizations carrying out Activity:

Responsible Organization	Organization Type	Proposed Budget
City of Columbus1	Unknown	\$ 14,473.94

Location Description:

90 N. RICHARDSON AVENUE

Activity Description:



Environmental Assessment:	COMPLETED	
Environmental Reviews:	None	
Activity Attributes:	None	

Activity Supporting Documents:



440502-010034641-24-26 N EUREKA AVE ACQ-24-26 N EUREKA AVE

Activity Type:	Activity Status:			
Land Banking - Acquisition (NSP Only)	Completed			
Project Number:	Project Title:	Project Title:		
ADF-C	(C)Land Banking; Acquisi	(C)Land Banking; Acquisition &		
Projected Start Date:	Projected End Date:			
11/02/2009	01/02/2010			
Project Draw Block by HUD:	Project Draw Block Date by HUD:			
Not Blocked				
Activity Draw Block by HUD:	Activity Draw Block Date by HUD:			
Not Blocked				
Block Drawdown By Grantee:	Total Budget:	\$ 17,370.06		
Not Blocked	Most Impacted and			
National Objective:	Distressed Budget:	\$ 0.00		
LMMI: Low, Moderate and Middle Income National Objective for	Other Funds:	\$ 0.00		
NSP Only	Total Funds:	\$ 17,370.06		

Benefit Report Type:

Area Benefit (Census)

Proposed Beneficiaries	Total	Low	Mod	Low/Mod%
# of Persons	5237	1956	1595	67.81
Proposed Accomplishments	Тс	otal		
# of Singlefamily Units	2			
# of Housing Units	2			
# of Properties	1			
LMI%:				67.81

Proposed budgets for organizations carrying out Activity:

Responsible Organization	Organization Type	Proposed Budget
City of Columbus1	Unknown	\$ 18,815.00

Location Description:

24-26 N. EUREKA AVENUE, PARCEL 010-034641

Activity Description:





Environmental Assessment:	COMPLETED	
Environmental Reviews:	None	
Activity Attributes:	None	

Activity Supporting Documents:





440502-010035414-287 S EUREKA AVE ACQ-25% SETASIDE-287 S EUREKA AVE

Activity Type:	Activity Status:			
Land Banking - Acquisition (NSP Only)	Completed			
Project Number:	Project Title:	Project Title:		
ADF-C	(C)Land Banking; Acquis	(C)Land Banking; Acquisition &		
Projected Start Date:	Projected End Date:			
10/13/2009	12/13/2009			
Project Draw Block by HUD:	Project Draw Block Date by HUD:			
Not Blocked				
Activity Draw Block by HUD:	Activity Draw Block Date by HUD:			
Not Blocked				
Block Drawdown By Grantee:	Total Budget:	\$ 21,184.09		
Not Blocked	Most Impacted and			
National Objective:	Distressed Budget:	\$ 0.00		
LH25: Funds targeted for housing for households whose incomes	Other Funds:	\$ 0.00		
are at or under 50% Area Median Income.	Total Funds:	\$ 21,184.09		

Benefit Report Type:

Area Benefit (Census)

Proposed Beneficiaries	Total	Low	Mod	Low/Mod%
# of Persons	5512	2489	1147	65.97
Proposed Accomplishments	Тс	otal		
# of Singlefamily Units	1			
# of Housing Units	1			
# of Properties	1			
LMI%:				65.97

Proposed budgets for organizations carrying out Activity:

Responsible Organization	Organization Type	Proposed Budget
City of Columbus1	Unknown	\$ 22,500.00

Location Description:

287 S. EUREKA AVENUE

Activity Description:

24CRF570.201(a) Acquisition -PROPERTY ACQUISITION FOR 25% SETASIDE DEVELOPMENT PROJECT NAME: HABITAT



Environmental Assessment:COMPLETEDEnvironmental Reviews:NoneActivity Attributes:NoneActivity Supporting Documents:



440502-010035488-1540 -1542 OAK ST ACQ-1540-1542 OAK ST

Activity Type:	Activity Status:	
and Banking - Acquisition (NSP Only)	Completed	
Project Number:	Project Title:	
ADF-C	(C)Land Banking; Acquisi	ition &
Projected Start Date:	Projected End Date:	
12/03/2009	02/03/2010	
Project Draw Block by HUD:	Project Draw Block D	ate by HUD:
lot Blocked		
Activity Draw Block by HUD:	Activity Draw Block D	ate by HUD:
Not Blocked		
Block Drawdown By Grantee:	Total Budget:	\$ 17,120.50
Not Blocked	Most Impacted and	
National Objective:	Distressed Budget:	\$ 0.00
MMI: Low, Moderate and Middle Income National Objective for	Other Funds:	\$ 0.00
NSP Only	Total Funds:	\$ 17,120.50

Benefit Report Type:

Area Benefit (Census)

Proposed Beneficiaries	Total	Low	Mod	Low/Mod%
# of Persons	4010	2126	645	69.10
Proposed Accomplishments	Тс	otal		
# of Singlefamily Units	2			
# of Housing Units	2			
# of Properties	1			
LMI%:				69.1

Proposed budgets for organizations carrying out Activity:

Responsible Organization	Organization Type	Proposed Budget
City of Columbus1	Unknown	\$ 20,201.00

Location Description:

1540-1542 OAK STREET, PARCEL 010-035488

Activity Description:



Environmental Assessment:	COMPLETED	
Environmental Reviews:	None	
Activity Attributes:	None	
Activity Supporting Document	s:	No



440502-010035803-146 N OGDEN AVE ACQ-25% SETASIDE-146 N OGDEN AVE

Activity Type:	Activity Status:	
and Banking - Acquisition (NSP Only)	Completed	
Project Number:	Project Title:	
ADF-C	(C)Land Banking; Acquisi	ition &
Projected Start Date:	Projected End Date:	
06/18/2009	08/27/2009	
Project Draw Block by HUD:	Project Draw Block D	ate by HUD:
Not Blocked		
Activity Draw Block by HUD:	Activity Draw Block D	ate by HUD:
Not Blocked		
Block Drawdown By Grantee:	Total Budget:	\$ 17,637.94
Not Blocked	Most Impacted and	
National Objective:	Distressed Budget:	\$ 0.00
H25: Funds targeted for housing for households whose incomes	Other Funds:	\$ 0.00
are at or under 50% Area Median Income.	Total Funds:	\$ 17,637.94

Benefit Report Type:

Area Benefit (Census)

Proposed Beneficiaries	Total	Low	Mod	Low/Mod%
# of Persons	5237	1956	1595	67.81
Proposed Accomplishments	То	otal		
# of Singlefamily Units	1			
# of Housing Units	1			
# of Properties	1			
LMI%:				67.81

Proposed budgets for organizations carrying out Activity:

Responsible Organization	Organization Type	Proposed Budget
City of Columbus1	Unknown	\$ 17,637.94

Location Description:

146 N. OGDEN AVENUE, PARCEL 010-035803

Activity Description:

24CRF570.201(a) Acquisition -PROPERTY ACQUISITION FOR 25% SETASIDE DEVELOPMENT PROJECT NAME: HILLTOP HOMES





440502-010035977-806 S OHIO AVE ACQ-806 S OHIO AVE

Activity Type:	Activity Status:		
Land Banking - Acquisition (NSP Only)	Completed	Completed	
Project Number:	Project Title:		
ADF-C	(C)Land Banking; Acquis	ition &	
Projected Start Date:	Projected End Date:		
10/05/2009	12/05/2009		
Project Draw Block by HUD:	Project Draw Block D	ate by HUD:	
Not Blocked			
Activity Draw Block by HUD:	Activity Draw Block D	ate by HUD	
Not Blocked			
Block Drawdown By Grantee:	Total Budget:	\$ 3,777.86	
Not Blocked	Most Impacted and		
National Objective:	Distressed Budget:	\$ 0.00	
LMMI: Low, Moderate and Middle Income National Objective for	Other Funds:	\$ 0.00	
NSP Only	Total Funds:	\$ 3,777.86	

Benefit Report Type:

Area Benefit (Census)

Proposed Beneficiaries	Total	Low	Mod	Low/Mod%
# of Persons	5377	2815	1122	73.22
Proposed Accomplishments	Тс	otal		
# of Singlefamily Units	1			
# of Housing Units	1			
# of Properties	1			
LMI%:				73.22

Proposed budgets for organizations carrying out Activity:

Responsible Organization	Organization Type	Proposed Budget
City of Columbus1	Unknown	\$ 5,252.00

Location Description:

806 S. OHIO AVENUE, PARCEL 010-035977

Activity Description:



Environmental Assessment:	COMPLETED	
Environmental Reviews:	None	
Activity Attributes:	None	
Activity Supporting Document	s:	No



440502-010036853-1643-1645 OAK ST ACQ-1643-1645 OAK ST

Activity Type:	Activity Status:		
Land Banking - Acquisition (NSP Only)	Completed	Completed	
Project Number:	Project Title:		
ADF-C	(C)Land Banking; Acquis	ition &	
Projected Start Date:	Projected End Date:		
12/03/2009	02/03/2010		
Project Draw Block by HUD:	Project Draw Block D	ate by HUD:	
Not Blocked			
Activity Draw Block by HUD:	Activity Draw Block D	ate by HUD:	
Not Blocked			
Block Drawdown By Grantee:	Total Budget:	\$ 8,368.00	
Not Blocked	Most Impacted and		
National Objective:	Distressed Budget:	\$ 0.00	
LMMI: Low, Moderate and Middle Income National Objective for	Other Funds:	\$ 0.00	
NSP Only	Total Funds:	\$ 8,368.00	

Benefit Report Type:

Area Benefit (Census)

Proposed Beneficiaries	Total	Low	Mod	Low/Mod%
# of Persons	4010	2126	645	69.10
Proposed Accomplishments	Тс	otal		
# of Singlefamily Units	2			
# of Housing Units	2			
# of Properties	1			
LMI%:				69.1

Proposed budgets for organizations carrying out Activity:

Responsible Organization	Organization Type	Proposed Budget
City of Columbus1	Unknown	\$ 8,915.00

Location Description:

1643-1645 OAK STREET, PARCEL 010-036853

Activity Description:





Environmental Assessment:	COMPLETED	
Environmental Reviews:	None	
Activity Attributes:	None	
Activity Supporting Document	s:	No



440502-010037592-147 BELVIDERE AVE ACQ-25% SETASIDE-147 BELVIDERE AVE

Activity Type:	Activity Status:	
and Banking - Acquisition (NSP Only)	Completed	
Project Number:	Project Title:	
ADF-C	(C)Land Banking; Acquisi	tion &
Projected Start Date:	Projected End Date:	
09/28/2009	11/28/2009	
Project Draw Block by HUD:	Project Draw Block Date by HUD	
Not Blocked		
Activity Draw Block by HUD:	Activity Draw Block Date by HUI	
Not Blocked		
Block Drawdown By Grantee:	Total Budget:	\$ 8,866.93
Not Blocked	Most Impacted and	
National Objective:	Distressed Budget:	\$ 0.00
H25: Funds targeted for housing for households whose incomes	Other Funds:	\$ 0.00
are at or under 50% Area Median Income.	Total Funds:	\$ 8,866.93

Benefit Report Type:

Area Benefit (Census)

Proposed Beneficiaries	Total	Low	Mod	Low/Mod%
# of Persons	6004	2348	1382	62.13
Proposed Accomplishments	Тс	otal		
# of Singlefamily Units	1			
# of Housing Units	1			
# of Properties	1			
LMI%:				62.13
LIVII /0.				02.13

Proposed budgets for organizations carrying out Activity:

Responsible Organization	Organization Type	Proposed Budget
City of Columbus1	Unknown	\$ 10,000.00

Location Description:

147 BELVIDERE AVENUE, PARCEL 010-037592

Activity Description:

24CRF570.201(a) Acquisition -PROPERTY ACQUISITION FOR 25% SETASIDE DEVELOPMENT PROJECT NAME: HILLTOP HOMES





440502-010038418-297 WEST PARK AVE ACQ-25% SETASIDE-297 WEST PARK AVE

Activity Type:	Activity Status:	
Land Banking - Acquisition (NSP Only)	Completed	
Project Number:	Project Title:	
ADF-C	(C)Land Banking; Acquis	ition &
Projected Start Date:	Projected End Date:	
07/08/2009	08/27/2009	
Project Draw Block by HUD:	Project Draw Block Date by HUD:	
Not Blocked		
Activity Draw Block by HUD:	Activity Draw Block Date by HUD	
Not Blocked		
Block Drawdown By Grantee:	Total Budget:	\$ 10,820.25
Not Blocked	Most Impacted and	
National Objective:	Distressed Budget:	\$ 0.00
LH25: Funds targeted for housing for households whose incomes	Other Funds:	\$ 0.00
are at or under 50% Area Median Income.	Total Funds:	\$ 10,820.25

Benefit Report Type:

Area Benefit (Census)

Proposed Beneficiaries	Total	Low	Mod	Low/Mod%
# of Persons	6343	3717	1353	79.93
Proposed Accomplishments	Тс	otal		
# of Singlefamily Units	1			
# of Housing Units	1			
# of Properties	1			
LMI%:				79.93

Proposed budgets for organizations carrying out Activity:

Responsible Organization	Organization Type	Proposed Budget
City of Columbus1	Unknown	\$ 10,820.25

Location Description:

297 WEST PARK AVE., PARCEL #010-038418

Activity Description:

24CRF570.201(a) Acquisition -PROPERTY ACQUISITION FOR 25% SETASIDE DEVELOPMENT PROJECT NAME: BOULEVARD HOMES





440502-010038679-42 WEST PARK AVE ACQ-25% SETASIDE-42 WEST PARK AVE

Activity Type:	Activity Status:			
Land Banking - Acquisition (NSP Only)	Completed	Completed		
Project Number:	Project Title:	Project Title:		
ADF-C	(C)Land Banking; Acquisi	ition &		
Projected Start Date:	Projected End Date:			
07/01/2009	08/27/2009			
Project Draw Block by HUD:	Project Draw Block Date by HUD			
Not Blocked				
Activity Draw Block by HUD:	Activity Draw Block Date by HUI			
Not Blocked				
Block Drawdown By Grantee:	Total Budget:	\$ 8,332.52		
Not Blocked	Most Impacted and			
National Objective:	Distressed Budget:	\$ 0.00		
LH25: Funds targeted for housing for households whose incomes	Other Funds:	\$ 0.00		
are at or under 50% Area Median Income.	Total Funds:	\$ 8,332.52		

Benefit Report Type:

Area Benefit (Census)

Proposed Beneficiaries	Total	Low	Mod	Low/Mod%
# of Persons	6343	3717	1353	79.93
Proposed Accomplishments	Тс	otal		
# of Singlefamily Units	1			
# of Housing Units	1			
# of Properties	1			
LMI%:				79.93

Proposed budgets for organizations carrying out Activity:

Responsible Organization	Organization Type	Proposed Budget
City of Columbus1	Unknown	\$ 8,332.52

Location Description:

42 WEST PARK AVE, PARCEL #010-0388679

Activity Description:

24CRF570.201(a) Acquisition -PROPERTY ACQUISITION FOR 25% SETASIDE DEVELOPMENT PROJECT NAME: BOULEVARD HOMES





440502-010038837-208 S. PRINCETON AVE ACQ-25% SETASIDE-208 S. PRINCETON

Activity Type:	Activity Status:		
Land Banking - Acquisition (NSP Only)	Completed		
Project Number:	Project Title:		
ADF-C	(C)Land Banking; Acquisition &		
Projected Start Date:	Projected End Date:		
08/05/2009	10/05/2009		
Project Draw Block by HUD:	Project Draw Block Date by HUD:		
Not Blocked			
Activity Draw Block by HUD:	Activity Draw Block Date by HUD:		
Not Blocked			
Block Drawdown By Grantee:	Total Budget:	\$ 10,218.20	
Not Blocked	Most Impacted and		
National Objective:	Distressed Budget:	\$ 0.00	
LH25: Funds targeted for housing for households whose incomes	Other Funds:	\$ 0.00	
are at or under 50% Area Median Income.	Total Funds:	\$ 10,218.20	

Benefit Report Type:

Area Benefit (Census)

Proposed Beneficiaries	Total	Low	Mod	Low/Mod%
# of Persons	6343	3717	1353	79.93
Proposed Accomplishments	Тс	otal		
# of Singlefamily Units	1			
# of Housing Units	1			
# of Properties	1			
LMI%:				79.93

Proposed budgets for organizations carrying out Activity:

Responsible Organization	Organization Type	Proposed Budget
City of Columbus1	Unknown	\$ 10,218.20

Location Description:

208 S. PRINCETON AVE.

Activity Description:

24CRF570.201(a) Acquisition -PROPERTY ACQUISITION FOR 25% SETASIDE DEVELOPMENT PROJECT NAME: BOULEVARD HOMES





440502-010038896-871 WILSON AVE ACQ-25% SETASIDE-871 WILSON AVE

Activity Type:	Activity Status:			
Land Banking - Acquisition (NSP Only)	Completed	Completed		
Project Number:	Project Title:	Project Title:		
ADF-C	(C)Land Banking; Acquis	ition &		
Projected Start Date:	Projected End Date:			
11/02/2009	01/02/2010			
Project Draw Block by HUD:	Project Draw Block Date by HUD:			
Not Blocked				
Activity Draw Block by HUD:	Activity Draw Block Date by HUD			
Not Blocked				
Block Drawdown By Grantee:	Total Budget:	\$ 17,103.9		
Not Blocked	Most Impacted and			
National Objective:	Distressed Budget:	\$ 0.00		
LH25: Funds targeted for housing for households whose incomes	Other Funds:	\$ 0.00		
are at or under 50% Area Median Income.	Total Funds:	\$ 17,103.95		

Benefit Report Type:

Area Benefit (Census)

Proposed Beneficiaries	Total	Low	Mod	Low/Mod%
# of Persons	5377	2815	1122	73.22
Proposed Accomplishments	Тс	otal		
# of Singlefamily Units	1			
# of Housing Units	1			
# of Properties	1			
				70.00
LMI%:				73.22

Proposed budgets for organizations carrying out Activity:

Responsible Organization	Organization Type	Proposed Budget
City of Columbus1	Unknown	\$ 18,320.00

Location Description:

871 WILSON AVENUE, PARCEL 010-0388896

Activity Description:

24CRF570.201(a) Acquisition -PROPERTY ACQUISITION FOR 25% SETASIDE DEVELOPMENT PROJECT NAME: WHITTIER LANDING





440502-010038966-337 S OGDEN AVE ACQ-25% SETASIDE-337 S OGDEN AVE

Activity Type:	Activity Status:			
Land Banking - Acquisition (NSP Only)	Completed	Completed		
Project Number:	Project Title:	Project Title:		
ADF-C	(C)Land Banking; Acquis	tion &		
Projected Start Date:	Projected End Date:	Projected End Date:		
06/08/2009	08/27/2009			
Project Draw Block by HUD:	Project Draw Block Date by HUD:			
Not Blocked				
Activity Draw Block by HUD:	Activity Draw Block Date by HUD			
Not Blocked				
Block Drawdown By Grantee:	Total Budget:	\$ 5,889.81		
Not Blocked	Most Impacted and			
National Objective:	Distressed Budget:	\$ 0.00		
LH25: Funds targeted for housing for households whose incomes	Other Funds:	\$ 0.00		
are at or under 50% Area Median Income.	Total Funds:	\$ 5,889.81		

Benefit Report Type:

Area Benefit (Census)

Proposed Beneficiaries	Total	Low	Mod	Low/Mod%
# of Persons	5512	2489	1147	65.97
Proposed Accomplishments	Тс	otal		
# of Singlefamily Units	1			
# of Housing Units	1			
# of Properties	1			
LMI%:				65.97

Proposed budgets for organizations carrying out Activity:

Responsible Organization	Organization Type	Proposed Budget
City of Columbus1	Unknown	\$ 5,889.81

Location Description:

33Y S. OGDEN AVENUE, PARCEL 010-038966

Activity Description:

24CRF570.201(a) Acquisition - PROPERTY ACQUISITION FOR 25% SETASIDE DEVELOPMENT PROJECT NAME: HILLTOP HOMES



Environmental Assessment:	COMPLETED	
Environmental Reviews:	None	
Activity Attributes:	None	
Activity Supporting Document	s:	No



440502-010040838-905 E 13TH ACQ-905 E 13TH

Activity Type:	Activity Status:		
Land Banking - Acquisition (NSP Only)	Completed		
Project Number:	Project Title:		
ADF-C	۔ (C)Land Banking; Acquisition &		
Projected Start Date:	Projected End Date:		
10/22/2009	12/22/2009		
Project Draw Block by HUD:	Project Draw Block Date by HUD:		
Not Blocked			
Activity Draw Block by HUD:	Activity Draw Block Date by HUD		
Not Blocked			
Block Drawdown By Grantee:	Total Budget:	\$ 8,154.03	
Not Blocked	Most Impacted and		
National Objective:	Distressed Budget:	\$ 0.00	
LMMI: Low, Moderate and Middle Income National Objective for	Other Funds:	\$ 0.00	
NSP Only	Total Funds:	\$ 8,154.03	

Benefit Report Type:

Area Benefit (Census)

Proposed Beneficiaries	Total	Low	Mod	Low/Mod%
# of Persons	1778	999	461	82.11
Proposed Accomplishments	То	tal		
# of Singlefamily Units	1			
# of Housing Units	1			
# of Properties	1			
LMI%:				82.11

Proposed budgets for organizations carrying out Activity:

Responsible Organization	Organization Type	Proposed Budget
City of Columbus1	Unknown	\$ 8,154.03

Location Description:

905 E. 13TH, PARCEL 010-040838

Activity Description:



Environmental Assessment:	COMPLETED	
Environmental Reviews:	None	
Activity Attributes:	None	
Activity Supporting Document	s:	No



440502-010043623-973 WILSON AVE ACQ-25% SETASIDE-973 WILSON AVE

Activity Type:	Activity Status:	
Land Banking - Acquisition (NSP Only)	Completed	
Project Number:	Project Title:	
ADF-C	(C)Land Banking; Acquisi	tion &
Projected Start Date:	Projected End Date:	
11/13/2009	01/13/2010	
Project Draw Block by HUD:	Project Draw Block D	ate by HUD:
Not Blocked		
Activity Draw Block by HUD:	Activity Draw Block D	ate by HUD:
Not Blocked		
Block Drawdown By Grantee:	Total Budget:	\$ 19,759.44
Not Blocked	Most Impacted and	
National Objective:	Distressed Budget:	\$ 0.00
LH25: Funds targeted for housing for households whose incomes	Other Funds:	\$ 0.00
are at or under 50% Area Median Income.	Total Funds:	\$ 19,759.44

Benefit Report Type:

Area Benefit (Census)

Proposed Beneficiaries	Total	Low	Mod	Low/Mod%
# of Persons	5377	2815	1122	73.22
Proposed Accomplishments	Тс	otal		
# of Singlefamily Units	1			
# of Housing Units	1			
# of Properties	1			
				70.00
LMI%:				73.22

Proposed budgets for organizations carrying out Activity:

Responsible Organization	Organization Type	Proposed Budget
City of Columbus1	Unknown	\$ 20,500.00

Location Description:

973 WILSON AVENUE, PARCEL 010-043623

Activity Description:

24CRF570.201(a) Acquisition -PROPERTY ACQUISITION FOR 25% SETASIDE DEVELOPMENT PROJECT NAME: WHITTIER LANDING





440502-010044025-334 N OGDEN AVE ACQ-25% SETASIDE-334 N OGDEN AVE

Activity Type:	Activity Status:		
Land Banking - Acquisition (NSP Only)	Completed		
Project Number:	Project Title:		
ADF-C	(C)Land Banking; Acquisi	tion &	
Projected Start Date:	Projected End Date:		
12/03/2009	02/03/2010		
Project Draw Block by HUD:	Project Draw Block Date by HUD:		
Not Blocked			
Activity Draw Block by HUD:	Activity Draw Block D	ate by HUD:	
Not Blocked			
Block Drawdown By Grantee:	Total Budget:	\$ 19,689.33	
Not Blocked	Most Impacted and		
National Objective:	Distressed Budget:	\$ 0.00	
LH25: Funds targeted for housing for households whose incomes	Other Funds:	\$ 0.00	
are at or under 50% Area Median Income.	Total Funds:	\$ 19,689.33	

Benefit Report Type:

Area Benefit (Census)

Proposed Beneficiaries	Total	Low	Mod	Low/Mod%
# of Persons	5237	1956	1595	67.81
Proposed Accomplishments	Тс	otal		
# of Singlefamily Units	1			
# of Housing Units	1			
# of Properties	1			
h				
LMI%:				67.81

Proposed budgets for organizations carrying out Activity:

Responsible Organization	Organization Type	Proposed Budget
City of Columbus1	Unknown	\$ 21,200.00

Location Description:

334 N. OGDEN AVENUE, PARCEL 010-044025

Activity Description:

24CRF570.201(a) Acquisition -PROPERTY ACQUISITION FOR 25% SETASIDE DEVELOPMENT PROJECT NAME: HILLTOP HOMES





440502-010046173-1889 BUCHER ST ACQ-1889 BUCHER ST

Activity Type:	Activity Status:		
Land Banking - Acquisition (NSP Only)	Completed		
Project Number:	Project Title:		
ADF-C	(C)Land Banking; Acquis	ition &	
Projected Start Date:	Projected End Date:		
10/13/2009	12/13/2009		
Project Draw Block by HUD:	Project Draw Block Date by HUD:		
Not Blocked			
Activity Draw Block by HUD:	Activity Draw Block D	ate by HUD:	
Not Blocked			
Block Drawdown By Grantee:	Total Budget:	\$ 4,148.35	
Not Blocked	Most Impacted and		
National Objective:	Distressed Budget:	\$ 0.00	
LMMI: Low, Moderate and Middle Income National Objective for	Other Funds:	\$ 0.00	
NSP Only	Total Funds:	\$ 4,148.35	

Benefit Report Type:

Area Benefit (Census)

Proposed Beneficiaries	Total	Low	Mod	Low/Mod%
# of Persons	3056	1850	680	82.79
Proposed Accomplishments	То	tal		
# of Singlefamily Units	1			
# of Housing Units	1			
# of Properties	1			
LMI%:				82.79

Proposed budgets for organizations carrying out Activity:

Responsible Organization	Organization Type	Proposed Budget
City of Columbus1	Unknown	\$ 4,750.00

Location Description:

1889 BUCHER STREET

Activity Description:





Environmental Assessment:	COMPLETED	
Environmental Reviews:	None	
Activity Attributes:	None	
Activity Supporting Document	s:	No



Grantee Activity Number:

440502-010046946/050986-1129 E COLUMBUS ST

Activity Title:

ACQ-25% SETASIDE-1129 E COLUMBUS ST

Activity Type:	Activity Status:	
Land Banking - Acquisition (NSP Only)	Completed	
Project Number:	Project Title:	
ADF-C	(C)Land Banking; Acquis	ition &
Projected Start Date:	Projected End Date:	
11/16/2009	01/16/2010	
Project Draw Block by HUD:	Project Draw Block D	ate by HUD:
Not Blocked		
Activity Draw Block by HUD:	Activity Draw Block	Date by HUD:
Not Blocked		
Block Drawdown By Grantee:	Total Budget:	\$ 9,092.84
Not Blocked	Most Impacted and	
National Objective:	Distressed Budget:	\$ 0.00
LH25: Funds targeted for housing for households whose incomes	Other Funds:	\$ 0.00
are at or under 50% Area Median Income.	Total Funds:	\$ 9,092.84

Benefit Report Type:

Area Benefit (Census)

Proposed Beneficiaries # of Persons	Total 5377	Low 2815	Mod 1122	Low/Mod% 73.22
Proposed Accomplishments # of Singlefamily Units # of Housing Units	To 1	tal		
# of Properties	1			73.22

Proposed budgets for organizations carrying out Activity:

Responsible OrganizationOrganization TypeProposed BudgetCity of Columbus1Unknown\$ 10,500.00

Location Description:

1129 E. COLUMBUS STREET, PARCELS #010-046946 & 010-050986

Activity Description:

24CRF570.201(a) Acquisition -PROPERTY ACQUISITION FOR 25% SETASIDE



DEVELOPMENT PROJECT NAME: WHITTIER LANDING

Environmental Assessment:	COMPLETED	
Environmental Reviews:	None	
Activity Attributes:	None	
Activity Supporting Documents	S:	None





440502-010047265-1399 GAULT ST ACQ-1399 GAULT ST.

Activity Type:	Activity Status:	
Land Banking - Acquisition (NSP Only)	Completed	
Project Number:	Project Title:	
ADF-C	(C)Land Banking; Acquis	ition &
Projected Start Date:	Projected End Date:	
07/01/2007	08/27/2009	
Project Draw Block by HUD:	Project Draw Block D	ate by HUD:
Not Blocked		
Activity Draw Block by HUD:	Activity Draw Block D	ate by HUD:
Not Blocked		
Block Drawdown By Grantee:	Total Budget:	\$ 5,462.77
Not Blocked	Most Impacted and	
National Objective:	Distressed Budget:	\$ 0.00
LMMI: Low, Moderate and Middle Income National Objective for	Other Funds:	\$ 0.00
NSP Only	Total Funds:	\$ 5,462.77

Benefit Report Type:

Area Benefit (Census)

Proposed Beneficiaries	Total	Low	Mod	Low/Mod%
# of Persons	2513	1366	419	71.03
Proposed Accomplishments	То	tal		
# of Singlefamily Units	1			
# of Housing Units	1			
# of Properties	1			
LMI%:				71.03

Proposed budgets for organizations carrying out Activity:

Responsible Organization	Organization Type	Proposed Budget
City of Columbus1	Unknown	\$ 5,462.77

Location Description:

1399 GAULT STREET, PARCEL #010-047265

Activity Description:



Environmental Assessment:	COMPLETED	
Environmental Reviews:	None	
Activity Attributes:	None	
Activity Supporting Document	s:	No



440502-010047602-273-275 N 17TH ST ACQ-273-275 N 17TH ST

Activity Type:	Activity Status:	
Land Banking - Acquisition (NSP Only)	Completed	
Project Number:	Project Title:	
ADF-C	(C)Land Banking; Acquisi	tion &
Projected Start Date:	Projected End Date:	
10/05/2009	10/05/2009	
Project Draw Block by HUD:	Project Draw Block D	ate by HUD:
Not Blocked		
Activity Draw Block by HUD:	Activity Draw Block D	ate by HUD:
Not Blocked		
Block Drawdown By Grantee:	Total Budget:	\$ 10,372.23
Not Blocked	Most Impacted and	
National Objective:	Distressed Budget:	\$ 0.00
LMMI: Low, Moderate and Middle Income National Objective for	Other Funds:	\$ 0.00
NSP Only	Total Funds:	\$ 10,372.23

Benefit Report Type:

Area Benefit (Census)

Proposed Beneficiaries	Total	Low	Mod	Low/Mod%
# of Persons	1779	1104	300	78.92
Proposed Accomplishments	То	tal		
# of Singlefamily Units	2			
# of Housing Units	2			
# of Properties	1			
LMI%:				78.92

Proposed budgets for organizations carrying out Activity:

Responsible Organization	Organization Type	Proposed Budget
City of Columbus1	Unknown	\$ 10,500.00

Location Description:

273-275 N. 17TH STREET, PARCEL 010-047602

Activity Description:





Environmental Assessment:	COMPLETED	
Environmental Reviews:	None	
Activity Attributes:	None	
Activity Supporting Document	s:	No



440502-010047999-617 E GIBBARD AVE ACQ-617 E GIBBARD AVE

Activity Type:	Activity Status:	
Land Banking - Acquisition (NSP Only)	Completed	
Project Number:	Project Title:	
ADF-C	(C)Land Banking; Acquisi	ition &
Projected Start Date:	Projected End Date:	
12/03/2009	02/03/2010	
Project Draw Block by HUD:	Project Draw Block D	ate by HUD:
Not Blocked		
Activity Draw Block by HUD:	Activity Draw Block D	ate by HUD:
Not Blocked		
Block Drawdown By Grantee:	Total Budget:	\$ 11,343.17
Not Blocked	Most Impacted and	
National Objective:	Distressed Budget:	\$ 0.00
LMMI: Low, Moderate and Middle Income National Objective for	Other Funds:	\$ 0.00
NSP Only	Total Funds:	\$ 11,343.17

Benefit Report Type:

Area Benefit (Census)

Proposed Beneficiaries	Total	Low	Mod	Low/Mod%
# of Persons	1782	1088	379	82.32
Proposed Accomplishments	То	tal		
# of Singlefamily Units	1			
# of Housing Units	1			
# of Properties	1			
LMI%:				82.32

Proposed budgets for organizations carrying out Activity:

Responsible Organization	Organization Type	Proposed Budget
City of Columbus1	Unknown	\$ 11,500.00

Location Description:

617 E. GIBBARD AVENUE, PARCEL 010-047999

Activity Description:



Environmental Assessment:	COMPLETED	
Environmental Reviews:	None	
Activity Attributes:	None	
Activity Supporting Documents:		



Grantee Activity Number:

440502-010048319-1601 N CLEVELAND AVE

Activity Title:

ACQ-1601 N CLEVELAND AVE

Activity Type:	Activity Status:		
Land Banking - Acquisition (NSP Only)	Completed		
Project Number:	Project Title:		
ADF-C	(C)Land Banking; Acquis	ition &	
Projected Start Date:	Projected End Date:		
06/18/2009	08/27/2009		
Project Draw Block by HUD:	Project Draw Block Date by HUD:		
Not Blocked			
Activity Draw Block by HUD:	Activity Draw Block D	ate by HUD	
Not Blocked			
Block Drawdown By Grantee:	Total Budget:	\$ 8,694.43	
Not Blocked	Most Impacted and		
National Objective:	Distressed Budget:	\$ 0.00	
LMMI: Low, Moderate and Middle Income National Objective for	Other Funds:	\$ 0.00	
NSP Only	Total Funds:	\$ 8,694.43	

Benefit Report Type:

Area Benefit (Census)

Proposed Beneficiaries # of Persons	Total 1778	Low 999	Mod 461	Low/Mod% 82.11
Proposed Accomplishments # of Singlefamily Units	To 1	tal		
# of Housing Units # of Properties	1			
LMI%:				82.11

Proposed budgets for organizations carrying out Activity:

Responsible Organization	Organization Type	Proposed Budget
City of Columbus1	Unknown	\$ 8,694.43

Location Description:

1601 N. CLEVELAND AVENUE, PARCEL 010-048319

Activity Description:



Environmental Assessment:	COMPLETED	
Environmental Reviews:	None	
Activity Attributes:	None	
Activity Supporting Document	s:	No



440502-010048320-1597 CLEVELAND AVE ACQ-1597 CLEVELAND AVE

Activity Type:	Activity Status:		
and Banking - Acquisition (NSP Only)	Completed		
Project Number:	Project Title:		
ADF-C	(C)Land Banking; Acquisi	tion &	
Projected Start Date:	Projected End Date:		
10/27/2009	12/27/2009		
Project Draw Block by HUD:	Project Draw Block Date by HUD:		
Not Blocked			
Activity Draw Block by HUD:	Activity Draw Block D	ate by HUD:	
Not Blocked			
Block Drawdown By Grantee:	Total Budget:	\$ 12,547.13	
Not Blocked	Most Impacted and		
National Objective:	Distressed Budget:	\$ 0.00	
MMI: Low, Moderate and Middle Income National Objective for	Other Funds:	\$ 0.00	
NSP Only	Total Funds:	\$ 12,547.13	

Benefit Report Type:

Area Benefit (Census)

Proposed Beneficiaries	Total	Low	Mod	Low/Mod%
# of Persons	1778	999	461	82.11
Proposed Accomplishments	Тс	otal		
# of Singlefamily Units	1			
# of Housing Units	1			
# of Properties	1			
LMI%:				82.11

Proposed budgets for organizations carrying out Activity:

Responsible Organization	Organization Type	Proposed Budget
City of Columbus1	Unknown	\$ 13,500.00

Location Description:

1597 CLEVELAND AVENUE, PARCEL 010-048320

Activity Description:



Environmental Assessment:	COMPLETED	
Environmental Reviews:	None	
Activity Attributes:	None	
Activity Supporting Document	s:	No



440502-010048398-1088 E. 15TH AVE. ACQ-1088 E. 15TH AVE.

Activity Type:	Activity Status:		
Land Banking - Acquisition (NSP Only)	Completed		
Project Number:	Project Title:		
ADF-C	(C)Land Banking; Acquis	ition &	
Projected Start Date:	Projected End Date:		
08/13/2009	10/13/2009		
Project Draw Block by HUD:	Project Draw Block Date by HUD:		
Not Blocked			
Activity Draw Block by HUD:	Activity Draw Block D	ate by HUD:	
Not Blocked			
Block Drawdown By Grantee:	Total Budget:	\$ 10,730.34	
Not Blocked	Most Impacted and		
National Objective:	Distressed Budget:	\$ 0.00	
LMMI: Low, Moderate and Middle Income National Objective for	Other Funds:	\$ 0.00	
NSP Only	Total Funds:	\$ 10,730.34	

Benefit Report Type:

Area Benefit (Census)

Proposed Beneficiaries	Total	Low	Mod	Low/Mod%
# of Persons	1778	999	461	82.11
Proposed Accomplishments	То	tal		
# of Singlefamily Units	1			
# of Housing Units	1			
# of Properties	1			
LMI%:				82.11

Proposed budgets for organizations carrying out Activity:

Responsible Organization	Organization Type	Proposed Budget
City of Columbus1	Unknown	\$ 10,730.34

Location Description:

1088 E. 15TH AVE.

Activity Description:



Environmental Assessment:	COMPLETED	
Environmental Reviews:	None	
Activity Attributes:	None	
Activity Supporting Document	s:	No



440502-010048808-714 REINHARD AVE ACQ-714 REINHARD AVE

Activity Type:	Activity Status:		
Land Banking - Acquisition (NSP Only)	Completed		
Project Number:	Project Title:		
ADF-C	(C)Land Banking; Acquis	ition &	
Projected Start Date:	Projected End Date:		
12/03/2009	02/03/2010		
Project Draw Block by HUD:	Project Draw Block Date by HUD:		
Not Blocked			
Activity Draw Block by HUD:	Activity Draw Block D	ate by HUD:	
Not Blocked			
Block Drawdown By Grantee:	Total Budget:	\$ 10,573.00	
Not Blocked	Most Impacted and		
National Objective:	Distressed Budget:	\$ 0.00	
LMMI: Low, Moderate and Middle Income National Objective for	Other Funds:	\$ 0.00	
NSP Only	Total Funds:	\$ 10,573.00	

Benefit Report Type:

Area Benefit (Census)

Proposed Beneficiaries	Total	Low	Mod	Low/Mod%
# of Persons	2958	1270	744	68.09
Proposed Accomplishments	То	tal		
# of Singlefamily Units	1			
# of Housing Units	1			
# of Properties	1			
LMI%:				68.09

Proposed budgets for organizations carrying out Activity:

Responsible Organization	Organization Type	Proposed Budget
City of Columbus1	Unknown	\$ 11,500.00

Location Description:

714 REINHARD AVENUE, PARCEL 010-048808

Activity Description:



Environmental Assessment:	COMPLETED	
Environmental Reviews:	None	
Activity Attributes:	None	
Activity Supporting Document	s:	No



440502-010049277-134 N. HARRIS AVE. ACQ-134 N. HARRIS AVE.

Activity Type:	Activity Status:		
Land Banking - Acquisition (NSP Only)	Completed		
Project Number:	Project Title:		
ADF-C	(C)Land Banking; Acquis	ition &	
Projected Start Date:	Projected End Date:		
08/18/2009	10/18/2009		
Project Draw Block by HUD:	Project Draw Block Date by HUD:		
Not Blocked			
Activity Draw Block by HUD:	Activity Draw Block D	ate by HUD:	
Not Blocked			
Block Drawdown By Grantee:	Total Budget:	\$ 4,464.02	
Not Blocked	Most Impacted and		
National Objective:	Distressed Budget:	\$ 0.00	
LMMI: Low, Moderate and Middle Income National Objective for	Other Funds:	\$ 0.00	
NSP Only	Total Funds:	\$ 4,464.02	

Benefit Report Type:

Area Benefit (Census)

Proposed Beneficiaries	Total	Low	Mod	Low/Mod%
# of Persons	5237	1956	1595	67.81
Proposed Accomplishments	То	tal		
# of Singlefamily Units	1			
# of Housing Units	1			
# of Properties	1			
LMI%:				67.81
LIVII /0.				07.01

Proposed budgets for organizations carrying out Activity:

Responsible Organization	Organization Type	Proposed Budget
City of Columbus1	Unknown	\$ 4,464.02

Location Description:

134 N. HARRIS AVE.

Activity Description:



Environmental Assessment:	COMPLETED	
Environmental Reviews:	None	
Activity Attributes:	None	
Activity Supporting Document	s:	No



440502-010049561-1268 E 23RD AVE ACQ-1268 E 23RD AVE

Activity Type:	Activity Status:		
Land Banking - Acquisition (NSP Only)	Completed		
Project Number:	Project Title:		
ADF-C	(C)Land Banking; Acquisi	tion &	
Projected Start Date:	Projected End Date:		
12/03/2009	02/03/2010		
Project Draw Block by HUD:	Project Draw Block Date by HUD:		
Not Blocked			
Activity Draw Block by HUD:	Activity Draw Block D	ate by HUD	
Not Blocked			
Block Drawdown By Grantee:	Total Budget:	\$ 9,948.08	
Not Blocked	Most Impacted and		
National Objective:	Distressed Budget:	\$ 0.00	
LMMI: Low, Moderate and Middle Income National Objective for	Other Funds:	\$ 0.00	
NSP Only	Total Funds:	\$ 9,948.08	

Benefit Report Type:

Area Benefit (Census)

Proposed Beneficiaries	Total	Low	Mod	Low/Mod%
# of Persons	3909	2056	1025	78.82
Proposed Accomplishments	Тс	otal		
# of Singlefamily Units	1			
# of Housing Units	1			
# of Properties	1			
LMI%:				78.82
				10.02

Proposed budgets for organizations carrying out Activity:

Responsible Organization	Organization Type	Proposed Budget
City of Columbus1	Unknown	\$ 11,000.00

Location Description:

1268 E. 23RD AVENUE, PARCEL 010-049561

Activity Description:





Environmental Assessment:	COMPLETED	
Environmental Reviews:	None	
Activity Attributes:	None	
Activity Supporting Document	s:	No



440502-010050431-705 OAKWOOD ACQ-705 OAKWOOD

Activity Type:	Activity Status:		
Land Banking - Acquisition (NSP Only)	Completed		
Project Number:	Project Title:		
ADF-C	(C)Land Banking; Acquis	ition &	
Projected Start Date:	Projected End Date:		
06/08/2009	08/27/2009		
Project Draw Block by HUD:	Project Draw Block Date by HUD:		
Not Blocked			
Activity Draw Block by HUD:	Activity Draw Block	Date by HUD:	
Not Blocked			
Block Drawdown By Grantee:	Total Budget:	\$ 11,011.53	
Not Blocked	Most Impacted and		
National Objective:	Distressed Budget:	\$ 0.00	
LMMI: Low, Moderate and Middle Income National Objective for	Other Funds:	\$ 0.00	
NSP Only	Total Funds:	\$ 11,011.53	

Benefit Report Type:

Area Benefit (Census)

Proposed Beneficiaries	Total	Low	Mod	Low/Mod%
# of Persons	3401	2151	553	79.51
Proposed Accomplishments	То	tal		
# of Singlefamily Units	1			
# of Housing Units	1			
# of Properties	1			
LMI%:				79.51

Proposed budgets for organizations carrying out Activity:

Responsible Organization	Organization Type	Proposed Budget
City of Columbus1	Unknown	\$ 11,011.53

Location Description:

705 OAKWOOD, PARCEL 010-050431

Activity Description:



Environmental Assessment:	COMPLETED	
Environmental Reviews:	None	
Activity Attributes:	None	
Activity Supporting Document	s:	No



Grantee Activity Number:

440502-010050823-1469 N CLEVELAND AVE

Activity Title:

ACQ-1469 N CLEVELAND AVE

Activity Type:	Activity Status:		
Land Banking - Acquisition (NSP Only)	Completed		
Project Number:	Project Title:		
ADF-C	(C)Land Banking; Acquis	ition &	
Projected Start Date:	Projected End Date:		
10/05/2009	12/05/2009		
Project Draw Block by HUD:	Project Draw Block Date by HUD:		
Not Blocked			
Activity Draw Block by HUD:	Activity Draw Block D	ate by HUD:	
Not Blocked			
Block Drawdown By Grantee:	Total Budget:	\$ 12,360.38	
Not Blocked	Most Impacted and		
National Objective:	Distressed Budget:	\$ 0.00	
	Other Funds:	\$ 0.00	
LMMI: Low, Moderate and Middle Income National Objective for	Other Fullus.	φ 0.00	

Benefit Report Type:

Area Benefit (Census)

Proposed Beneficiaries # of Persons	Total 1778	Low 999	Mod 461	Low/Mod% 82.11
Proposed Accomplishments # of Singlefamily Units	To 1	tal		
# of Housing Units # of Properties	1 1			
LMI%:				82.11

Proposed budgets for organizations carrying out Activity:

Responsible Organization	Organization Type	Proposed Budget
City of Columbus1	Unknown	\$ 13,370.00

Location Description:

1469 N. CLEVELAND AVENUE, PARCEL 010-050823

Activity Description:



Environmental Assessment:	COMPLETED	
Environmental Reviews:	None	
Activity Attributes:	None	
Activity Supporting Document	s:	No



440502-010051235-287 S. TERRACE AVE ACQ-287 S. TERRACE AVE

Activity Type:	Activity Status:		
Land Banking - Acquisition (NSP Only)	Completed		
Project Number:	Project Title:		
ADF-C	(C)Land Banking; Acquisi	tion &	
Projected Start Date:	Projected End Date:		
08/31/2009	10/30/2009		
Project Draw Block by HUD:	Project Draw Block Date by HUD:		
Not Blocked			
Activity Draw Block by HUD:	Activity Draw Block D	ate by HUD:	
Not Blocked			
Block Drawdown By Grantee:	Total Budget:	\$ 15,510.80	
Not Blocked	Most Impacted and		
National Objective:	Distressed Budget:	\$ 0.00	
LMMI: Low, Moderate and Middle Income National Objective for	Other Funds:	\$ 0.00	
NSP Only	Total Funds:	\$ 15,510.80	

Benefit Report Type:

Area Benefit (Census)

Total	Low	Mod	Low/Mod%
5512	2489	1147	65.97
Тс	otal		
1			
1			
1			
			65.97
	5512		5512 2489 1147

Proposed budgets for organizations carrying out Activity:

Responsible Organization	Organization Type	Proposed Budget
City of Columbus1	Unknown	\$ 15,850.00

Location Description:

287 S. TERRACE AVENUE, PARCEL 010-051235

Activity Description:



Environmental Assessment:	COMPLETED	
Environmental Reviews:	None	
Activity Attributes:	None	
Activity Supporting Document	s:	No



440502-010051752-876 LINWOOD AVE ACQ-25% SETASIDE-876 LINWOOD AVE

Activity Type:	Activity Status:	
Land Banking - Acquisition (NSP Only)	Completed	
Project Number:	Project Title:	
ADF-C	(C)Land Banking; Acquis	ition &
Projected Start Date:	Projected End Date:	
10/13/2009	12/13/2009	
Project Draw Block by HUD:	Project Draw Block D	ate by HUD:
Not Blocked		
Activity Draw Block by HUD:	Activity Draw Block D	ate by HUD:
Not Blocked		
Block Drawdown By Grantee:	Total Budget:	\$ 15,317.94
Not Blocked	Most Impacted and	
National Objective:	Distressed Budget:	\$ 0.00
LH25: Funds targeted for housing for households whose incomes	Other Funds:	\$ 0.00
are at or under 50% Area Median Income.	Total Funds:	\$ 15,317.94

Benefit Report Type:

Area Benefit (Census)

Proposed Beneficiaries	Total	Low	Mod	Low/Mod%
# of Persons	5377	2815	1122	73.22
Proposed Accomplishments	т	otal		
# of Singlefamily Units	1			
# of Housing Units	1			
# of Properties	1			
LMI%:				73.22
harter / 0.				10.22

Proposed budgets for organizations carrying out Activity:

Responsible Organization	Organization Type	Proposed Budget
City of Columbus1	Unknown	\$ 16,340.00

Location Description:

876 LINWOOD AVENUE

Activity Description:

24CRF570.201(a) Acquisition -PROPERTY ACQUISITION FOR 25% SETASIDE DEVELOPMENT PROJECT NAME: WHITTIER LANDING



Environmental Assessment:COMPLETEDEnvironmental Reviews:NoneActivity Attributes:NoneActivity Supporting Documents:



440502-010051979-789 REINHARD AVE ACQ-789 REINHARD AVE

Activity Type:	Activity Status:	
Land Banking - Acquisition (NSP Only)	Completed	
Project Number:	Project Title:	
ADF-C	(C)Land Banking; Acquis	ition &
Projected Start Date:	Projected End Date:	
05/21/2009	08/27/2009	
Project Draw Block by HUD:	Project Draw Block D	ate by HUD:
Not Blocked		
Activity Draw Block by HUD:	Activity Draw Block D	ate by HUD:
Not Blocked		
Block Drawdown By Grantee:	Total Budget:	\$ 1,090.01
Not Blocked	Most Impacted and	
National Objective:	Distressed Budget:	\$ 0.00
LMMI: Low, Moderate and Middle Income National Objective for	Other Funds:	\$ 0.00
NSP Only	Total Funds:	\$ 1,090.01

Benefit Report Type:

Area Benefit (Census)

Proposed Beneficiaries	Total	Low	Mod	Low/Mod%
# of Persons	2958	1270	744	68.09
Proposed Accomplishments	То	tal		
# of Singlefamily Units	1			
# of Housing Units	1			
# of Properties	1			
LMI%:				68.09

Proposed budgets for organizations carrying out Activity:

Responsible Organization	Organization Type	Proposed Budget
City of Columbus1	Unknown	\$ 1,090.01

Location Description:

789 REINHARD AVENUE, PARCEL 010-051979

Activity Description:



Environmental Assessment:	COMPLETED	
Environmental Reviews:	None	
Activity Attributes:	None	
Activity Supporting Document	s:	No



440502-010052742-156 N 20TH ACQ-156 N 20TH

Activity Type:	Activity Status:	
and Banking - Acquisition (NSP Only)	Completed	
Project Number:	Project Title:	
ADF-C	(C)Land Banking; Acquis	ition &
Projected Start Date:	Projected End Date:	
10/22/2009	12/22/2009	
Project Draw Block by HUD:	Project Draw Block D	ate by HUD:
Not Blocked		
Activity Draw Block by HUD:	Activity Draw Block D	ate by HUD:
Not Blocked		
Block Drawdown By Grantee:	Total Budget:	\$ 38,436.61
Not Blocked	Most Impacted and	
National Objective:	Distressed Budget:	\$ 0.00
MMI: Low, Moderate and Middle Income National Objective for	Other Funds:	\$ 0.00
NSP Only	Total Funds:	\$ 38,436.61

Benefit Report Type:

Area Benefit (Census)

Proposed Beneficiaries	Total	Low	Mod	Low/Mod%
# of Persons	1779	1104	300	78.92
Proposed Accomplishments	Тс	otal		
# of Singlefamily Units	1			
# of Housing Units	1			
# of Properties	1			
LMI%:				78.92

Proposed budgets for organizations carrying out Activity:

Responsible Organization	Organization Type	Proposed Budget
City of Columbus1	Unknown	\$ 39,000.00

Location Description:

156 N. 20TH, PARCEL 010-052742

Activity Description:



Environmental Assessment:	COMPLETED	
Environmental Reviews:	None	
Activity Attributes:	None	
Activity Supporting Document	s:	No



440502-010053547-905 HEYL AVE ACQ-905 HEYL AVE

Activity Type:	Activity Status:	
Land Banking - Acquisition (NSP Only)	Completed	
Project Number:	Project Title:	
ADF-C	(C)Land Banking; Acquis	ition &
Projected Start Date:	Projected End Date:	
06/08/2009	08/27/2009	
Project Draw Block by HUD:	Project Draw Block Date by HUD:	
Not Blocked		
Activity Draw Block by HUD:	Activity Draw Block D	ate by HUD
Not Blocked		
Block Drawdown By Grantee:	Total Budget:	\$ 4,880.01
Not Blocked	Most Impacted and	
National Objective:	Distressed Budget:	\$ 0.00
LMMI: Low, Moderate and Middle Income National Objective for	Other Funds:	\$ 0.00
NSP Only	Total Funds:	\$ 4,880.01

Benefit Report Type:

Area Benefit (Census)

Proposed Beneficiaries	Total	Low	Mod	Low/Mod%
# of Persons	2375	1303	619	80.93
Proposed Accomplishments	То	otal		
# of Singlefamily Units	1			
# of Housing Units	1			
# of Properties	1			
LMI%:				80.93

Proposed budgets for organizations carrying out Activity:

Responsible Organization	Organization Type	Proposed Budget
City of Columbus1	Unknown	\$ 4,880.01

Location Description:

905 HEYL AVENUE, PARCEL 010-053547

Activity Description:

24CRF570.201(a) Acquisition - LAND BANK PROPERTY ACQUISITION DEVELOPMENT PROJECT NAME: COMMUNITY DEVELOPMENT FOR ALL PEOPLE



Environmental Assessment:	COMPLETED	
Environmental Reviews:	None	
Activity Attributes:	None	
Activity Supporting Document	s:	No



440502-010053702-1532 RICHMOND AVE ACQ-1532 RICHMOND AVE

Activity Type:	Activity Status:			
Land Banking - Acquisition (NSP Only)	Completed	Completed		
Project Number:	Project Title:			
ADF-C	(C)Land Banking; Acquisition &			
Projected Start Date:	Projected End Date:			
10/05/2009	12/05/2009			
Project Draw Block by HUD:	Project Draw Block Date by HUD:			
Not Blocked				
Activity Draw Block by HUD:	Activity Draw Block D	ate by HUD:		
Not Blocked				
Block Drawdown By Grantee:	Total Budget:	\$ 13,728.85		
Not Blocked	Most Impacted and			
National Objective:	Distressed Budget:	\$ 0.00		
MMI: Low, Moderate and Middle Income National Objective for	Other Funds:	\$ 0.00		
NSP Only	Total Funds:	\$ 13,728.85		

Benefit Report Type:

Area Benefit (Census)

Proposed Beneficiaries	Total	Low	Mod	Low/Mod%
# of Persons	3381	2081	585	78.85
Proposed Accomplishments	То	tal		
# of Singlefamily Units	1			
# of Housing Units	1			
# of Properties	1			
LMI%:				78.85

Proposed budgets for organizations carrying out Activity:

Responsible Organization	Organization Type	Proposed Budget
City of Columbus1	Unknown	\$ 15,251.00

Location Description:

1532 RICHMOND AVENUE, PARCEL 010-053702

Activity Description:



Environmental Assessment:	COMPLETED	
Environmental Reviews:	None	
Activity Attributes:	None	
Activity Supporting Document	s:	No



440502-010055107-230 S. EUREKA AVE. ACQ-25% SETASIDE-230 S. EUREKA AVE.

Activity Type:	Activity Status:	
Land Banking - Acquisition (NSP Only)	Completed	
Project Number:	Project Title:	
ADF-C	(C)Land Banking; Acquisi	ition &
Projected Start Date:	Projected End Date:	
08/13/2009	10/13/2009	
Project Draw Block by HUD:	Project Draw Block Date by HUD	
Not Blocked		
Activity Draw Block by HUD:	Activity Draw Block D	ate by HUD
Not Blocked		
Block Drawdown By Grantee:	Total Budget:	\$ 7,635.85
Not Blocked	Most Impacted and	
National Objective:	Distressed Budget:	\$ 0.00
LH25: Funds targeted for housing for households whose incomes	Other Funds:	\$ 0.00
are at or under 50% Area Median Income.	Total Funds:	\$ 7,635.85

Benefit Report Type:

Area Benefit (Census)

Proposed Beneficiaries	Total	Low	Mod	Low/Mod%
# of Persons	5512	2489	1147	65.97
Proposed Accomplishments	Тс	otal		
# of Singlefamily Units	1			
# of Housing Units	1			
# of Properties	1			
h				
LMI%:				65.97

Proposed budgets for organizations carrying out Activity:

Responsible Organization	Organization Type	Proposed Budget
City of Columbus1	Unknown	\$ 7,635.85

Location Description:

230 S. EUREKA AVE.

Activity Description:

24CRF570.201(a) Acquisition -PROPERTY ACQUISITION FOR 25% SETASIDE DEVELOPMENT PROJECT NAME: HILLTOP HOMES



Environmental Assessment:COMPLETEDEnvironmental Reviews:NoneActivity Attributes:NoneActivity Supporting Documents:



440502-010055296-740 S 18TH ST ACQ-740 S 18TH ST

Activity Type:	Activity Status:		
and Banking - Acquisition (NSP Only)	Completed		
Project Number:	Project Title:		
ADF-C	(C)Land Banking; Acquisi	ition &	
Projected Start Date:	Projected End Date:		
08/31/2009	10/31/2009		
Project Draw Block by HUD:	Project Draw Block Date by HUD:		
lot Blocked			
Activity Draw Block by HUD:	Activity Draw Block D	ate by HUD:	
Not Blocked			
Block Drawdown By Grantee:	Total Budget:	\$ 14,799.04	
lot Blocked	Most Impacted and		
National Objective:	Distressed Budget:	\$ 0.00	
MMI: Low, Moderate and Middle Income National Objective for	Other Funds:	\$ 0.00	
NSP Only	Total Funds:	\$ 14,799.04	

Benefit Report Type:

Area Benefit (Census)

Proposed Beneficiaries	Total	Low	Mod	Low/Mod%
# of Persons	2375	1303	619	80.93
Proposed Accomplishments	То	tal		
# of Singlefamily Units	1			
# of Housing Units	1			
# of Properties	1			
LMI%:				80.93

Proposed budgets for organizations carrying out Activity:

Responsible Organization	Organization Type	Proposed Budget
City of Columbus1	Unknown	\$ 14,799.04

Location Description:

740 S. 18TH STREET, PARCEL 010-055296

Activity Description:

24CRF570.201(a) Acquisition - LAND BANK PROPERTY ACQUISITION DEVELOPMENT PROJECT NAME: COMMUNITY DEVELOPMENT FOR ALL PEOPLE



Environmental Assessment:	COMPLETED	
Environmental Reviews:	None	
Activity Attributes:	None	
Activity Supporting Document	s:	No



Grantee Activity Number:

440502-010055695-89-91 WHITETHORNE AVE

Activity Title:

ACQ-89-91 WHITETHORNE AVE

Activity Type:	Activity Status:		
Land Banking - Acquisition (NSP Only)	Completed		
Project Number:	Project Title:	Project Title:	
ADF-C	(C)Land Banking; Acquis	ition &	
Projected Start Date:	Projected End Date:		
06/18/2009	08/27/2009		
Project Draw Block by HUD:	Project Draw Block Date by HUD:		
Not Blocked			
Activity Draw Block by HUD:	Activity Draw Block D	Date by HUD:	
Not Blocked			
Block Drawdown By Grantee:	Total Budget:	\$ 11,042.75	
Not Blocked	Most Impacted and		
National Objective:	Distressed Budget:	\$ 0.00	
LMMI: Low, Moderate and Middle Income National Objective for	Other Funds:	\$ 0.00	
NSP Only	Total Funds:	\$ 11,042.75	

Benefit Report Type:

Area Benefit (Census)

Proposed Beneficiaries # of Persons	Total 5512	Low 2489	Mod 1147	Low/Mod% 65.97
Proposed Accomplishments # of Singlefamily Units	T c 2	otal		
# of Housing Units	2			
# of Properties	1			65.97
LIVII /0.				65.97

Proposed budgets for organizations carrying out Activity:

Responsible Organization	Organization Type	Proposed Budget
City of Columbus1	Unknown	\$ 11,042.75

Location Description:

89-91 WHITETHORNE AVENUE, PARCEL 010-055695

Activity Description:



Environmental Assessment:	COMPLETED	
Environmental Reviews:	None	
Activity Attributes:	None	
Activity Supporting Document	s:	No



440502-010055984-344 LOEFFLER AVE 344 LOEFFLE AVE

Activity Type:	Activity Status:		
and Banking - Acquisition (NSP Only)	Completed		
Project Number:	Project Title:		
ADF-C	(C)Land Banking; Acquisi	ition &	
Projected Start Date:	Projected End Date:		
07/01/2009	08/27/2009		
Project Draw Block by HUD:	Project Draw Block Date by HUD:		
lot Blocked			
Activity Draw Block by HUD:	Activity Draw Block D	ate by HUD:	
Not Blocked			
Block Drawdown By Grantee:	Total Budget:	\$ 15,225.31	
lot Blocked	Most Impacted and		
National Objective:	Distressed Budget:	\$ 0.00	
MMI: Low, Moderate and Middle Income National Objective for	Other Funds:	\$ 0.00	
NSP Only	Total Funds:	\$ 15,225.31	

Benefit Report Type:

Area Benefit (Census)

Proposed Beneficiaries	Total	Low	Mod	Low/Mod%
# of Persons	4010	2126	645	69.10
Proposed Accomplishments	То	tal		
# of Singlefamily Units	1			
# of Housing Units	1			
# of Properties	1			
LMI%:				69.1

Proposed budgets for organizations carrying out Activity:

Responsible Organization	Organization Type	Proposed Budget
City of Columbus1	Unknown	\$ 15,225.31

Location Description:

344 LOEFFLER AVE., PARCEL #010-055984

Activity Description:



Environmental Assessment:	COMPLETED	
Environmental Reviews:	None	
Activity Attributes:	None	
Activity Supporting Document	s:	No



440502-010056249-82 CYPRESS AVE ACQ-25% SETASIDE-82 CYPRESS AVE

Activity Type:	Activity Status:	
Land Banking - Acquisition (NSP Only)	Completed	
Project Number:	Project Title:	
ADF-C	(C)Land Banking; Acquis	ition &
Projected Start Date:	Projected End Date:	
10/05/2009	12/05/2009	
Project Draw Block by HUD:	Project Draw Block Date by HUD	
Not Blocked		
Activity Draw Block by HUD:	Activity Draw Block D	ate by HUD
Not Blocked		
Block Drawdown By Grantee:	Total Budget:	\$ 10,137.65
Not Blocked	Most Impacted and	
National Objective:	Distressed Budget:	\$ 0.00
LH25: Funds targeted for housing for households whose incomes	Other Funds:	\$ 0.00
are at or under 50% Area Median Income.	Total Funds:	\$ 10,137.65

Benefit Report Type:

Area Benefit (Census)

Proposed Beneficiaries	Total	Low	Mod	Low/Mod%
# of Persons	6343	3717	1353	79.93
Proposed Accomplishments	Тс	otal		
# of Singlefamily Units	1			
# of Housing Units	1			
# of Properties	1			
LMI%:				79.93

Proposed budgets for organizations carrying out Activity:

Responsible Organization	Organization Type	Proposed Budget
City of Columbus1	Unknown	\$ 11,291.00

Location Description:

82 CYPRESS AVENUE, PARCEL 010-056249

Activity Description:

24CRF570.201(a) Acquisition -PROPERTY ACQUISITION FOR 25% SETASIDE DEVELOPMENT PROJECT NAME: BOULEVARD HOMES



Environmental Assessment:COMPLETEDEnvironmental Reviews:NoneActivity Attributes:NoneActivity Supporting Documents:



440502-010056557-2672 SULLIVANT AVE ACQ-2672 SULLIVANT AVE

Activity Type:	Activity Status:		
Land Banking - Acquisition (NSP Only)	Completed		
Project Number:	Project Title:		
ADF-C	(C)Land Banking; Acquisi	tion &	
Projected Start Date:	Projected End Date:		
12/03/2009	02/03/2010		
Project Draw Block by HUD:	Project Draw Block Date by HUD:		
Not Blocked			
Activity Draw Block by HUD:	Activity Draw Block Date by HUD		
Not Blocked			
Block Drawdown By Grantee:	Total Budget:	\$ 11,751.20	
Not Blocked	Most Impacted and		
National Objective:	Distressed Budget:	\$ 0.00	
LMMI: Low, Moderate and Middle Income National Objective for	Other Funds:	\$ 0.00	
NSP Only	Total Funds:	\$ 11,751.20	

Benefit Report Type:

Area Benefit (Census)

Proposed Beneficiaries	Total	Low	Mod	Low/Mod%
# of Persons	5512	2489	1147	65.97
Proposed Accomplishments	Тс	otal		
# of Singlefamily Units	1			
# of Housing Units	1			
# of Properties	1			
LMI%:				65.97

Proposed budgets for organizations carrying out Activity:

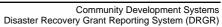
Responsible Organization	Organization Type	Proposed Budget
City of Columbus1	Unknown	\$ 12,500.00

219

Location Description:

2672 SULLIVANT AVENUE, PARCEL 010-056557

Activity Description:





Environmental Assessment:	COMPLETED	
Environmental Reviews:	None	
Activity Attributes:	None	
Activity Supporting Document	s:	No



440502-010056649-992 WILSON AVE ACQ-25% SETASIDE-992 WILSON AVE

Activity Type:	Activity Status:			
Land Banking - Acquisition (NSP Only)	Completed	Completed		
Project Number:	Project Title:			
ADF-C	(C)Land Banking; Acquisi	ition &		
Projected Start Date:	Projected End Date:			
12/14/2009	02/14/2010			
Project Draw Block by HUD:	Project Draw Block Date by HUD:			
Not Blocked				
Activity Draw Block by HUD:	Activity Draw Block Date by HUD			
Not Blocked				
Block Drawdown By Grantee:	Total Budget:	\$ 16,353.80		
Not Blocked	Most Impacted and			
National Objective:	Distressed Budget:	\$ 0.00		
LH25: Funds targeted for housing for households whose incomes	Other Funds:	\$ 0.00		
are at or under 50% Area Median Income.	Total Funds:	\$ 16,353.80		

Benefit Report Type:

Area Benefit (Census)

Proposed Beneficiaries	Total	Low	Mod	Low/Mod%
# of Persons	5377	2815	1122	73.22
Proposed Accomplishments	Тс	otal		
# of Singlefamily Units	1			
# of Housing Units	1			
# of Properties	1			
				70.00
LMI%:				73.22

Proposed budgets for organizations carrying out Activity:

Responsible Organization	Organization Type	Proposed Budget
City of Columbus1	Unknown	\$ 17,000.00

Location Description:

992 WILSON AVENUE, PARCEL #010-056649

Activity Description:

24CRF570.201(a) Acquisition -PROPERTY ACQUISITION FOR 25% SETASIDE DEVELOPMENT PROJECT NAME: WHITTIER LANDING



Environmental Assessment:COMPLETEDEnvironmental Reviews:NoneActivity Attributes:NoneActivity Supporting Documents:



440502-010057316-320 MIDLAND AVE ACQ-25% SETASIDE-320 MIDLAND AVE

Activity Type:	Activity Status:		
Land Banking - Acquisition (NSP Only)	Completed		
Project Number:	Project Title:		
ADF-C	(C)Land Banking; Acquis	ition &	
Projected Start Date:	Projected End Date:		
12/03/2009	02/03/2010		
Project Draw Block by HUD:	Project Draw Block Date by HUD		
Not Blocked			
Activity Draw Block by HUD:	Activity Draw Block Date by HUD		
Not Blocked			
Block Drawdown By Grantee:	Total Budget:	\$ 13,450.00	
Not Blocked	Most Impacted and		
National Objective:	Distressed Budget:	\$ 0.00	
LH25: Funds targeted for housing for households whose incomes	Other Funds:	\$ 0.00	
are at or under 50% Area Median Income.	Total Funds:	\$ 13,450.00	

Benefit Report Type:

Area Benefit (Census)

Proposed Beneficiaries	Total	Low	Mod	Low/Mod%
# of Persons	5512	2489	1147	65.97
Proposed Accomplishments		Total		
# of Singlefamily Units		1		
# of Housing Units		1		
# of Properties		1		
LMI%:				65.97
				05.97

Proposed budgets for organizations carrying out Activity:

Responsible Organization	Organization Type	Proposed Budget
City of Columbus1	Unknown	\$ 13,500.00

Location Description:

320 MIDLAND AVENUE, PARCEL 010-057316

Activity Description:

24CRF570.201(a) Acquisition -PROPERTY ACQUISITION FOR 25% SETASIDE DEVELOPMENT PROJECT NAME: HILLTOP HOMES



Environmental Assessment:COMPLETEDEnvironmental Reviews:NoneActivity Attributes:NoneActivity Supporting Documents:



440502-010057412-865 LEONARD AVE ACQ-865 LEONARD AVE

Activity Type:	Activity Status:		
Land Banking - Acquisition (NSP Only)	Completed		
Project Number:	Project Title:		
ADF-C	(C)Land Banking; Acquisi	tion &	
Projected Start Date:	Projected End Date:		
10/05/2009	12/05/2009		
Project Draw Block by HUD:	Project Draw Block Date by HUD:		
Not Blocked			
Activity Draw Block by HUD:	Activity Draw Block D	ate by HUD:	
Not Blocked			
Block Drawdown By Grantee:	Total Budget:	\$ 12,858.90	
Not Blocked	Most Impacted and		
National Objective:	Distressed Budget:	\$ 0.00	
LMMI: Low, Moderate and Middle Income National Objective for	Other Funds:	\$ 0.00	
NSP Only	Total Funds:	\$ 12,858.90	

Benefit Report Type:

Area Benefit (Census)

Proposed Beneficiaries	Total	Low	Mod	Low/Mod%
# of Persons	2949	2197	576	94.03
Proposed Accomplishments	Тс	otal		
# of Singlefamily Units	1			
# of Housing Units	1			
# of Properties	1			
LMI%:				94.03

Proposed budgets for organizations carrying out Activity:

Responsible Organization	Organization Type	Proposed Budget
City of Columbus1	Unknown	\$ 14,360.00

Location Description:

865 LEONARD AVENUE, PARCEL 010-057412

Activity Description:



Environmental Assessment:	COMPLETED	
Environmental Reviews:	None	
Activity Attributes:	None	
Activity Supporting Document	s:	No



440502-010058459-261-263 HAWKES AVE ACQ-25% SETASIDE-261-63 HAWKES AVE.

Activity Type:	Activity Status:		
Land Banking - Acquisition (NSP Only)	Completed		
Project Number:	Project Title:		
ADF-C	(C)Land Banking; Acquisi	ition &	
Projected Start Date:	Projected End Date:		
07/30/2009	09/30/2009		
Project Draw Block by HUD:	Project Draw Block Date by HUD:		
Not Blocked			
Activity Draw Block by HUD:	Activity Draw Block D	ate by HUD	
Not Blocked			
Block Drawdown By Grantee:	Total Budget:	\$ 9,802.04	
Not Blocked	Most Impacted and		
National Objective:	Distressed Budget:	\$ 0.00	
LH25: Funds targeted for housing for households whose incomes	Other Funds:	\$ 0.00	
are at or under 50% Area Median Income.	Total Funds:	\$ 9,802.04	

Benefit Report Type:

Area Benefit (Census)

Proposed Beneficiaries	Total	Low	Mod	Low/Mod%
# of Persons	6343	3717	1353	79.93
Proposed Accomplishments	Тс	otal		
# of Singlefamily Units	2			
# of Housing Units	2			
# of Properties	1			
LMI%:				79.93

Proposed budgets for organizations carrying out Activity:

Responsible Organization	Organization Type	Proposed Budget
City of Columbus1	Unknown	\$ 9,802.04

Location Description:

261-263 HAWKES AVE

Activity Description:

24CRF570.201(a) Acquisition -PROPERTY ACQUISITION FOR 25% SETASIDE DEVELOPMENT PROJECT NAME: BOULEVARD HOMES



Environmental Assessment:COMPLETEDEnvironmental Reviews:NoneActivity Attributes:NoneActivity Supporting Documents:



Grantee Activity Number:

440502-010059214-1641-1643 MYRTLE AVE

Activity Title:

ACQ-1641-1643 MYRTLE AVE

Activity Type:	Activity Status:		
Land Banking - Acquisition (NSP Only)	Completed		
Project Number:	Project Title:		
ADF-C	(C)Land Banking; Acquisi	tion &	
Projected Start Date:	Projected End Date:		
11/02/2009	01/02/2010		
Project Draw Block by HUD:	Project Draw Block Date by HUD:		
Not Blocked			
Activity Draw Block by HUD:	Activity Draw Block D	ate by HUD:	
Not Blocked			
Block Drawdown By Grantee:	Total Budget:	\$ 20,418.48	
Not Blocked	Most Impacted and		
National Objective:	Distressed Budget:	\$ 0.00	
LMMI: Low, Moderate and Middle Income National Objective for	Other Funds:	\$ 0.00	
NSP Only	Total Funds:	\$ 20,418.48	

Benefit Report Type:

Area Benefit (Census)

Proposed Beneficiaries # of Persons	Total 2532	Low 1396	Mod 543	Low/Mod% 76.58
Proposed Accomplishments # of Singlefamily Units	To 2	tal		
# of Housing Units	2			
# of Properties	1			76.58

Proposed budgets for organizations carrying out Activity:

Responsible Organization	Organization Type	Proposed Budget
City of Columbus1	Unknown	\$ 22,000.00

Location Description:

1641-1643 MYRTLE AVENUE, PARCEL 010-059214

Activity Description:



Environmental Assessment:	COMPLETED	
Environmental Reviews:	None	
Activity Attributes:	None	
Activity Supporting Document	s:	No



440502-010059397-1666 MINNESOTA AVE ACQ-25% SETASIDE-1666 MINNESOTA AVE

Activity Type:	Activity Status:	
Land Banking - Acquisition (NSP Only)	Completed	
Project Number:	Project Title:	
ADF-C	(C)Land Banking; Acquisi	ition &
Projected Start Date:	Projected End Date:	
08/31/2009	10/31/2009	
Project Draw Block by HUD:	Project Draw Block Date by HUD	
Not Blocked		
Activity Draw Block by HUD:	Activity Draw Block D	ate by HUD:
Not Blocked		
Block Drawdown By Grantee:	Total Budget:	\$ 15,305.94
Not Blocked	Most Impacted and	
National Objective:	Distressed Budget:	\$ 0.00
LH25: Funds targeted for housing for households whose incomes	Other Funds:	\$ 0.00
are at or under 50% Area Median Income.	Total Funds:	\$ 15,305.94

Benefit Report Type:

Area Benefit (Census)

Proposed Beneficiaries	Total	Low	Mod	Low/Mod%
# of Persons	2532	1396	543	76.58
Proposed Accomplishments	То	otal		
# of Singlefamily Units	1			
# of Housing Units	1			
# of Properties	1			
LMI%:				76.58

Proposed budgets for organizations carrying out Activity:

Responsible Organization	Organization Type	Proposed Budget
City of Columbus1	Unknown	\$ 16,340.00

Location Description:

1666 MINNESOTA AVENUE

Activity Description:

24CRF570.201(a) Acquisition -

PROPERTY ACQUISITION FOR 25% SETASIDE DEVELOPMENT PROJECT NAME: HABITAT



Environmental Assessment:	COMPLETED	
Environmental Reviews:	None	
Activity Attributes:	None	
Activity Supporting Documents	::	None



440502-010059450-1455 MYRTLE AVE ACQ-25% SETASIDE-1455 MYRTLE AVE

Activity Type:	Activity Status:	
Land Banking - Acquisition (NSP Only)	Completed	
Project Number:	Project Title:	
ADF-C	(C)Land Banking; Acquis	ition &
Projected Start Date:	Projected End Date:	
11/02/2009	01/02/2010	
Project Draw Block by HUD:	Project Draw Block Date by HUD:	
Not Blocked		
Activity Draw Block by HUD:	Activity Draw Block Date by HUI	
Not Blocked		
Block Drawdown By Grantee:	Total Budget:	\$ 13,187.94
Not Blocked	Most Impacted and	
National Objective:	Distressed Budget:	\$ 0.00
LH25: Funds targeted for housing for households whose incomes	Other Funds:	\$ 0.00
are at or under 50% Area Median Income.	Total Funds:	\$ 13,187.94

Benefit Report Type:

Area Benefit (Census)

Proposed Beneficiaries	Total	Low	Mod	Low/Mod%
# of Persons	4077	2015	1123	76.97
Proposed Accomplishments	Тс	otal		
# of Singlefamily Units	1			
# of Housing Units	1			
# of Properties	1			
LMI%:				76.97

Proposed budgets for organizations carrying out Activity:

Responsible Organization	Organization Type	Proposed Budget
City of Columbus1	Unknown	\$ 14,360.00

Location Description:

1455 MYRTLE AVENUE, PARCEL 010-059450

Activity Description:

24CRF570.201(a) Acquisition -PROPERTY ACQUISITION FOR 25% SETASIDE DEVELOPMENT PROJECT NAME: HABITAT



Environmental Assessment:COMPLETEDEnvironmental Reviews:NoneActivity Attributes:NoneActivity Supporting Documents:



Grantee Activity Number:

440502-010059705-1707 MANCHESTER AVE

Activity Title:

ACQ-1707 MANCHESTER AVE

Activity Type:	Activity Status:	
Land Banking - Acquisition (NSP Only)	Completed	
Project Number:	Project Title:	
ADF-C	(C)Land Banking; Acquis	ition &
Projected Start Date:	Projected End Date:	
12/14/2009	02/14/2010	
Project Draw Block by HUD:	Project Draw Block Date by HUD	
Not Blocked		
Activity Draw Block by HUD:	Activity Draw Block D	ate by HUD:
Not Blocked		
Block Drawdown By Grantee:	Total Budget:	\$ 15,679.51
Not Blocked	Most Impacted and	
National Objective:	Distressed Budget:	\$ 0.00
LMMI: Low, Moderate and Middle Income National Objective for	Other Funds:	\$ 0.00
NSP Only	Total Funds:	\$ 15,679.51

Benefit Report Type:

Area Benefit (Census)

Proposed Beneficiaries # of Persons	Total 3401	Low 1202	Mod 980	Low/Mod% 64.16
Proposed Accomplishments # of Singlefamily Units	To 1	tal		
# of Housing Units	1			
# of Properties	1			64.16
LMI%:				64.16

Proposed budgets for organizations carrying out Activity:

Responsible OrganizationOrganization TypeProposed BudgetCity of Columbus1Unknown\$ 16,500.00

Location Description:

1707 MANCHESTER AVENUE, PARCEL #010-059705

Activity Description:



Environmental Assessment:	COMPLETED	
Environmental Reviews:	None	
Activity Attributes:	None	
Activity Supporting Document	s:	No



440502-010059726-1486 BRIARWOOD AVE ACQ-1486 BRIARWOOD AVE

Activity Type:	Activity Status:	
Land Banking - Acquisition (NSP Only)	Completed	
Project Number:	Project Title:	
ADF-C	(C)Land Banking; Acquis	ition &
Projected Start Date:	Projected End Date:	
09/17/2009	11/17/2009	
Project Draw Block by HUD:	Project Draw Block Date by HUD	
Not Blocked		
Activity Draw Block by HUD:	Activity Draw Block Date by HU	
Not Blocked		
Block Drawdown By Grantee:	Total Budget:	\$ 12,808.09
Not Blocked	Most Impacted and	
National Objective:	Distressed Budget:	\$ 0.00
LMMI: Low, Moderate and Middle Income National Objective for	Other Funds:	\$ 0.00
NSP Only	Total Funds:	\$ 12,808.09

Benefit Report Type:

Area Benefit (Census)

Proposed Beneficiaries	Total	Low	Mod	Low/Mod%
# of Persons	4077	2015	1123	76.97
Proposed Accomplishments	То	tal		
# of Singlefamily Units	1			
# of Housing Units	1			
# of Properties	1			
LMI%:				76.97

Proposed budgets for organizations carrying out Activity:

Responsible Organization	Organization Type	Proposed Budget
City of Columbus1	Unknown	\$ 13,500.00

Location Description:

1486 BRIARWOOD AVENUE, PARCEL 010-059726

Activity Description:



Environmental Assessment:	COMPLETED	
Environmental Reviews:	None	
Activity Attributes:	None	
Activity Supporting Document	s:	No



440502-010060660-1414 E 18TH AVE ACQ-1414 E 18TH AVE

Activity Type:	Activity Status:	
Land Banking - Acquisition (NSP Only)	Completed	
Project Number:	Project Title:	
ADF-C	(C)Land Banking; Acquis	ition &
Projected Start Date:	Projected End Date:	
12/03/2009	02/03/2010	
Project Draw Block by HUD:	Project Draw Block D	ate by HUD:
Not Blocked		
Activity Draw Block by HUD:	Activity Draw Block D	ate by HUD:
Not Blocked		
Block Drawdown By Grantee:	Total Budget:	\$ 10,999.19
Not Blocked	Most Impacted and	
National Objective:	Distressed Budget:	\$ 0.00
LMMI: Low, Moderate and Middle Income National Objective for	Other Funds:	\$ 0.00
NSP Only	Total Funds:	\$ 10,999.19

Benefit Report Type:

Area Benefit (Census)

Proposed Beneficiaries	Total	Low	Mod	Low/Mod%
# of Persons	684366	199571	140374	49.67
Proposed Accomplishments	То	tal		
# of Singlefamily Units	1			
# of Housing Units	1			
# of Properties	1			
L				
LMI%:				49.67

Proposed budgets for organizations carrying out Activity:

Responsible Organization	Organization Type	Proposed Budget
City of Columbus1	Unknown	\$ 12,000.00

Location Description:

1414 E. 18TH AVENUE, PARCEL 010-060660

Activity Description:



Environmental Assessment:	COMPLETED	
Environmental Reviews:	None	
Activity Attributes:	None	
Activity Supporting Document	s:	No



440502-010060715-1399 MAYNARD AVE ACQ-1399 MAYNARD AVE

Activity Type:	Activity Status:		
and Banking - Acquisition (NSP Only)	Completed		
Project Number:	Project Title:		
ADF-C	(C)Land Banking; Acquisi	ition &	
Projected Start Date:	Projected End Date:		
10/27/2009	12/27/2009		
Project Draw Block by HUD:	Project Draw Block Date by HUD:		
Not Blocked			
Activity Draw Block by HUD:	Activity Draw Block D	ate by HUD:	
Not Blocked			
Block Drawdown By Grantee:	Total Budget:	\$ 11,448.64	
Not Blocked	Most Impacted and		
National Objective:	Distressed Budget:	\$ 0.00	
MMI: Low, Moderate and Middle Income National Objective for	Other Funds:	\$ 0.00	
NSP Only	Total Funds:	\$ 11,448.64	

Benefit Report Type:

Area Benefit (Census)

Proposed Beneficiaries	Total	Low	Mod	Low/Mod%
# of Persons	3909	2056	1025	78.82
Proposed Accomplishments	То	tal		
# of Singlefamily Units	1			
# of Housing Units	1			
# of Properties	1			
LMI%:				78.82

Proposed budgets for organizations carrying out Activity:

Responsible Organization	Organization Type	Proposed Budget
City of Columbus1	Unknown	\$ 12,380.00

Location Description:

1399 MAYNARD AVENUE, PARCEL 010-060715

Activity Description:

24CRF570.201(a) Acquisition - LAND BANK PROPERTY ACQUISITION

241



Environmental Assessment:	COMPLETED	
Environmental Reviews:	None	
Activity Attributes:	None	
Activity Supporting Document	s:	No



440502-010060722-1551 26TH AVE ACQ-1551 26TH AVE

Activity Type:	Activity Status:			
Land Banking - Acquisition (NSP Only)	Completed			
Project Number:	Project Title:	Project Title:		
ADF-C	(C)Land Banking; Acquisi	ition &		
Projected Start Date:	Projected End Date:			
06/08/2009	08/27/2009			
Project Draw Block by HUD:	Project Draw Block Date by HUD:			
Not Blocked	-	-		
Activity Draw Block by HUD:	Activity Draw Block D	ate by HUD:		
Not Blocked				
Block Drawdown By Grantee:	Total Budget:	\$ 11,511.42		
Not Blocked	Most Impacted and			
National Objective:	Distressed Budget:	\$ 0.00		
LMMI: Low, Moderate and Middle Income National Objective for	Other Funds:	\$ 0.00		
NSP Only	Total Funds:	\$ 11,511.42		

Benefit Report Type:

Area Benefit (Census)

Proposed Beneficiaries	Total	Low	Mod	Low/Mod%
# of Persons	3909	2056	1025	78.82
Proposed Accomplishments	То	tal		
# of Singlefamily Units	1			
# of Housing Units	1			
# of Properties	1			
LMI%:				78.82

Proposed budgets for organizations carrying out Activity:

Responsible Organization	Organization Type	Proposed Budget
City of Columbus1	Unknown	\$ 11,511.42

Location Description:

1551 26TH AVENUE, PARCEL 010-060722

Activity Description:



Environmental Assessment:	COMPLETED	
Environmental Reviews:	None	
Activity Attributes:	None	
Activity Supporting Document	s:	No



440502-010060725-1337 E 18TH AVE ACQ-1337 E 18TH AVE

Activity Type:	Activity Status:			
Land Banking - Acquisition (NSP Only)	Completed	Completed		
Project Number:	Project Title:			
ADF-C	(C)Land Banking; Acquis	tion &		
Projected Start Date:	Projected End Date:			
10/22/2009	12/22/2009			
Project Draw Block by HUD:	Project Draw Block Date by HUD:			
Not Blocked				
Activity Draw Block by HUD:	Activity Draw Block D	ate by HUD:		
Not Blocked				
Block Drawdown By Grantee:	Total Budget:	\$ 8,320.98		
Not Blocked	Most Impacted and			
National Objective:	Distressed Budget:	\$ 0.00		
LMMI: Low, Moderate and Middle Income National Objective for	Other Funds:	\$ 0.00		
NSP Only	Total Funds:	\$ 8,320.98		

Benefit Report Type:

Area Benefit (Census)

Proposed Beneficiaries	Total	Low	Mod	Low/Mod%
# of Persons	3909	2056	1025	78.82
Proposed Accomplishments	Тс	otal		
# of Singlefamily Units	1			
# of Housing Units	1			
# of Properties	1			
LMI%:				78.82

Proposed budgets for organizations carrying out Activity:

Responsible Organization	Organization Type	Proposed Budget
City of Columbus1	Unknown	\$ 8,320.98

Location Description:

1337 E. 18TH AVENUE, PARCEL 010-060725

Activity Description:



Environmental Assessment:	COMPLETED	
Environmental Reviews:	None	
Activity Attributes:	None	
Activity Supporting Document	s:	No



Grantee Activity Number:

440502-010060727-1528-1530 DUXBERRY AVE

Activity Title:

ACQ-1528-1530 DUXBERRY AVE

Activity Type:	Activity Status:		
Land Banking - Acquisition (NSP Only)	Completed		
Project Number:	Project Title:		
ADF-C	(C)Land Banking; Acquis	ition &	
Projected Start Date:	Projected End Date:		
08/31/2009	10/30/2009		
Project Draw Block by HUD:	Project Draw Block Date by HUD:		
Not Blocked			
Activity Draw Block by HUD:	Activity Draw Block D	ate by HUD	
Not Blocked			
Block Drawdown By Grantee:	Total Budget:	\$ 9,402.38	
Not Blocked	Most Impacted and		
National Objective:	Distressed Budget:	\$ 0.00	
LMMI: Low, Moderate and Middle Income National Objective for	Other Funds:	\$ 0.00	
NSP Only	Total Funds:	\$ 9,402.38	

Benefit Report Type:

Area Benefit (Census)

Total 3909	Low 2056	Mod 1025	Low/Mod% 78.82
To 2	tal		
2			
1			78.82
	3909 To 2	3909 2056 Total 2 2	3909 2056 1025 Total 2 2

Proposed budgets for organizations carrying out Activity:

Responsible OrganizationOrganization TypeProposed BudgetCity of Columbus1Unknown\$ 10,500.00

Location Description:

1528-1530 DUXBERRY AVENUE, PARCEL 010-060727

Activity Description:



Environmental Assessment:	COMPLETED	
Environmental Reviews:	None	
Activity Attributes:	None	
Activity Supporting Document	s:	No



440502-010060739-1434 MAYNARD AVE ACQ-1434 MAYNARD AVE

Activity Type:	Activity Status:			
Land Banking - Acquisition (NSP Only)	Completed	Completed		
Project Number:	Project Title:			
ADF-C	(C)Land Banking; Acquis	ition &		
Projected Start Date:	Projected End Date:			
12/14/2009	02/14/2010			
Project Draw Block by HUD:	Project Draw Block Date by HUD:			
Not Blocked				
Activity Draw Block by HUD:	Activity Draw Block Date by HUD			
Not Blocked				
Block Drawdown By Grantee:	Total Budget:	\$ 14,747.78		
Not Blocked	Most Impacted and			
National Objective:	Distressed Budget:	\$ 0.00		
MMI: Low, Moderate and Middle Income National Objective for	Other Funds:	\$ 0.00		
NSP Only	Total Funds:	\$ 14,747.78		

Benefit Report Type:

Area Benefit (Census)

Proposed Beneficiaries	Total	Low	Mod	Low/Mod%
# of Persons	4077	2015	1123	76.97
Proposed Accomplishments	То	tal		
# of Singlefamily Units	1			
# of Housing Units	1			
# of Properties	1			
LMI%:				76.97

Proposed budgets for organizations carrying out Activity:

Responsible Organization	Organization Type	Proposed Budget
City of Columbus1	Unknown	\$ 15,500.00

Location Description:

1434 MAYNARD AVENUE, PARCEL 010-060739

Activity Description:

24CRF570.201(a) Acquisition - LAND BANK PROPERTY ACQUISITION 12/14/09 - SALES CONTRACT ISSUES RESOLVED - PROCEEDING WITH ACQUISITION/FUNDS REQUESTD. 10/14/09 - DID NOT CLOSE ON PROPERTY - UNABLE TO MEET CONDITIONS OF SALES CONTRACT. MAY ATTEMPT TO ACQUIRE AT FUTURE DATE.



Environmental Assessment:	COMPLETED	
Environmental Reviews:	None	
Activity Attributes:	None	
Activity Supporting Document	s:	None



440502-010060895-1569 CORDELL AVE ACQ-1569 CORDELL AVE

Activity Type:	Activity Status:		
Land Banking - Acquisition (NSP Only)	Completed		
Project Number:	Project Title:		
ADF-C	(C)Land Banking; Acquisition &		
Projected Start Date:	Projected End Date:		
11/02/2009	01/02/2010		
Project Draw Block by HUD:	Project Draw Block Date by HUD:		
Not Blocked			
Activity Draw Block by HUD:	Activity Draw Block Date by HUD:		
Not Blocked			
Block Drawdown By Grantee:	Total Budget:	\$ 13,943.05	
Not Blocked	Most Impacted and		
National Objective:	Distressed Budget:	\$ 0.00	
LMMI: Low, Moderate and Middle Income National Objective for	Other Funds:	\$ 0.00	
NSP Only	Total Funds:	\$ 13,943.05	

Benefit Report Type:

Area Benefit (Census)

Proposed Beneficiaries	Total	Low	Mod	Low/Mod%
# of Persons	2532	1396	543	76.58
Proposed Accomplishments	То	tal		
# of Singlefamily Units	1			
# of Housing Units	1			
# of Properties	1			
LMI%:				76.58

Proposed budgets for organizations carrying out Activity:

Responsible Organization	Organization Type	Proposed Budget
City of Columbus1	Unknown	\$ 15,350.00

Location Description:

1569 E. CORDELL AVENUE, PARCEL 010-060895

Activity Description:



Environmental Assessment:	COMPLETED	
Environmental Reviews:	None	
Activity Attributes:	None	
Activity Supporting Document	s:	No



440502-010061039-1407 E 18TH AVE ACQ-1407 E 18TH AVE

Activity Type:	Activity Status:	
Land Banking - Acquisition (NSP Only)	Completed	
Project Number:	Project Title:	
ADF-C	(C)Land Banking; Acquis	ition &
Projected Start Date:	Projected End Date:	
12/03/2009	02/03/2010	
Project Draw Block by HUD:	Project Draw Block D	ate by HUD:
Not Blocked		
Activity Draw Block by HUD:	Activity Draw Block D	ate by HUD:
Not Blocked		
Block Drawdown By Grantee:	Total Budget:	\$ 10,141.63
Not Blocked	Most Impacted and	
National Objective:	Distressed Budget:	\$ 0.00
LMMI: Low, Moderate and Middle Income National Objective for	Other Funds:	\$ 0.00
NSP Only	Total Funds:	\$ 10,141.63

Benefit Report Type:

Area Benefit (Census)

Proposed Beneficiaries	Total	Low	Mod	Low/Mod%
# of Persons	3909	2056	1025	78.82
Proposed Accomplishments	Тс	otal		
# of Singlefamily Units	1			
# of Housing Units	1			
# of Properties	1			
LMI%:				78.82

Proposed budgets for organizations carrying out Activity:

Responsible Organization	Organization Type	Proposed Budget
City of Columbus1	Unknown	\$ 11,000.00

Location Description:

1407 E. 18TH AVENUE, PARCEL 010-061039

Activity Description:



Environmental Assessment:	COMPLETED	
Environmental Reviews:	None	
Activity Attributes:	None	
Activity Supporting Document	s:	No



440502-010061424-1485 BRIARWOOD AVE ACQ-1485 BRIARWOOD AVE

Activity Type:	Activity Status:	
and Banking - Acquisition (NSP Only)	Completed	
Project Number:	Project Title:	
ADF-C	(C)Land Banking; Acquis	ition &
Projected Start Date:	Projected End Date:	
06/18/2009	08/27/2009	
Project Draw Block by HUD:	Project Draw Block D	ate by HUD:
Not Blocked		
Activity Draw Block by HUD:	Activity Draw Block D	ate by HUD
Not Blocked		
Block Drawdown By Grantee:	Total Budget:	\$ 9,879.81
Not Blocked	Most Impacted and	
National Objective:	Distressed Budget:	\$ 0.00
MMI: Low, Moderate and Middle Income National Objective for	Other Funds:	\$ 0.00
NSP Only	Total Funds:	\$ 9,879.81

Benefit Report Type:

Area Benefit (Census)

Proposed Beneficiaries	Total	Low	Mod	Low/Mod%
# of Persons	4077	2015	1123	76.97
Proposed Accomplishments	Тс	otal		
# of Singlefamily Units	1			
# of Housing Units	1			
# of Properties	1			
LMI%:				76.97

Proposed budgets for organizations carrying out Activity:

Responsible Organization	Organization Type	Proposed Budget
City of Columbus1	Unknown	\$ 9,879.81

Location Description:

1485 BRIARWOOD AVENUE, PARCEL 010-061424

Activity Description:



Environmental Assessment:	COMPLETED	
Environmental Reviews:	None	
Activity Attributes:	None	
Activity Supporting Document	s:	No



440502-010062118-822 E. GIBBARD AVE. ACQ-822 E. GIBBARD AVE.

Activity Type:	Activity Status:	
Land Banking - Acquisition (NSP Only)	Completed	
Project Number:	Project Title:	
ADF-C	(C)Land Banking; Acquisi	ition &
Projected Start Date:	Projected End Date:	
07/30/2009	09/30/2009	
Project Draw Block by HUD:	Project Draw Block D	ate by HUD:
Not Blocked		
Activity Draw Block by HUD:	Activity Draw Block D	ate by HUD
Not Blocked		
Block Drawdown By Grantee:	Total Budget:	\$ 5,750.00
Not Blocked	Most Impacted and	
National Objective:	Distressed Budget:	\$ 0.00
LMMI: Low, Moderate and Middle Income National Objective for	Other Funds:	\$ 0.00
NSP Only	Total Funds:	\$ 5,750.00

Benefit Report Type:

Area Benefit (Census)

Proposed Beneficiaries	Total	Low	Mod	Low/Mod%
# of Persons	1782	1088	379	82.32
Proposed Accomplishments	То	tal		
# of Singlefamily Units	1			
# of Housing Units	1			
# of Properties	1			
LMI%:				82.32

Proposed budgets for organizations carrying out Activity:

Responsible Organization	Organization Type	Proposed Budget
City of Columbus1	Unknown	\$ 6,000.00

Location Description:

822 E. GIBBARD AVE.

Activity Description:



Environmental Assessment:	COMPLETED	
Environmental Reviews:	None	
Activity Attributes:	None	
Activity Supporting Document	s:	No



440502-010063642-490-492 LILLEY AVE ACQ-490-492 LILLEY AVE

Activity Type:	Activity Status:		
Land Banking - Acquisition (NSP Only)	Completed		
Project Number:	Project Title:		
ADF-C	(C)Land Banking; Acquisi	ition &	
Projected Start Date:	Projected End Date:		
10/05/2009	12/05/2009		
Project Draw Block by HUD:	Project Draw Block Date by HUD:		
Not Blocked			
Activity Draw Block by HUD:	Activity Draw Block D	ate by HUD:	
Not Blocked			
Block Drawdown By Grantee:	Total Budget:	\$ 11,179.06	
Not Blocked	Most Impacted and		
National Objective:	Distressed Budget:	\$ 0.00	
MMI: Low, Moderate and Middle Income National Objective for	Other Funds:	\$ 0.00	
NSP Only	Total Funds:	\$ 11,179.06	

Benefit Report Type:

Area Benefit (Census)

Proposed Beneficiaries	Total	Low	Mod	Low/Mod%
# of Persons	1930	1182	271	75.28
Proposed Accomplishments	Тс	otal		
# of Singlefamily Units	2			
# of Housing Units	2			
# of Properties	1			
LMI%:				75.28

Proposed budgets for organizations carrying out Activity:

Responsible Organization	Organization Type	Proposed Budget
City of Columbus1	Unknown	\$ 12,875.00

Location Description:

490-492 LILLEY AVENUE, PARCEL 010-063642

Activity Description:



Environmental Assessment:	COMPLETED	
Environmental Reviews:	None	
Activity Attributes:	None	
Activity Supporting Document	s:	No



440502-010063643-494-496 LILLEY AVE ACQ-494-496 LILLEY AVE

Activity Type:	Activity Status:		
and Banking - Acquisition (NSP Only)	Completed		
Project Number:	Project Title:		
ADF-C	(C)Land Banking; Acquisi	tion &	
Projected Start Date:	Projected End Date:		
10/05/2009	12/05/2009		
Project Draw Block by HUD:	Project Draw Block Date by HUD:		
Not Blocked			
Activity Draw Block by HUD:	Activity Draw Block D	ate by HUD:	
Not Blocked			
Block Drawdown By Grantee:	Total Budget:	\$ 11,071.25	
Not Blocked	Most Impacted and		
National Objective:	Distressed Budget:	\$ 0.00	
MMI: Low, Moderate and Middle Income National Objective for	Other Funds:	\$ 0.00	
NSP Only	Total Funds:	\$ 11,071.25	

Benefit Report Type:

Area Benefit (Census)

Proposed Beneficiaries	Total	Low	Mod	Low/Mod%
# of Persons	1930	1182	271	75.28
Proposed Accomplishments	Тс	otal		
# of Singlefamily Units	2			
# of Housing Units	2			
# of Properties	1			
LMI%:				75.28

Proposed budgets for organizations carrying out Activity:

Responsible Organization	Organization Type	Proposed Budget
City of Columbus1	Unknown	\$ 12,875.00

Location Description:

494-496 LILLEY AVENUE, PARCEL 010-063643

Activity Description:



Environmental Assessment:	COMPLETED	
Environmental Reviews:	None	
Activity Attributes:	None	
Activity Supporting Document	s:	No



440502-010065033-1612 E KENMORE RD ACQ-1612 E KENMORE RD

Activity Type:	Activity Status:		
Land Banking - Acquisition (NSP Only)	Completed		
Project Number:	Project Title:		
ADF-C	(C)Land Banking; Acquis	ition &	
Projected Start Date:	Projected End Date:		
12/03/2009	02/03/2010		
Project Draw Block by HUD:	Project Draw Block Date by HUD:		
Not Blocked			
Activity Draw Block by HUD:	Activity Draw Block D	ate by HUD:	
Not Blocked			
Block Drawdown By Grantee:	Total Budget:	\$ 7,956.50	
Not Blocked	Most Impacted and		
National Objective:	Distressed Budget:	\$ 0.00	
LMMI: Low, Moderate and Middle Income National Objective for	Other Funds:	\$ 0.00	
NSP Only	Total Funds:	\$ 7,956.50	

Benefit Report Type:

Area Benefit (Census)

Proposed Beneficiaries	Total	Low	Mod	Low/Mod%
# of Persons	2532	1396	543	76.58
Proposed Accomplishments	То	tal		
# of Singlefamily Units	1			
# of Housing Units	1			
# of Properties	1			
LMI%:				76.58

Proposed budgets for organizations carrying out Activity:

Responsible Organization	Organization Type	Proposed Budget
City of Columbus1	Unknown	\$ 8,420.00

Location Description:

1612 E. KENMORE RD., PARCEL 010-065033

Activity Description:



Environmental Assessment:	COMPLETED	
Environmental Reviews:	None	
Activity Attributes:	None	
Activity Supporting Document	s:	No



440502-010065796-2227 SAFFORD AVE ACQ-25% SETASIDE - 2227 SAFFORD AVE

Activity Type:	Activity Status:	
Land Banking - Acquisition (NSP Only)	Completed	
Project Number:	Project Title:	
ADF-C	(C)Land Banking; Acquisi	tion &
Projected Start Date:	Projected End Date:	
05/21/2009	08/27/2009	
Project Draw Block by HUD:	Project Draw Block D	ate by HUD:
Not Blocked		
Activity Draw Block by HUD:	Activity Draw Block D	ate by HUD:
Not Blocked		
Block Drawdown By Grantee:	Total Budget:	\$ 16,819.50
Not Blocked	Most Impacted and	
National Objective:	Distressed Budget:	\$ 0.00
LH25: Funds targeted for housing for households whose incomes	Other Funds:	\$ 0.00
are at or under 50% Area Median Income.	Total Funds:	\$ 16,819.50

Benefit Report Type:

Area Benefit (Census)

Proposed Beneficiaries	Total	Low	Mod	Low/Mod%
# of Persons	2789	1319	636	70.10
Proposed Accomplishments	Т	otal		
# of Singlefamily Units	1			
# of Housing Units	1			
# of Properties	1			
L MIO/ -				70.4
LMI%:				70.1

Proposed budgets for organizations carrying out Activity:

Responsible Organization	Organization Type	Proposed Budget
City of Columbus1	Unknown	\$ 16,819.50

Location Description:

2227 SAFFORD AVENUE, PARCEL 010-065796

Activity Description:

24CRF570.201(a) Acquisition - PROPERTY ACQUISITION FOR 25% SETASIDE DEVELOPMENT PROJECT NAME: HILLTOP HOMES



Environmental Assessment:	COMPLETED	
Environmental Reviews:	None	
Activity Attributes:	None	
Activity Supporting Document	s:	No



440502-010067343-682 S OGDEN AVE ACQ-25% SETASIDE-682 S OGDEN AVE

Activity Type:	Activity Status:	
Land Banking - Acquisition (NSP Only)	Completed	
Project Number:	Project Title:	
ADF-C	(C)Land Banking; Acquisi	tion &
Projected Start Date:	Projected End Date:	
12/03/2009	02/03/2010	
Project Draw Block by HUD:	Project Draw Block D	ate by HUD:
Not Blocked		
Activity Draw Block by HUD:	Activity Draw Block D	ate by HUD:
Not Blocked		
Block Drawdown By Grantee:	Total Budget:	\$ 12,883.40
Not Blocked	Most Impacted and	
National Objective:	Distressed Budget:	\$ 0.00
LH25: Funds targeted for housing for households whose incomes	Other Funds:	\$ 0.00
are at or under 50% Area Median Income.	Total Funds:	\$ 12,883.40

Benefit Report Type:

Area Benefit (Census)

Proposed Beneficiaries	Total	Low	Mod	Low/Mod%
# of Persons	2888	956	852	62.60
Proposed Accomplishments	То	tal		
# of Singlefamily Units	1			
# of Housing Units	1			
# of Properties	1			
LMI%:				62.6

Proposed budgets for organizations carrying out Activity:

Responsible Organization	Organization Type	Proposed Budget
City of Columbus1	Unknown	\$ 14,500.00

Location Description:

632 S. OGDEN AVENUE, PARCEL 010-067343

Activity Description:

24CRF570.201(a) Acquisition -PROPERTY ACQUISITION FOR 25% SETASIDE DEVELOPMENT PROJECT NAME: HILLTOP HOMES



Environmental Assessment:COMPLETEDEnvironmental Reviews:NoneActivity Attributes:NoneActivity Supporting Documents:



440502-010069207-661 BINNS BLVD ACQ-661 BINNS BLVD

Activity Type:	Activity Status:	
Land Banking - Acquisition (NSP Only)	Completed	
Project Number:	Project Title:	
ADF-C	(C)Land Banking; Acquis	ition &
Projected Start Date:	Projected End Date:	
09/17/2009	11/17/2009	
Project Draw Block by HUD:	Project Draw Block D	ate by HUD:
Not Blocked		
Activity Draw Block by HUD:	Activity Draw Block D	ate by HUD:
Not Blocked		
Block Drawdown By Grantee:	Total Budget:	\$ 38,468.80
Not Blocked	Most Impacted and	
National Objective:	Distressed Budget:	\$ 0.00
LMMI: Low, Moderate and Middle Income National Objective for	Other Funds:	\$ 0.00
NSP Only	Total Funds:	\$ 38,468.80

Benefit Report Type:

Area Benefit (Census)

Proposed Beneficiaries	Total	Low	Mod	Low/Mod%
# of Persons	2888	956	852	62.60
Proposed Accomplishments	То	tal		
# of Singlefamily Units	1			
# of Housing Units	1			
# of Properties	1			
LMI%:				62.6

Proposed budgets for organizations carrying out Activity:

Responsible Organization	Organization Type	Proposed Budget
City of Columbus1	Unknown	\$ 38,506.12

Location Description:

661 BINNS BLVD, PARCEL 010-069207

Activity Description:



Environmental Assessment:	COMPLETED	
Environmental Reviews:	None	
Activity Attributes:	None	
Activity Supporting Document	s:	No



440502-010069489-2501 PARKWOOD AVE ACQ-2501 PARKWOOD AVE

Activity Type:	Activity Status:	
and Banking - Acquisition (NSP Only)	Completed	
Project Number:	Project Title:	
ADF-C	(C)Land Banking; Acquisi	ition &
Projected Start Date:	Projected End Date:	
06/18/2009	08/27/2009	
Project Draw Block by HUD:	Project Draw Block D	ate by HUD:
Not Blocked		
Activity Draw Block by HUD:	Activity Draw Block D	ate by HUD
Not Blocked		
Block Drawdown By Grantee:	Total Budget:	\$ 8,478.10
Not Blocked	Most Impacted and	
National Objective:	Distressed Budget:	\$ 0.00
MMI: Low, Moderate and Middle Income National Objective for	Other Funds:	\$ 0.00
NSP Only	Total Funds:	\$ 8,478.10

Benefit Report Type:

Area Benefit (Census)

Proposed Beneficiaries	Total	Low	Mod	Low/Mod%
# of Persons	3401	1202	980	64.16
Proposed Accomplishments	То	otal		
# of Singlefamily Units	1			
# of Housing Units	1			
# of Properties	1			
LMI%:				64.16

Proposed budgets for organizations carrying out Activity:

Responsible Organization	Organization Type	Proposed Budget
City of Columbus1	Unknown	\$ 8,478.10

Location Description:

2501 PARKWOOD AVENUE, PARCEL 010-069489

Activity Description:





Environmental Assessment:	COMPLETED	
Environmental Reviews:	None	
Activity Attributes:	None	
Activity Supporting Document	s:	No



440502-010070793-1876 E HUDSON AVE ACQ-1876 E HUDSON AVE

Activity Type:	Activity Status:		
Land Banking - Acquisition (NSP Only)	Completed		
Project Number:	Project Title:	Project Title:	
ADF-C	(C)Land Banking; Acquisi	tion &	
Projected Start Date:	Projected End Date:		
11/02/2009	01/02/2010		
Project Draw Block by HUD:	Project Draw Block D	ate by HUD:	
Not Blocked			
Activity Draw Block by HUD:	Activity Draw Block D	ate by HUD:	
Not Blocked			
Block Drawdown By Grantee:	Total Budget:	\$ 11,315.88	
Not Blocked	Most Impacted and		
National Objective:	Distressed Budget:	\$ 0.00	
LMMI: Low, Moderate and Middle Income National Objective for	Other Funds:	\$ 0.00	
NSP Only	Total Funds:	\$ 11,315.88	

Benefit Report Type:

Area Benefit (Census)

Proposed Beneficiaries	Total	Low	Mod	Low/Mod%
# of Persons	2532	1396	543	76.58
Proposed Accomplishments	То	tal		
# of Singlefamily Units	1			
# of Housing Units	1			
# of Properties	1			
LMI%:				76.58

Proposed budgets for organizations carrying out Activity:

Responsible Organization	Organization Type	Proposed Budget
City of Columbus1	Unknown	\$ 12,380.00

Location Description:

1876 E. HUDSON AVENUE, PARCEL 010-070793

Activity Description:



Environmental Assessment:	COMPLETED	
Environmental Reviews:	None	
Activity Attributes:	None	
Activity Supporting Document	s:	No



440502-010070925-1925 GENESSEE AVE ACQ-1925 GENESSEE AVE

Activity Type:	Activity Status:	
and Banking - Acquisition (NSP Only)	Completed	
Project Number:	Project Title:	
ADF-C	(C)Land Banking; Acquisi	tion &
Projected Start Date:	Projected End Date:	
1/02/2009	01/02/2010	
Project Draw Block by HUD:	Project Draw Block Date by HUD:	
lot Blocked		
Activity Draw Block by HUD:	Activity Draw Block D	ate by HUD:
Not Blocked		
Block Drawdown By Grantee:	Total Budget:	\$ 13,297.64
lot Blocked	Most Impacted and	
National Objective:	Distressed Budget:	\$ 0.00
MMI: Low, Moderate and Middle Income National Objective for	Other Funds:	\$ 0.00
NSP Only	Total Funds:	\$ 13,297.64

Benefit Report Type:

Area Benefit (Census)

Proposed Beneficiaries	Total	Low	Mod	Low/Mod%
# of Persons	2532	1396	543	76.58
Proposed Accomplishments	То	tal		
# of Singlefamily Units	1			
# of Housing Units	1			
# of Properties	1			
LMI%:				76.58

Proposed budgets for organizations carrying out Activity:

Responsible Organization	Organization Type	Proposed Budget
City of Columbus1	Unknown	\$ 14,855.00

Location Description:

1925 GENESSEE AVENUE, PARCEL 010-0700925

Activity Description:



Environmental Assessment:	COMPLETED	
Environmental Reviews:	None	
Activity Attributes:	None	
Activity Supporting Document	s:	No



440502-010073330-1217-1223 21ST AVE ACQ-1217-1223 21ST ST

Activity Type:	Activity Status:		
and Banking - Acquisition (NSP Only)	Completed	Completed	
Project Number:	Project Title:		
ADF-C	(C)Land Banking; Acquisi	ition &	
Projected Start Date:	Projected End Date:		
09/08/2009	11/08/2009		
Project Draw Block by HUD:	Project Draw Block Date by HUD:		
lot Blocked			
Activity Draw Block by HUD:	Activity Draw Block D	ate by HUD:	
Not Blocked			
Block Drawdown By Grantee:	Total Budget:	\$ 17,778.90	
Not Blocked	Most Impacted and		
National Objective:	Distressed Budget:	\$ 0.00	
MMI: Low, Moderate and Middle Income National Objective for	Other Funds:	\$ 0.00	
NSP Only	Total Funds:	\$ 17,778.90	

Benefit Report Type:

Area Benefit (Census)

Proposed Beneficiaries	Total	Low	Mod	Low/Mod%
# of Persons	3909	2056	1025	78.82
Proposed Accomplishments	Тс	tal		
# of Singlefamily Units	4			
# of Housing Units	4			
# of Properties	1			
]
LMI%:				78.82

Proposed budgets for organizations carrying out Activity:

Responsible Organization	Organization Type	Proposed Budget
City of Columbus1	Unknown	\$ 17,778.90

Location Description:

1217-1223 21ST AVENUE, PARCEL 010-073330

Activity Description:



Environmental Assessment:	COMPLETED	
Environmental Reviews:	None	
Activity Attributes:	None	
Activity Supporting Document	s:	No



440502-010074517-1238 LORETTA AVE ACQ-1238 LORETTA AVE

Activity Type:	Activity Status:	
Land Banking - Acquisition (NSP Only)	Completed	
Project Number:	Project Title:	
ADF-C	(C)Land Banking; Acquis	ition &
Projected Start Date:	Projected End Date:	
12/03/2009	02/03/2010	
Project Draw Block by HUD:	Project Draw Block D	ate by HUD:
Not Blocked		
Activity Draw Block by HUD:	Activity Draw Block D	ate by HUD:
Not Blocked		
Block Drawdown By Grantee:	Total Budget:	\$ 12,256.76
Not Blocked	Most Impacted and	
National Objective:	Distressed Budget:	\$ 0.00
LMMI: Low, Moderate and Middle Income National Objective for	Other Funds:	\$ 0.00
NSP Only	Total Funds:	\$ 12,256.76

Benefit Report Type:

Area Benefit (Census)

Proposed Beneficiaries	Total	Low	Mod	Low/Mod%
# of Persons	4077	2015	1123	76.97
Proposed Accomplishments	То	tal		
# of Singlefamily Units	1			
# of Housing Units	1			
# of Properties	1			
L NU0/ -				70.07
LMI%:				76.97

Proposed budgets for organizations carrying out Activity:

Responsible Organization	Organization Type	Proposed Budget
City of Columbus1	Unknown	\$ 13,370.00

Location Description:

1238 LORETTA AVE, PARCEL 010-074517

Activity Description:



Environmental Assessment:	COMPLETED	
Environmental Reviews:	None	
Activity Attributes:	None	
Activity Supporting Document	s:	No



440502-010076355-948 E. 18TH AVE ACQ-948 E. 18TH AVE

Activity Type:	Activity Status:	
Land Banking - Acquisition (NSP Only)	Completed	
Project Number:	Project Title:	
ADF-C	(C)Land Banking; Acquis	ition &
Projected Start Date:	Projected End Date:	
09/28/2009	11/28/2009	
Project Draw Block by HUD:	Project Draw Block D	ate by HUD:
Not Blocked		
Activity Draw Block by HUD:	Activity Draw Block D	ate by HUD:
Not Blocked		
Block Drawdown By Grantee:	Total Budget:	\$ 13,914.52
Not Blocked	Most Impacted and	
National Objective:	Distressed Budget:	\$ 0.00
LMMI: Low, Moderate and Middle Income National Objective for	Other Funds:	\$ 0.00
NSP Only	Total Funds:	\$ 13,914.52

Benefit Report Type:

Area Benefit (Census)

Proposed Beneficiaries	Total	Low	Mod	Low/Mod%
# of Persons	2751	1429	617	74.37
Proposed Accomplishments	То	tal		
# of Singlefamily Units	1			
# of Housing Units	1			
# of Properties	1			
LMI%:				74.37

Proposed budgets for organizations carrying out Activity:

Responsible Organization	Organization Type	Proposed Budget
City of Columbus1	Unknown	\$ 13,914.52

Location Description:

948 E. 18TH AVENUE, PARCEL 010-076355

Activity Description:



Environmental Assessment:	COMPLETED	
Environmental Reviews:	None	
Activity Attributes:	None	
Activity Supporting Document	s:	No



440502-010076359-968 E 18TH AVE ACQ-916 E 18TH AVE

Activity Type:	Activity Status:	
Land Banking - Acquisition (NSP Only)	Completed	
Project Number:	Project Title:	
ADF-C	(C)Land Banking; Acquis	ition &
Projected Start Date:	Projected End Date:	
12/03/2009	02/03/2010	
Project Draw Block by HUD:	Project Draw Block D	ate by HUD:
Not Blocked		
Activity Draw Block by HUD:	Activity Draw Block D	ate by HUD
Not Blocked		
Block Drawdown By Grantee:	Total Budget:	\$ 8,848.96
Not Blocked	Most Impacted and	
National Objective:	Distressed Budget:	\$ 0.00
LMMI: Low, Moderate and Middle Income National Objective for	Other Funds:	\$ 0.00
NSP Only	Total Funds:	\$ 8,848.96

Benefit Report Type:

Area Benefit (Census)

Proposed Beneficiaries	Total	Low	Mod	Low/Mod%
# of Persons	2751	1429	617	74.37
Proposed Accomplishments	То	tal		
# of Singlefamily Units	1			
# of Housing Units	1			
# of Properties	1			
LMI%:				74.37

Proposed budgets for organizations carrying out Activity:

Responsible Organization	Organization Type	Proposed Budget
City of Columbus1	Unknown	\$ 10,400.00

Location Description:

968 E. 18TH AVENUE, PARCEL 010-076359

Activity Description:



Environmental Assessment:	COMPLETED	
Environmental Reviews:	None	
Activity Attributes:	None	
Activity Supporting Document	s:	No



440502-010076418-955 E. 18TH AVE ACQ-955 E. 18TH AVE

Activity Type:	Activity Status:			
Land Banking - Acquisition (NSP Only)	Completed			
Project Number:	Project Title:	Project Title:		
ADF-C	(C)Land Banking; Acquis	ition &		
Projected Start Date:	Projected End Date:			
09/14/2009	11/14/2009			
Project Draw Block by HUD:	Project Draw Block Date by HUD:			
Not Blocked				
Activity Draw Block by HUD:	Activity Draw Block Date by HUD:			
Not Blocked				
Block Drawdown By Grantee:	Total Budget:	\$ 13,708.37		
Not Blocked	Most Impacted and			
National Objective:	Distressed Budget:	\$ 0.00		
LMMI: Low, Moderate and Middle Income National Objective for	Other Funds:	\$ 0.00		
NSP Only	Total Funds:	\$ 13,708.37		

Benefit Report Type:

Area Benefit (Census)

Proposed Beneficiaries	Total	Low	Mod	Low/Mod%
# of Persons	2751	1429	617	74.37
Proposed Accomplishments	То	tal		
# of Singlefamily Units	1			
# of Housing Units	1			
# of Properties	1			
LMI%:				74.37

Proposed budgets for organizations carrying out Activity:

Responsible Organization	Organization Type	Proposed Budget
City of Columbus1	Unknown	\$ 14,855.00

Location Description:

955 E. 18TH AVENUE, PARCEL 010-076418

Activity Description:



Environmental Assessment:	COMPLETED	
Environmental Reviews:	None	
Activity Attributes:	None	
Activity Supporting Document	s:	No



440502-010076619-1192 DUXBERRY ACQ-1192 DUXBERRY

Activity Type:	Activity Status:			
Land Banking - Acquisition (NSP Only)	Completed			
Project Number:	Project Title:			
ADF-C	(C)Land Banking; Acquis	(C)Land Banking; Acquisition &		
Projected Start Date:	Projected End Date:			
06/08/2009	08/27/2009			
Project Draw Block by HUD:	Project Draw Block Date by HUD:			
Not Blocked				
Activity Draw Block by HUD:	Activity Draw Block Date by HUD:			
Not Blocked				
Block Drawdown By Grantee:	Total Budget:	\$ 8,339.93		
Not Blocked	Most Impacted and			
National Objective:	Distressed Budget:	\$ 0.00		
LMMI: Low, Moderate and Middle Income National Objective for	Other Funds:	\$ 0.00		
NSP Only	Total Funds:	\$ 8,339.93		

Benefit Report Type:

Area Benefit (Census)

Proposed Beneficiaries	Total	Low	Mod	Low/Mod%
# of Persons	3909	2056	1025	78.82
Proposed Accomplishments	Тс	otal		
# of Singlefamily Units	1			
# of Housing Units	1			
# of Properties	1			
LMI%:				78.82

Proposed budgets for organizations carrying out Activity:

Responsible Organization	Organization Type	Proposed Budget
City of Columbus1	Unknown	\$ 8,339.93

Location Description:

1192 DUXBERRY, PARCEL 010-076619

Activity Description:



Environmental Assessment:	COMPLETED	
Environmental Reviews:	None	
Activity Attributes:	None	
Activity Supporting Document	s:	No



440502-010077049-883 MANSFIELD AVE ACQ-883 MANSFIELD AVE

Activity Type:	Activity Status:		
Land Banking - Acquisition (NSP Only)	Completed		
Project Number:	Project Title:		
ADF-C	(C)Land Banking; Acquis	ition &	
Projected Start Date:	Projected End Date:		
10/13/2009	12/13/2009		
Project Draw Block by HUD:	Project Draw Block Date by HUD:		
Not Blocked			
Activity Draw Block by HUD:	Activity Draw Block D	ate by HUD:	
Not Blocked			
Block Drawdown By Grantee:	Total Budget:	\$ 10,779.29	
Not Blocked	Most Impacted and		
National Objective:	Distressed Budget:	\$ 0.00	
LMMI: Low, Moderate and Middle Income National Objective for	Other Funds:	\$ 0.00	
NSP Only	Total Funds:	\$ 10,779.29	

Benefit Report Type:

Area Benefit (Census)

Proposed Beneficiaries	Total	Low	Mod	Low/Mod%
# of Persons	1782	1088	379	82.32
Proposed Accomplishments	То	tal		
# of Singlefamily Units	1			
# of Housing Units	1			
# of Properties	1			
LMI%:				82.32

Proposed budgets for organizations carrying out Activity:

Responsible Organization	Organization Type	Proposed Budget
City of Columbus1	Unknown	\$ 10,779.29

Location Description:

883 MANSFIELD AVENUE

Activity Description:



Environmental Assessment:	COMPLETED	
Environmental Reviews:	None	
Activity Attributes:	None	
Activity Supporting Document	s:	No



440502-010077147-2410 BANCROFT ST ACQ-2410 BANCROFT ST

Activity Type:	Activity Status:		
Land Banking - Acquisition (NSP Only)	Completed		
Project Number:	Project Title:		
ADF-C	(C)Land Banking; Acquis	tion &	
Projected Start Date:	Projected End Date:		
11/02/2009	01/02/2010		
Project Draw Block by HUD:	Project Draw Block Date by HUD:		
Not Blocked			
Activity Draw Block by HUD:	Activity Draw Block D	ate by HUD:	
Not Blocked			
Block Drawdown By Grantee:	Total Budget:	\$ 12,438.81	
Not Blocked	Most Impacted and		
National Objective:	Distressed Budget:	\$ 0.00	
LMMI: Low, Moderate and Middle Income National Objective for	Other Funds:	\$ 0.00	
NSP Only	Total Funds:	\$ 12,438.81	

Benefit Report Type:

Area Benefit (Census)

Proposed Beneficiaries	Total	Low	Mod	Low/Mod%
# of Persons	2532	1396	543	76.58
Proposed Accomplishments	То	tal		
# of Singlefamily Units	1			
# of Housing Units	1			
# of Properties	1			
LMI%:				76.58

Proposed budgets for organizations carrying out Activity:

Responsible Organization	Organization Type	Proposed Budget
City of Columbus1	Unknown	\$ 13,370.00

Location Description:

2410 BANCROFT STREET, PARCEL 010-077147

Activity Description:



Environmental Assessment:	COMPLETED	
Environmental Reviews:	None	
Activity Attributes:	None	
Activity Supporting Document	s:	No



440502-010079497-1118 25TH AVE ACQ-1118 25TH AVE

Activity Type:	Activity Status:		
Land Banking - Acquisition (NSP Only)	Completed		
Project Number:	Project Title:		
ADF-C	(C)Land Banking; Acquis	tion &	
Projected Start Date:	Projected End Date:		
06/08/2009	08/27/2009		
Project Draw Block by HUD:	Project Draw Block Date by HUD:		
Not Blocked			
Activity Draw Block by HUD:	Activity Draw Block D	ate by HUD:	
Not Blocked			
Block Drawdown By Grantee:	Total Budget:	\$ 10,874.98	
Not Blocked	Most Impacted and		
National Objective:	Distressed Budget:	\$ 0.00	
LMMI: Low, Moderate and Middle Income National Objective for	Other Funds:	\$ 0.00	
NSP Only	Total Funds:	\$ 10,874.98	

Benefit Report Type:

Area Benefit (Census)

Proposed Beneficiaries	Total	Low	Mod	Low/Mod%
# of Persons	3909	2056	1025	78.82
Proposed Accomplishments	То	tal		
# of Singlefamily Units	1			
# of Housing Units	1			
# of Properties	1			
LMI%:				78.82

Proposed budgets for organizations carrying out Activity:

Responsible Organization	Organization Type	Proposed Budget
City of Columbus1	Unknown	\$ 10,874.98

Location Description:

1118 25TH AVENUE, PARCEL 010-079497

Activity Description:



Environmental Assessment:	COMPLETED	
Environmental Reviews:	None	
Activity Attributes:	None	
Activity Supporting Document	s:	No



440502-010079544-1114-1116 E 23RD AVE ACQ-1114-1116 E 23RD AVE

Activity Type:	Activity Status:		
Land Banking - Acquisition (NSP Only)	Completed		
Project Number:	Project Title:		
ADF-C	(C)Land Banking; Acquisi	tion &	
Projected Start Date:	Projected End Date:		
10/05/2009	12/05/2009		
Project Draw Block by HUD:	Project Draw Block Date by HUD:		
Not Blocked			
Activity Draw Block by HUD:	Activity Draw Block D	ate by HUD	
Not Blocked			
Block Drawdown By Grantee:	Total Budget:	\$ 9,032.55	
Not Blocked	Most Impacted and		
National Objective:	Distressed Budget:	\$ 0.00	
LMMI: Low, Moderate and Middle Income National Objective for	Other Funds:	\$ 0.00	
NSP Only	Total Funds:	\$ 9,032.55	

Benefit Report Type:

Area Benefit (Census)

Proposed Beneficiaries	Total	Low	Mod	Low/Mod%
# of Persons	3909	2056	1025	78.82
Proposed Accomplishments	Тс	otal		
# of Singlefamily Units	2			
# of Housing Units	2			
# of Properties	1			
LMI%:				78.82

Proposed budgets for organizations carrying out Activity:

Responsible Organization	Organization Type	Proposed Budget
City of Columbus1	Unknown	\$ 10,400.00

Location Description:

1114-1116 E. 23RD AVENUE, PARCEL 010-079544

Activity Description:



Environmental Assessment:	COMPLETED	
Environmental Reviews:	None	
Activity Attributes:	None	
Activity Supporting Document	s:	No



440502-010080305-1082 SEYMOUR ACQ-25% SETASIDE-1082 SEYMOUR

Activity Type:	Activity Status:		
Land Banking - Acquisition (NSP Only)	Completed		
Project Number:	Project Title:		
ADF-C	(C)Land Banking; Acquisi	ition &	
Projected Start Date:	Projected End Date:		
06/08/2009	08/27/2009		
Project Draw Block by HUD:	Project Draw Block Date by HUD:		
Not Blocked			
Activity Draw Block by HUD:	Activity Draw Block D	ate by HUD	
Not Blocked			
Block Drawdown By Grantee:	Total Budget:	\$ 4,351.84	
Not Blocked	Most Impacted and		
National Objective:	Distressed Budget:	\$ 0.00	
LH25: Funds targeted for housing for households whose incomes	Other Funds:	\$ 0.00	
are at or under 50% Area Median Income.	Total Funds:	\$ 4,351.84	

Benefit Report Type:

Area Benefit (Census)

Proposed Beneficiaries	Total	Low	Mod	Low/Mod%
# of Persons	5377	2815	1122	73.22
Proposed Accomplishments	То	tal		
# of Singlefamily Units	1			
# of Housing Units	1			
# of Properties	1			
LMI%:				73.22

Proposed budgets for organizations carrying out Activity:

Responsible Organization	Organization Type	Proposed Budget
City of Columbus1	Unknown	\$ 4,351.84

Location Description:

1082 SEYMOUR, PARCEL 010-080305

Activity Description:

24CRF570.201(a) Acquisition - PROPERTY ACQUISITION FOR 25% SETASIDE DEVELOPMENT PROJECT NAME: WHITTIER LANDING



Environmental Assessment:	COMPLETED	
Environmental Reviews:	None	
Activity Attributes:	None	
Activity Supporting Document	s:	No



Grantee Activity Number:

440502-010085871-1127-1129 E. 21ST AVE.

Activity Title:

ACQ-1127-1129 E. 21ST AVE.

Activity Type:	Activity Status:		
Land Banking - Acquisition (NSP Only)	Completed		
Project Number:	Project Title:		
ADF-C	(C)Land Banking; Acquis	ition &	
Projected Start Date:	Projected End Date:		
08/13/2009	10/13/2009		
Project Draw Block by HUD:	Project Draw Block Date by HUD:		
Not Blocked			
Activity Draw Block by HUD:	Activity Draw Block D	ate by HUD	
Not Blocked			
Block Drawdown By Grantee:	Total Budget:	\$ 7,265.32	
Not Blocked	Most Impacted and		
National Objective:	Distressed Budget:	\$ 0.00	
LMMI: Low, Moderate and Middle Income National Objective for	Other Funds:	\$ 0.00	
NSP Only	Total Funds:	\$ 7,265.32	

Benefit Report Type:

Area Benefit (Census)

Proposed Beneficiaries # of Persons	Total 3909	Low 2056	Mod 1025	Low/Mod% 78.82
Proposed Accomplishments # of Singlefamily Units	To 2	tal		
# of Housing Units	2			
# of Properties	1			
LMI%:				78.82

Proposed budgets for organizations carrying out Activity:

F

Responsible Organization	Organization Type	Proposed Budget
City of Columbus1	Unknown	\$ 7,265.32

Location Description:

1127-1129 E. 21ST AVE.

Activity Description:



Environmental Assessment:	COMPLETED	
Environmental Reviews:	None	
Activity Attributes:	None	
Activity Supporting Document	s:	No



440502-010098776-1996 JOYCE AVE ACQ-1996 JOYCE AVE

Activity Type:	Activity Status:		
Land Banking - Acquisition (NSP Only)	Completed		
Project Number:	Project Title:		
ADF-C	(C)Land Banking; Acquis	ition &	
Projected Start Date:	Projected End Date:		
12/03/2009	02/03/2010		
Project Draw Block by HUD:	Project Draw Block Date by HUD:		
Not Blocked			
Activity Draw Block by HUD:	Activity Draw Block D	ate by HUD:	
Not Blocked			
Block Drawdown By Grantee:	Total Budget:	\$ 9,450.00	
Not Blocked	Most Impacted and		
National Objective:	Distressed Budget:	\$ 0.00	
LMMI: Low, Moderate and Middle Income National Objective for	Other Funds:	\$ 0.00	
NSP Only	Total Funds:	\$ 9,450.00	

Benefit Report Type:

Area Benefit (Census)

Proposed Beneficiaries	Total	Low	Mod	Low/Mod%
# of Persons	1654	737	339	65.05
Proposed Accomplishments	То	tal		
# of Singlefamily Units	1			
# of Housing Units	1			
# of Properties	1			
LMI%:				65.05

Proposed budgets for organizations carrying out Activity:

Responsible Organization	Organization Type	Proposed Budget
City of Columbus1	Unknown	\$ 9,500.00

Location Description:

1996 JOYCE AVENUE, PARCEL 010-098776

Activity Description:



Environmental Assessment:	COMPLETED	
Environmental Reviews:	None	
Activity Attributes:	None	
Activity Supporting Document	s:	No



440502-010108816-2094 PARKWOOD AVE ACQ-2094 PARKWOOD AVE

Activity Type:	Activity Status:		
Land Banking - Acquisition (NSP Only)	Completed		
Project Number:	Project Title:		
ADF-C	(C)Land Banking; Acquis	ition &	
Projected Start Date:	Projected End Date:		
09/24/2009	11/24/2009		
Project Draw Block by HUD:	Project Draw Block Date by HUD:		
Not Blocked			
Activity Draw Block by HUD:	Activity Draw Block D	ate by HUD:	
Not Blocked			
Block Drawdown By Grantee:	Total Budget:	\$ 10,494.37	
Not Blocked	Most Impacted and		
National Objective:	Distressed Budget:	\$ 0.00	
MMI: Low, Moderate and Middle Income National Objective for	Other Funds:	\$ 0.00	
NSP Only	Total Funds:	\$ 10,494.37	

Benefit Report Type:

Area Benefit (Census)

Proposed Beneficiaries	Total	Low	Mod	Low/Mod%
# of Persons	1654	737	339	65.05
Proposed Accomplishments	То	tal		
# of Singlefamily Units	1			
# of Housing Units	1			
# of Properties	1			
LMI%:				65.05

Proposed budgets for organizations carrying out Activity:

Responsible Organization	Organization Type	Proposed Budget
City of Columbus1	Unknown	\$ 11,550.00

Location Description:

2094 PARKWOOD AVENUE, PARCEL 010-108816

Activity Description:



Environmental Assessment:	COMPLETED	
Environmental Reviews:	None	
Activity Attributes:	None	
Activity Supporting Document	s:	No



440502-010109029-2080 BERRELL AVE ACQ-2080 BERRELL AVE

Activity Type:	Activity Status:		
Land Banking - Acquisition (NSP Only)	Completed		
Project Number:	Project Title:		
ADF-C	(C)Land Banking; Acquis	ition &	
Projected Start Date:	Projected End Date:		
12/03/2009	02/03/2010		
Project Draw Block by HUD:	Project Draw Block Date by HUD:		
Not Blocked			
Activity Draw Block by HUD:	Activity Draw Block D	ate by HUD:	
Not Blocked			
Block Drawdown By Grantee:	Total Budget:	\$ 9,966.34	
Not Blocked	Most Impacted and		
National Objective:	Distressed Budget:	\$ 0.00	
LMMI: Low, Moderate and Middle Income National Objective for	Other Funds:	\$ 0.00	
NSP Only	Total Funds:	\$ 9,966.34	

Benefit Report Type:

Area Benefit (Census)

Proposed Beneficiaries	Total	Low	Mod	Low/Mod%
# of Persons	1654	737	339	65.05
Proposed Accomplishments	То	otal		
# of Singlefamily Units	1			
# of Housing Units	1			
# of Properties	1			
LMI%:				65.05

Proposed budgets for organizations carrying out Activity:

Responsible Organization	Organization Type	Proposed Budget
City of Columbus1	Unknown	\$ 11,000.00

Location Description:

2080 BERRELL AVENUE, PARCEL 010-109029

Activity Description:



Environmental Assessment:	COMPLETED	
Environmental Reviews:	None	
Activity Attributes:	None	
Activity Supporting Document	s:	No



440502-010109171-2119 DANBY DR ACQ-2119 DANBY DR

Activity Type:	Activity Status:		
Land Banking - Acquisition (NSP Only)	Completed		
Project Number:	Project Title:		
ADF-C	(C)Land Banking; Acquisi	ition &	
Projected Start Date:	Projected End Date:		
11/02/2009	01/02/2010		
Project Draw Block by HUD:	Project Draw Block Date by HUD:		
Not Blocked			
Activity Draw Block by HUD:	Activity Draw Block D	ate by HUD:	
Not Blocked			
Block Drawdown By Grantee:	Total Budget:	\$ 15,130.57	
Not Blocked	Most Impacted and		
National Objective:	Distressed Budget:	\$ 0.00	
LMMI: Low, Moderate and Middle Income National Objective for	Other Funds:	\$ 0.00	
NSP Only	Total Funds:	\$ 15,130.57	

Benefit Report Type:

Area Benefit (Census)

Proposed Beneficiaries	Total	Low	Mod	Low/Mod%
# of Persons	1998	1003	503	75.38
Proposed Accomplishments	То	otal		
# of Singlefamily Units	1			
# of Housing Units	1			
# of Properties	1			
LMI%:				75.38

Proposed budgets for organizations carrying out Activity:

Responsible Organization	Organization Type	Proposed Budget
City of Columbus1	Unknown	\$ 16,500.00

Location Description:

2119 DANBY DRIVE, PARCEL 010-109171

Activity Description:



Environmental Assessment:	COMPLETED	
Environmental Reviews:	None	
Activity Attributes:	None	
Activity Supporting Document	s:	No



440502-010132085-2814 FERN AVE ACQ-2814 FERN AVE

Activity Type:	Activity Status:		
Land Banking - Acquisition (NSP Only)	Completed		
Project Number:	Project Title:		
ADF-C	(C)Land Banking; Acquisi	tion &	
Projected Start Date:	Projected End Date:		
09/28/2009	11/28/2009		
Project Draw Block by HUD:	Project Draw Block Date by HUD:		
Not Blocked			
Activity Draw Block by HUD:	Activity Draw Block D	ate by HUD:	
Not Blocked			
Block Drawdown By Grantee:	Total Budget:	\$ 14,284.53	
Not Blocked	Most Impacted and		
National Objective:	Distressed Budget:	\$ 0.00	
LMMI: Low, Moderate and Middle Income National Objective for	Other Funds:	\$ 0.00	
NSP Only	Total Funds:	\$ 14,284.53	

Benefit Report Type:

Area Benefit (Census)

Proposed Beneficiaries	Total	Low	Mod	Low/Mod%
# of Persons	3401	1202	980	64.16
Proposed Accomplishments	Тс	otal		
# of Singlefamily Units	1			
# of Housing Units	1			
# of Properties	1			
LMI%:				64.16

Proposed budgets for organizations carrying out Activity:

Responsible Organization	Organization Type	Proposed Budget
City of Columbus1	Unknown	\$ 14,284.53

Location Description:

2814 FERN AVENUE, PARCEL 010-132085

Activity Description:



Environmental Assessment:	COMPLETED	
Environmental Reviews:	None	
Activity Attributes:	None	
Activity Supporting Document	s:	No



440502-010166984-1827 JERMAIN ACQ-1827 JERMAIN

Activity Type:	Activity Status:		
Land Banking - Acquisition (NSP Only)	Completed		
Project Number:	Project Title:		
ADF-C	(C)Land Banking; Acquis	ition &	
Projected Start Date:	Projected End Date:		
07/06/2009	09/01/2009		
Project Draw Block by HUD:	Project Draw Block Date by HUD:		
Not Blocked			
Activity Draw Block by HUD:	Activity Draw Block D	ate by HUD:	
Not Blocked			
Block Drawdown By Grantee:	Total Budget:	\$ 13,169.19	
lot Blocked	Most Impacted and		
National Objective:	Distressed Budget:	\$ 0.00	
MMI: Low, Moderate and Middle Income National Objective for	Other Funds:	\$ 0.00	
NSP Only	Total Funds:	\$ 13,169.19	

Benefit Report Type:

Area Benefit (Census)

Proposed Beneficiaries	Total	Low	Mod	Low/Mod%
# of Persons	3801	1324	1274	68.35
Proposed Accomplishments	Тс	otal		
# of Singlefamily Units	1			
# of Housing Units	1			
# of Properties	1			
LMI%:				68.35

Proposed budgets for organizations carrying out Activity:

Responsible Organization	Organization Type	Proposed Budget
City of Columbus1	Unknown	\$ 13,169.19

Location Description:

1827 JERMAIN, PARCEL #010-166984

Activity Description:





Environmental Assessment:	COMPLETED	
Environmental Reviews:	None	
Activity Attributes:	None	
Activity Supporting Document	s:	No



440502-2010 LAND BANK ACQUISITION 2010 LAND BANK ACQUISITION

Activity Type:	Activity Status:			
and Banking - Acquisition (NSP Only)	Completed			
Project Number:	Project Title:	Project Title:		
ADF-C	(C)Land Banking; Acquis	ition &		
Projected Start Date:	Projected End Date:			
01/01/2010	07/30/2013			
Project Draw Block by HUD:	Project Draw Block Date by HUD:			
lot Blocked				
ctivity Draw Block by HUD:	Activity Draw Block Date by HUD:			
lot Blocked				
Block Drawdown By Grantee:	Total Budget:	\$ 979,406.93		
lot Blocked	Most Impacted and			
lational Objective:	Distressed Budget:	\$ 0.00		
MMI: Low, Moderate and Middle Income National Objective for	Other Funds:	\$ 0.00		
NSP Only	Total Funds:	\$ 979,406.93		

Benefit Report Type:

Area Benefit (Census)

Proposed Beneficiaries # of Persons	Total 107389	Low 53495	Mod 24259	Low/Mod% 72.40
Proposed Accomplishments	Tot	al		
# of Singlefamily Units	150			
# of Housing Units	150			
# of Properties	100			
LMI%:				72.4

Proposed budgets for organizations carrying out Activity:

Responsible Organization	Organization Type	Proposed Budget
City of Columbus1	Unknown	\$ 1,484,000.00

Location Description:

City of Columbus

Activity Description:

Acquisition of abandoned and/or foreclosed properties for demolition or rehabilitation. Actual number of properties acquired is higher than forecasted originally because of the purchase prices of the properties being much lower than anticipated. Original estimates were \$25,000 per property and the average ended up being around \$14,000 per property.



*The Household Benefit for these properties will be reported as such when the final determination is made for each property (e.g.; redevelopment, rehab, land bank, etc.).

11/15/10 funding increased by \$25,179.75 for 85-87 N. Cypress and 854 Oakwood. These properties had been labeled as meeting the 25% set-aside, but will not be used for the set-aside. Draws were moved from the 25% activity.

Environmental Assessment:	COMPLETED
Environmental Reviews:	None
Activity Attributes:	None

Activity Supporting Documents:





Grantee Activity Number:	440502-2010 PROPERTY ACQUISITIONS-25% LH SET-ASIDE		
Activity Title:	2010-PROPERTY ACQUISITIONS-25%	LH SET-	
	ASIDE		
Activity Type:	Activity Status:		
Land Banking - Acquisition (NSP Only)	Completed		
Project Number:	Project Title:		
ADF-C	(C)Land Banking; Acquisi	tion &	
Projected Start Date:	Projected End Date:		
01/01/2010	07/30/2013		
Project Draw Block by HUD:	Project Draw Block Date by HUD:		
Not Blocked			
Activity Draw Block by HUD:	Activity Draw Block D	ate by HUD:	
Not Blocked			
Block Drawdown By Grantee:	Total Budget:	\$ 426,300.08	
Not Blocked	Most Impacted and		
National Objective:	Distressed Budget:	\$ 0.00	
LH25: Funds targeted for housing for househol	ds whose incomes Other Funds:	\$ 0.00	
are at or under 50% Area Median Income.	Total Funds:	\$ 426,300.08	
Benefit Report Type: Area Benefit (Census)			

Proposed Beneficiaries	Total	Low	Mod	Low/Mod%
# of Persons	46092	21584	11116	70.95
Proposed Accomplishments	г	otal		
# of Singlefamily Units	7	5		
# of Housing Units	7	5		
# of Properties	7	5		
LMI%:				70.95

Proposed budgets for organizations carrying out Activity:

Responsible Organization	Organization Type	Proposed Budget
City of Columbus1	Unknown	\$ 1,484,000.00

Location Description:

CITY OF COLUMBUS - LAND REDEVELOPMENT OFFICE/LAND BANK

Activity Description:



ACQUISITION OF ABANDONED AND/OR FORECLOSED PROPERTIES - PROPERTIES DESIGNATED UNDER 25%LH SET-ASIDE REQUIREMENT. *These properties will not be Area Benefit properties, but will be Household Benefit and will be reported as such when the final determination is made for each property (e.g.; redevelopment, LH 25%, land bank, etc.).

Property Address 2227 Safford Ave. 337 S. Ogden Ave. 1082 Seymour 146 N. Ogden Ave. 323 S. Eureka Ave. 898 S. 22nd St. 42 West Park Ave. 871 Gilbert St. 83 S. Eureka Ave. 210 West Park Ave. 297 West Park Ave. 261-63 Hawkes Ave. 208 S. Princeton Ave. 230 S. Eureka Ave. 817-819 Bellows Ave. 1666 Minnesota Ave. 795 S. Champion Ave. bsp; 720 Siebert St. 147 Belvidere Ave. 961 Oakwood Ave. 280 S. Eureka Ave. 82 Cypress Ave. 847-849 W. Rich St. 287 S. Eureka Ave. 876 Linwood Ave. 571 Siebert St. 871 Wilson Ave. 28-30 Cypress Ave. 134 W. Park Ave. 1455 Myrtle Ave. 388 S. Eureka Ave. 41 Dakota Ave. 939 Wilson Ave. 973 Wilson Ave 1129 E. Colulmbus St. 274 Avondale Ave. 1221-1227 S. 22nd St. 147-149 Dakota Ave. 939 Studer Ave. 320 Midland Ave. 682 S. Ogden Ave. 334 N. Ogden Ave. 992 Wilson Ave. 112 S. Richardson Ave. 102 N. Ogden Ave. 271 S. Highland Ave. 227 Columbian Ave. 109 N. Burgess Ave. 137 S. Richardson Ave. 716 S. Terrace Ave. 361 S. Burgess Ave. 433 S. Burgess Ave. 1354 Minnesota Ave. 312 W. Park Ave. 664 S. Wayne Ave. 62 N. Burgess Ave. 205 N. Powell Ave. 361 S. Richardson Ave. 75 N. Powell Ave. 211 N. Terrace Ave. 289-291 S. Dakota Ave.

Development Project Name Hilltop Homes Hilltop Homes Whittier Landing Hilltop Homes Hilltop Homes Whittier Landing **Boulevard Homes** Whittier Landing Hilltop Homes **Boulevard Homes Boulevard Homes Boulevard Homes Boulevard Homes** Hilltop Homes &a;nbp; Sullivant Homes Habitat Whittier Landing Whittier Landing Hilltop Homes Whittier Landing Habitat **Boulevard Homes Boulevard Homes** Hahitat Whittier Landing Whittier Landing Whittier Landing Sullivant Homes **Boulevard Homes** Habitat Habitat **Boulevard Homes** &ns;nbsp; Whittier Landing Whitte Landing Whittier Landing Boulevard Homes Affordable Housing Trust Sullivant Homes Whittier Landing Hilltop Homes Hilltop Homes Hilltop Homes Whittier Landing Hilltop Homes Habitat **Boulevard Homes** Hilltop Homes Habitat Hilltop Homes Hilltop Homes Hilltop Homes Hilltop Homes **Boulevard Homes**



931 Sullivant Ave.Boulevard Homes253 N. Burgess Ave.Hilltop Homes563 S. Wayne Ave.Hilltop Homes575 S. Eureka Ave.Hilltop Homes785 S. 22nd St.Whittier Landing834 Gilbert St.Whittier Landing11-15-10 funding for 85-87 N. Cypress and 854 Oakwood moved to regular 2010 acquisition activity (\$25,179.75). These 2properties will not be used to meet the 25% set-aside. Draws moved.

Environmental Assessment:	COMPLETED
Environmental Reviews:	None
Activity Attributes:	None

Activity Supporting Documents:





440502-APPRAISALS-LAND BANKING APPRAISALS-LAND BANKING

Activity Type:	Activity Status:	
Land Banking - Acquisition (NSP Only)	Completed	
Project Number:	Project Title:	
ADF-C	(C)Land Banking; Acquisi	tion &
Projected Start Date:	Projected End Date:	
03/01/2009	09/30/2010	
Project Draw Block by HUD:	Project Draw Block Date by HUD:	
lot Blocked		
Activity Draw Block by HUD:	Activity Draw Block Date by HUD	
lot Blocked		
Block Drawdown By Grantee:	Total Budget:	\$ 21,570.00
lot Blocked	Most Impacted and	
National Objective:	Distressed Budget:	\$ 0.00
MMI: Low, Moderate and Middle Income National Objective for	Other Funds:	\$ 0.00
NSP Only	Total Funds:	\$ 21,570.00

Benefit Report Type:

Area Benefit (Census)

Proposed Beneficiaries # of Persons	Total 102012	Low 50680	Mod 23137	Low/Mod% 72.36
Proposed Accomplishments	Tot	al		
# of Singlefamily Units	150			
# of Housing Units	150			
# of Properties	100			
LMI%:				72.36

Proposed budgets for organizations carrying out Activity:

Responsible Organization	Organization Type	Proposed Budget
City of Columbus1	Unknown	\$ 100,000.00

Location Description:

109 N. FRONT ST., CITY ATTORNEY/REAL ESTATE DIVISION

Activity Description:

24CRF570.201(a) Acquisition - LAND BANK PROPERTY ACQUISITIONS RE: APPRAISAL SERVICES FOR POTENTIAL LAND BANK PROPERTY ACQUISITIONS. CITY ATTORNEY/REAL ESTATE DIVISION HAS CONTRACTED WITH THREE APPRAISERS TO PROVIDE THESE SERVICES.

Per NSP requirements, only properties over \$25,000 were required to have appraisals completed. The average



costs of the property acquisitions were around \$14,000, so a large number of properties weren't required to have appraisals.

Environmental Assessment:			
Environmental Reviews:	None		
Activity Attributes:	None		
Activity Supporting Documents	S:	None	



Grantee Activity Number: 440502-HOLDING Activity Title: HOLDING COSTS-

440502-HOLDING COSTS-LAND BANKING HOLDING COSTS-LAND BANKING

Activity Type:	Activity Status:		
Land Banking - Acquisition (NSP Only)	Completed		
Project Number:	Project Title:		
ADF-C	(C)Land Banking; Acquisition &		
Projected Start Date:	Projected End Date:		
03/01/2009	09/30/2010		
Project Draw Block by HUD:	Project Draw Block Date by HUD:		
Not Blocked			
Activity Draw Block by HUD:	Activity Draw Block Date by HUD:		
Not Blocked			
Block Drawdown By Grantee:	Total Budget:	\$ 732,152.60	
Not Blocked	Most Impacted and		
National Objective:	Distressed Budget:	\$ 0.00	
LMMI: Low, Moderate and Middle Income National Objective for	Other Funds:	\$ 0.00	
NSP Only	Total Funds:	\$ 732,152.60	

Benefit Report Type:

Area Benefit (Census)

Proposed Beneficiaries # of Persons	Total 107389	Low 53495	Mod 24259	Low/Mod% 72.40
Proposed Accomplishments # of Singlefamily Units	Tot 150			
# of Housing Units	150			
# of Properties	100			
LMI%:				72.4

Proposed budgets for organizations carrying out Activity:

Responsible Organization	Organization Type	Proposed Budget
City of Columbus1	Unknown	\$ 732,152.60

Location Description:

LAND MANAGEMENT OFFICE, 109 N. FRONT STREET, COLUMBUS OH 43215

Activity Description:

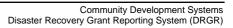
24CRF570.201(a) Acquisition - LAND BANK PROPERTY ACQUISITIONS HOLDING COSTS RELATED TO LAND BANKING PROGRAM - SUPPLIES/MATERIALS, REAL ESTATE TAXES, UTILITY PAYMENTS, (VARIOUS VENDORS) 11/23/12 budget reduced by \$102,612.41 due to Legislation #'s 2378-2012 and 2414-2012. Funds moved to



Housing for projects to close out grant funds. 10/6/16 funds reduced by \$7,876.03, no longer needed.

Environmental Assessment:		
Environmental Reviews:	None	
Activity Attributes:	None	
Activity Supporting Documents:		

Project # / ADF-D / (D)Demolish; Acquisition & Demolition Fund





Grantee Activity Number:

Activity Title:

440502-ASBESTOS TESTING & ABATEMENT-LAND BANKING ASBESTOS TESTING & ABATEMENT - LAND BANK PROGRAM

Activity Type:	Activity Status:		
Land Banking - Acquisition (NSP Only)	Completed		
Project Number:	Project Title:		
ADF-D	(D)Demolish; Acquisition & Demolition		
Projected Start Date:	Projected End Date:		
08/03/2009	12/31/2010		
Project Draw Block by HUD:	Project Draw Block Date by HUD:		
Not Blocked			
Activity Draw Block by HUD:	Activity Draw Block D	ate by HUD:	
Not Blocked			
Block Drawdown By Grantee:	Total Budget:	\$ 401,117.00	
Not Blocked	Most Impacted and		
National Objective:	Distressed Budget:	\$ 0.00	
LMMI: Low, Moderate and Middle Income National Objective for	Other Funds:	\$ 0.00	
NSP Only	Total Funds:	\$ 401,117.00	

Benefit Report Type:

Area Benefit (Census)

Proposed Beneficiaries # of Persons	Total 78365	Low 40275	Mod 17693	Low/Mod% 73.97
Proposed Accomplishments	Tot	tal		
# of Singlefamily Units	30			
# of Housing Units	30			
# of Properties	30			
LMI%:				73.97

Proposed budgets for organizations carrying out Activity:

Responsible Organization	Organization Type	Proposed Budget
City of Columbus1	Unknown	\$ 401,117.00

Location Description:

1201 Hildreth Ave. 1630 Maryland Ave. 815-817 E. Long St. 1072 E. Long St. 103 Woodrow Ave.



1801 Parsons Ave. 1259 N. 5th St. 913 Dupont Ave. 1192 Duxberry Ave. 2455-2457 Cleveland Ave. 983 E. 11th Ave. 1192 Duxberry Ave. 2455-2457 Cleveland Ave. 983 E. 11th Ave. 1399 Gault Ave. 524 Miller Ave. 1178-1180 S. 22nd St. 1178-1180 S. 22nd St. 524 Miller Ave. 1292-1294 N. Fifth St. 1329-1331 N. Sixth St. 803 Alton Ave. 337 S. Ogden Ave. 622 Ashburton Rd. 803 Alton Ave. 337 S. Ogden Ave. 622 Ashburton Rd. 132 S. Princeton Ave. 426 N. Garfield Ave. 132 S. Princeton Ave. 428 N. Garfield 519 Clarendon Ave. 853-855 Seymour Ave. 519 Clarendon Ave. 898 Heyl Ave. 1129 E. Columbus St. 96 S. Warren Ave. 230 S. Eureka Ave. 143 Wilson Ave. 392 Stoddard Ave. 1111-1113 E. 16th Ave. 1469 Cleveland Ave. 2501 Parkwood Ave. 2501 Parkwood Ave. 42 West Park Ave. 847-849 W. Rich St. 972 Cleveland Ave. 1253-1255 N. 5th St. 1253-1255 N. 5th St. 1889 Bucher St. 147-149 S. Dakota Ave. 957 Bellows Ave. 206 N. 20th St. 1305-1307 6th St. 1464 Franklin Ave. 107 S. Princeton Ave. 1455 Myrtle Ave. 822 Gibbard Ave. 939 Wilson Ave. 2337 Atwood Terrace 90 N. Richardson Ave. 806 S. Ohio Ave. 1092 Seymour Ave. 894 Berkeley Ave. 1639-1641 Oak St. 1251 McAllister Ave. 470 Wilson Ave. 739 Miller Ave. 739 Miller Ave. 470 Wilson Ave. 62 N. Burgess Ave.



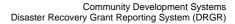
1492 Hamlet St. 2573 Osceola Ave. 2093 Minnesota Ave. 2573 Osceola Ave. 2093 Minnesota Ave. 204 S. Hague Ave. 126-128 S. Cypress Ave. 127 Highland Ave. 2319 N. Hamilton Ave. 619 Lock Ave. 1076 McAllister 323 S. Eureka Ave. 521 N. Ohio Ave. 971 N. Howard St. 93-95 Reeb 1327-29 Mt. Vernon Ave. 1008 Reinhard Ave. 573 Whittier Ave. 146-148 Innis Ave. 291 Innis Ave. 242-244 Barthman Ave. 289-291 Dakota Ave. 2736 Sullivant Ave. 545-547 Berkeley 1099 E. Whittier St. 518 Morrill Ave. 1604 Kohr Pl. 285 N. Sylvan Ave. 1604 Kohr Pl. 2975 E. 11th Ave. 1996 Joyce Ave.

Activity Description:

24CRF570.201(a) Acquisition - LAND BANK PROPERTY ACQUISITIONS RE: ASBESTOS SAMPLING/TESTING/REPORTING SERVICES FOR VAROIUS LAND BANK PROPERTIES. CONTRACTS WITH INSPECTION EXPERTS, INC. and R3, INC. ASBESTOS ABATEMENT - VARIOUS PROPERTIES (SEE QPR REPORTS FOR ADDRESS DETAILS)/VARIOUS CONTRACTORS 11-15-10 Increase funding by \$1100.50 for change orders issued on work in progress and obligated as of 8/31/10. Reduced funding by \$1,183, no longer needed on 10/6/16.

Environmental Assessment:	
Environmental Reviews:	None
Activity Attributes:	None

Activity Supporting Documents:







440502-DEMOLITION - LAND BANKING DEMOLITION-LANDBANKING

Activity Type:	Activity Status:	
Clearance and Demolition	Completed	
Project Number:	Project Title:	
ADF-D	(D)Demolish; Acquisition	& Demolition
Projected Start Date:	Projected End Date:	
07/01/2009	08/10/2010	
Project Draw Block by HUD:	Project Draw Block D	ate by HUD:
Not Blocked		
Activity Draw Block by HUD:	Activity Draw Block D	ate by HUD:
Not Blocked		
Block Drawdown By Grantee:	Total Budget:	\$ 1,074,244.74
Not Blocked	Most Impacted and	
National Objective:	Distressed Budget:	\$ 0.00
MMI: Low, Moderate and Middle Income National Objective for	Other Funds:	\$ 0.00
NSP Only	Total Funds:	\$ 1,074,244.74

Benefit Report Type:

Area Benefit (Census)

Proposed Beneficiaries # of Persons	Total 78365	Low 40275	Mod 17693	Low/Mod% 73.97
Proposed Accomplishments	Т	otal		
# of Singlefamily Units	13	30		
# of Housing Units	13	30		
# of Properties	13	30		
LMI%:				73.97

Proposed budgets for organizations carrying out Activity:

Responsible Organization	Organization Type	Proposed Budget
City of Columbus1	Unknown	\$ 1,074,244.74

Location Description:

519 Clarendon Ave. 853-855 Seymour 147 West Park Ave. 245-247 Cypress Ave. 1201 Hildreth Ave. 1630 Maryland Ave. 815-817 E. Long St.



2455 Cleveland Ave. 1192 Duxberry Ave. 983 E. 11th Ave. 1292-94 N. 5th St. 1329-31 N. 6th St. 803 Alton Ave. 337 Ogden Ave. 622 Ashburton Ave. 132 S. Princeton Ave. 426-428 N. Garfield Ave. 1253-1255 N. 5th St. 972 Cleveland Ave. 806 S. Ohio Ave. 1889 Bucher St. 939 Wilson Ave. 419-21 Lilley Ave. 1464 Franklin Ave. 894 Berkeley Ave. 1639 Oak St. 1251 McAllister Ave. 2131 Watkins Rd. 93-95 Reeb Ave. 1092 Seymour 470 Wilson Ave. 739 Miller Ave. 521 N. Ohio Ave. 1076 McAllister Ave. 1327-1329 Mt. Vernon Ave. 1008 Reinhard Ave. 146-148 Innis Ave. 291 Innis Ave. 493 N. Ohio Ave. 1565 E. 4th Ave. 242-244 Barthman Ave. 545-547 Berkeley Ave. 573 E. Whittier Ave. 878 Lawndale Ave. 518 Morrill Ave. 1099 E. Whittier Ave. 1380-1382 N. 5th Ave. 1072 E. Long St. 1170 Lexington Ave. 1016 E. 17th Ave. 1551 E. 26th Ave. 103 Woodrow Ave. 1801 Parsons Ave. 1259 N. 5th St. 913 Dupont Ave. 1399 Gualt Ave. 524 Miller Ave. 1178-1180 S. 22nd St. 1129 E. Columbus St. 143 Wilson Ave. 392 Stoddard Ave. 230 S. Eureka Ave. 96 S. Warren Ave. 1469 Cleveland Ave. 2501 Parkwood Ave. 1111-1113 E. 16th Ave. 42 West Park Ave. 847-849 W. Rich St. 134 Harris Ave. 90 N. Richardson Ave. 1455 Myrtle Ave. 851-853 E. 2nd Ave. 147-149 S. Dakota Ave.

957 Bellows Ave. 2337 Atwood Terrace 1305-1307 N. 6th St. 822 E. Gibbard Ave. 669 E. 3rd Ave. 204 S. Hague Ave. 127 Highland Ave. 126-128 Cypress Ave. 107 S. Princeton Ave. 62 N. Burgess Ave. 1492 Hamlet St. 323 S. Eureka Ave. 289-291 S. Dakota Ave. 2573 Osceola Ave. 619 Lock Ave. 2319 Hamilton Ave. 711 S. 18th St. 971 N. Howard St. 2736 Sullivant Ave. 285 N. Sylvan Ave, 2975 E. 11th Ave.

Activity Description:

TWO BLANKET CONTRACTS ESTABLISHED FOR \$300,000.00 EACH - FOR DEMOLITION SERVICES. WATSON-SHONEBARGER GENERAL LLC, AND ELYOT LAMONT RANSOM DBA RANSOM DEMOLITION 5/27/10 - ACTIVITY BUDGET INCREASED 11/15/10 Funding increased by \$7649.50 for utility costs which are part of the demo contracts but were not added to DRGR prior to the obligations deadline. 10/6/16 funding decreased by \$6,504.96, no longer needed.

Environmental Assessment:	COMPLETED
Environmental Reviews:	None
Activity Attributes:	None

Activity	Supporting	Documents:
----------	------------	-------------------

None

Project # / ADMIN-ADC / (B,C,D,E); Activity Delivery Costs



Grantee Activity Number: 440501 - Land Bank Staff **Activity Title:** Land Redevelopment Office Activity Type: **Activity Status:** Land Banking - Acquisition (NSP Only) Completed **Project Number: Project Title:** ADMIN-ADC (B,C,D,E); Activity Delivery Costs **Projected Start Date: Projected End Date:** 01/01/2009 03/02/2013

Project Draw Block by HUD:

Not Blocked

Activity Draw Block by HUD:

Not Blocked

Block Drawdown By Grantee: Not Blocked

National Objective:

LMMI: Low, Moderate and Middle Income National Objective for NSP Only $\label{eq:stable}$

Benefit Report Type:

Area Benefit (Census)

Proposed Beneficiaries	Total	Low	Mod	Low/Mod%
# of Persons	103988	52293	23279	72.67
Proposed Accomplishments	Tot	al		
# of Singlefamily Units	150			
# of Housing Units	150			
# of Properties	100			
LMI%:				72.67
LIVII /0.				72.07

Proposed budgets for organizations carrying out Activity:

Responsible Organization	Organization Type	Proposed Budget
City of Columbus1	Unknown	\$ 1,067,703.00

Location Description:

109 N. Front Street Columbus, Ohio 43215

Activity Description:

24CFR570.201(a,b,d): Department of Development Land Redevelopment Office (Land Bank) - Staff will coordinate the acquisition of property with funds provided by NSP and utilize a three-part strategy within the Areas of Greatest Need as described in Maps 3 and 7. The Environmental Blight Abatement staff will assist the Land Redevelopment Office with environmental nuisance abatement activities.

Project Draw Block Date by HUD:

Activity Draw Block Date by HUD:

\$645,051.59

\$645,051.59

\$ 0.00

\$ 0.00

Total Budget:

Other Funds:

Total Funds:

Most Impacted and Distressed Budget:



Environmental Assessment: Environmental Reviews: None Activity Attributes: None Activity Supporting Documents:



440505 - Housing ADC Housing Activity Delivery Costs

Activity Type:	Activity Status:	
Rehabilitation/reconstruction of residential structures	Under Way	
Project Number:	Project Title:	
ADMIN-ADC	(B,C,D,E); Activity Deliver	ry Costs
Projected Start Date:	Projected End Date:	
12/31/2008	12/30/2018	
Project Draw Block by HUD:	Project Draw Block D	ate by HUD:
Not Blocked		
Activity Draw Block by HUD:	Activity Draw Block D	ate by HUD:
lot Blocked		
Block Drawdown By Grantee:	Total Budget:	\$ 1,209,241.10
lot Blocked	Most Impacted and	,
lational Objective:	Distressed Budget:	\$ 0.00
MMI: Low, Moderate and Middle Income National Objective for	Other Funds:	\$ 0.00
NSP Only	Total Funds:	\$ 1,209,241.10

Benefit Report Type:

Direct (Households)

Proposed Beneficiaries	Total	Low	Mod	Low/Mod%
# Owner Households	200	80	120	100.00
# of Households	200	80	120	100.00
Proposed Accomplishments	Тс	otal		
# of Singlefamily Units	20	0		
# of Housing Units	20	0		

Proposed budgets for organizations carrying out Activity:

Responsible Organization	Organization Type	Proposed Budget
City of Columbus2	Local Government	\$ 1,209,241.10

Location Description:

50 W Gay St. Columbus, OH 43215

Activity Description:

Department of Development Housing Division - Staff will be developing financing mechanisms, processing applications and financing for housing development. Staff will also be providing construction management services to housing projects. A market analysis is being conducted through contracted services to determine



what housing activities should be implemented in specific geographic areas within the identified Areas of Greatest Need. Moved \$7,002.06 from the available balance of Program Income in Project Admin P&A 12/21/16. Moved \$43,195.14 from Project NSF-HO-E from available Program Income in that project to Admin ADC project to increase this Activity.

Environmental Assessment:	EXEMPT
Environmental Reviews:	None
Activity Attributes:	None
Activity Supporting Documents	s:





440505 - Housing Staff Housing Staff

Activity Type:	Activity Status:	
Administration	Completed	
Project Number:	Project Title:	
ADMIN-ADC	(B,C,D,E); Activity Delive	ry Costs
Projected Start Date:	Projected End Date:	
01/01/2009	03/02/2013	
Project Draw Block by HUD:	Project Draw Block Date by HUD:	
Not Blocked		
Activity Draw Block by HUD:	Activity Draw Block D	ate by HUD:
Not Blocked		
Block Drawdown By Grantee:	Total Budget:	\$ 0.00
Not Blocked	Most Impacted and	
National Objective:	Distressed Budget:	\$ 0.00
Not Applicable (for Planning/Administration or Unprogrammed	Other Funds:	\$ 0.00
Funds only)	Total Funds:	\$ 0.00

Benefit Report Type:

NA

Proposed budgets for organizations carrying out Activity:

Responsible Organization	Organization Type	Proposed Budget
City of Columbus1	Unknown	\$ 0.00

Location Description:

50 W. Gay Street Columbus, Ohio 43215

Activity Description:

24CFR570.201(a,b,c,d,e,i,n); ...202; ...204: Department of Development Housing Division - Staff will be developing financing mechanisms, processing applications and financing for housing development. Staff will also be providing construction management services to housing projects. A market analysis is being conducted through contracted services to determine what housing activities should be implemented in specific geographic areas within the identified Areas of Greatest Need.

Environmental Assessment:	
Environmental Reviews:	None
Activity Attributes:	None



Environmental Reviews: None

Activity Supporting Documents:





Grantee Activity Number:499049 - Environmental Nuisance StaffActivity Title:Environmental Nuisance Staffing				
Activity Type:	Activity Status:			
Land Banking - Acquisition (NSP Only)	Completed			
Project Number:	Project Title:			
ADMIN-ADC	(B,C,D,E); Activity Deliver	(B,C,D,E); Activity Delivery Costs		
Projected Start Date:	Projected End Date:	Projected End Date:		
01/01/2009	03/02/2013	03/02/2013		
Project Draw Block by HUD:	Project Draw Block D	Project Draw Block Date by HUD:		
Not Blocked				
Activity Draw Block by HUD:	Activity Draw Block D	ate by HUD:		
Not Blocked				
Block Drawdown By Grantee:	Total Budget:	\$ 198,099.68		
Not Blocked	Most Impacted and			
National Objective:	Distressed Budget:	\$ 0.00		
LMMI: Low, Moderate and Middle Income Na	tional Objective for Other Funds:	\$ 0.00		
NSP Only	Total Funds:	\$ 198,099.68		

Benefit Report Type:

Area Benefit (Census)

Proposed Beneficiaries # of Persons	Total 107389	Low 53495	Mod 24259	Low/Mod% 72.40
Proposed Accomplishments	Tot			
# of Singlefamily Units	150			
# of Housing Units	150			
# of Properties	100			
LMI%:				72.4

Proposed budgets for organizations carrying out Activity:

Responsible Organization	Organization Type	Proposed Budget
City of Columbus1	Unknown	\$ 456,210.00

Location Description:

747 Carolyn Avenue Columbus, Ohio 43224

Activity Description:

24CFR570.201(a,b,d): Staff will assist the Land Redevelopment Office with environmental nuisance abatement activities.



Environmental Assessment:		
Environmental Reviews:	None	
Activity Attributes:	None	
Activity Supporting Documents	:	None

Project # / ADMIN-P&A / 10% Planning & Admin Cap



440500 - Fiscal Office Development Fiscal Office

Activity Type:	Activity Status:		
Administration	Under Way		
Project Number:	Project Title:		
ADMIN-P&A	10% Planning & Admin C	ар	
Projected Start Date:	Projected End Date:		
01/01/2009	12/31/2018		
Project Draw Block by HUD:	Project Draw Block Date by HUD:		
Not Blocked	-	-	
Activity Draw Block by HUD:	Activity Draw Block D	ate by HUD:	
Not Blocked			
Block Drawdown By Grantee:	Total Budget:	\$ 217,035.94	
Not Blocked	Most Impacted and	÷ ,	
National Objective:	Distressed Budget:	\$ 0.00	
Not Applicable (for Planning/Administration or Unprogrammed	Other Funds:	\$ 0.00	
Funds only)	Total Funds:	\$ 217,035.94	

Benefit Report Type:

NA

Proposed budgets for organizations carrying out Activity:

Responsible Organization	Organization Type	Proposed Budget
City of Columbus1	Unknown	\$ 217,035.94

Location Description:

50 W. Gay Street Columbus, Ohio 43215

Activity Description:

24CFR570.205,206: Department of Development Fiscal Office - The staff of the Development Fiscal Office will assist in the administration of the Neighborhood Stabilization Program in a variety of financial and regulatory areas. Activities will include financial management, and data entry in the DRGR (HUD¿s reporting system). Reduced remaining balance to move to Housing ADC 12/20/16.

Environmental Assessment:		
Environmental Reviews:	None	
Activity Attributes:	None	
Activity Supporting Documents	3:	None





440507-NSF Contracts NSF Contracts

None

Activity Type:	Activity Status:		
Planning	Completed		
Project Number:	Project Title:		
ADMIN-P&A	10% Planning & Admin Cap		
Projected Start Date:	Projected End Date:		
01/01/2009	03/02/2013		
Project Draw Block by HUD:	Project Draw Block Date by HUD:		
Not Blocked			
Activity Draw Block by HUD:	Activity Draw Block D	Date by HUD:	
Not Blocked			
Block Drawdown By Grantee:	Total Budget:	\$ 110,773.59	
Not Blocked	Most Impacted and		
National Objective:	Distressed Budget:	\$ 0.00	
Not Applicable (for Planning/Administration or Unprogrammed	Other Funds:	\$ 0.00	
Funds only)	Total Funds:	\$ 110,773.59	

Benefit Report Type:

Area Benefit (Census)

Proposed Beneficiaries	Total	Low	Mod	Low/Mod%
# of Persons	107389	53495	24259	72.40
LMI%:				72.4

Proposed budgets for organizations carrying out Activity:

Responsible Organization	Organization Type	Proposed Budget
City of Columbus1	Unknown	\$ 110,773.59

Location Description:





50 W. Gay Street Columbus, OH 43215

Activity Description:

24CFR570.205,206: Market study contract for planning purposes. Training and Travel related to program planning. 11-15-10 funding increased by \$750 for 2 contracts which were posted in the City's accounting system by the deadline, but were not added to DRGR by 8/31/10. 10/6/16 funds reduced by \$332.57, no longer needed.

Environmental Assessment:Environmental Reviews:NoneActivity Attributes:None

Activity Supporting Documents:





450500 - Finance Staff Finance and Management Staff

Activity Type:	Activity Status:		
Administration	Completed		
Project Number:	Project Title:		
ADMIN-P&A	10% Planning & Admin C	ар	
Projected Start Date:	Projected End Date:		
01/01/2009	03/02/2013		
Project Draw Block by HUD:	Project Draw Block Date by HUD:		
Not Blocked	-	-	
Activity Draw Block by HUD:	Activity Draw Block D	ate by HUD:	
Not Blocked			
Block Drawdown By Grantee:	Total Budget:	\$ 405,988.44	
Not Blocked	Most Impacted and	+,	
National Objective:	Distressed Budget:	\$ 0.00	
Not Applicable (for Planning/Administration or Unprogrammed	Other Funds:	\$ 0.00	
Funds only)	Total Funds:	\$ 405,988.44	

Benefit Report Type:

NA

Proposed budgets for organizations carrying out Activity:

Responsible Organization	Organization Type	Proposed Budget
City of Columbus1	Unknown	\$ 405,988.44

Location Description:

90 W. Broad Street Columbus, Ohio 43215

Activity Description:

24CFR570.205,206: Department of Finance and Management, Grants Management - The Grants Management staff will assist in the administration of the Neighborhood Stabilization Program in a variety of financial and regulatory areas. Activities will include financial management, program monitoring, technical assistance, regulatory compliance, completion of required environmental reviews, Ioan servicing, prevailing wage compliance, project eligibility issues and the preparation of required federal reports. Major Components: Staff salaries, Advertising (publication of public notices), and Loan servicing costs (AmeriNational contract). Reduced funding by \$37.07 10/6/16, no longer needed.

En	viro	nme	ental Reviews:	None

Activity Attributes: None

Environmental Assessment:



Environmental Reviews: None

Activity Supporting Documents:





450500-Finance Staff Contracts Finance and Mgt. Staff

Activity Type:	Activity Status:			
Administration	Under Way			
Project Number:	Project Title:			
ADMIN-P&A	10% Planning & Admin C	10% Planning & Admin Cap		
Projected Start Date:	Projected End Date:			
12/31/2008	12/30/2018			
Project Draw Block by HUD:	Project Draw Block Date by HUD:			
lot Blocked				
Activity Draw Block by HUD:	Activity Draw Block D	ate by HUD:		
lot Blocked				
Block Drawdown By Grantee:	Total Budget:	\$ 13,742.40		
lot Blocked	Most Impacted and			
National Objective:	Distressed Budget:	\$ 0.00		
Not Applicable (for Planning/Administration or Unprogrammed	Other Funds:	\$ 0.00		
Funds only)	Total Funds:	\$ 13,742.40		

Benefit Report Type:

NA

Proposed budgets for organizations carrying out Activity:

Responsible Organization City of Columbus2		Organization Type Local Government	Proposed Budget \$ 13,742.40
Location Description: City Hall			
Activity Description: Loan servicing contract for NSP1 pro	pjects managed by Finance.		
Environmental Assessment:	EXEMPT		
Environmental Reviews:	None		
Activity Attributes:	None		
Activity Supporting Document	s: None		



Project # /

NSF-HO-E / (E)Redevelop; NSF-Homeownership

Grantee Activity Number: Activity Title:

440506-CDFAP 930 CARPENTER CDFAP 930 CARPENTER

Activity Type:	Activity Status:		
Rehabilitation/reconstruction of residential structures	Completed		
Project Number:	Project Title:		
NSF-HO-E	(E)Redevelop; NSF-Homeownership		
Projected Start Date:	Projected End Date:		
07/29/2014	12/31/2014		
Project Draw Block by HUD:	Project Draw Block Date by HUD:		
Not Blocked			
Activity Draw Block by HUD:	Activity Draw Block Da	te by HUD:	
Not Blocked			
Block Drawdown By Grantee:	Total Budget:	\$ 115,021.00	
Not Blocked	Most Impacted and		
National Objective:	Distressed Budget:	\$ 0.00	
LMMI: Low, Moderate and Middle Income National Objective for	Other Funds:	\$ 0.00	
NSP Only	Total Funds:	\$ 115,021.00	

Benefit Report Type:

Direct (Households)

Proposed Beneficiaries	Total	Low	Mod	Low/Mod%
# Owner Households	1		1	100.00
# of Households	1		1	100.00
Proposed Accomplishments		Total		
# of Singlefamily Units		1		
# of Housing Units		1		

Proposed budgets for organizations carrying out Activity:

Responsible Organization

City of Columbus2

Location Description:

930-32 CARPENTER COLS, OH 43206

Activity Description:

Organization Type	Proposed Budget
Local Government	\$ 115,021.00



Rehab to AWARE standards for sale to homeowners at or below 120% AMI.

Environmental Assessment:	COMPLETED		
Environmental Reviews:	None		
Activity Attributes:	None		
Activity Supporting Documents:		None	



440506-CHP 1304 LEE CHP 1304 LEE

Activity Type:	Activity Status:			
Rehabilitation/reconstruction of residential structures	Completed			
Project Number:	Project Title:	Project Title:		
NSF-HO-E	(E)Redevelop; NSF-Hom	(E)Redevelop; NSF-Homeownership		
Projected Start Date:	Projected End Date:			
12/19/2012	03/01/2013			
Project Draw Block by HUD:	Project Draw Block Date by HUD:			
Not Blocked				
Activity Draw Block by HUD:	Activity Draw Block D	ate by HUD:		
Not Blocked				
Block Drawdown By Grantee:	Total Budget:	\$ 225,137.69		
Not Blocked	Most Impacted and			
National Objective:	Distressed Budget:	\$ 0.00		
LMMI: Low, Moderate and Middle Income National Objective for	Other Funds:	\$ 0.00		
NSP Only	Total Funds:	\$ 225,137.69		

Benefit Report Type:

Direct (Households)

Proposed Beneficiaries	Total	Low	Mod	Low/Mod%
# Owner Households	1		1	100.00
# of Households	1		1	100.00
Proposed Accomplishments	Тс	otal		
# of Singlefamily Units	1			
# of Housing Units	1			

Proposed budgets for organizations carrying out Activity:

Responsible Organization	Organization Type	Proposed Budget
City of Columbus2	Local Government	\$ 225,137.69

Location Description:

1304 Lee Ave Columbus, OH 43219

Activity Description:

New build to AWARE standards for sale to a homebuyer at or below 120% AMI.



Environmental Assessment:	COMPLETED	
Environmental Reviews:	None	
Activity Attributes:	None	
Activity Supporting Document	s:	No



440506-CHP 1309 SAMPSON CHP 1309 SAMPSON

Activity Type:	Activity Status:	
Construction of new housing	Completed	
Project Number:	Project Title:	
NSF-HO-E	(E)Redevelop; NSF-Hom	eownership
Projected Start Date:	Projected End Date:	
09/25/2016	12/30/2017	
Project Draw Block by HUD:	Project Draw Block Date by HUD:	
Not Blocked		
Activity Draw Block by HUD:	Activity Draw Block D	Date by HUD:
Not Blocked		
Block Drawdown By Grantee:	Total Budget:	\$ 85,414.27
Not Blocked	Most Impacted and	
National Objective:	Distressed Budget:	\$ 0.00
LMMI: Low, Moderate and Middle Income National Objective for	Other Funds:	\$ 0.00
NSP Only	Total Funds:	\$ 85,414.27

Benefit Report Type:

Direct (Households)

Proposed Beneficiaries	Total	Low	Mod	Low/Mod%
# Owner Households	1		1	100.00
# of Households	1		1	100.00
Proposed Accomplishments		Total		
# of Singlefamily Units		1		
# of Housing Units		1		

Proposed budgets for organizations carrying out Activity:

Responsible Organization	Organization Type	Proposed Budget
City of Columbus2	Local Government	\$ 85,414.27

Location Description:

1309 SAMPSON COL, OH 43219

Activity Description:

New build to AWARE standards for sale to a homebuyer at or below 120% AMI.



Environmental Assessment:	COMPLETED	
Environmental Reviews:	None	
Activity Attributes:	None	
Activity Supporting Document	s:	No



440506-CHP 1312 LEE CHP 1312 LEE

Activity Type:	Activity Status:			
Construction of new housing	Under Way			
Project Number:	Project Title:			
NSF-HO-E	(E)Redevelop; NSF-Hom	(E)Redevelop; NSF-Homeownership		
Projected Start Date:	Projected End Date:			
09/26/2016	12/31/2018			
Project Draw Block by HUD:	Project Draw Block Date by HUD:			
Not Blocked				
Activity Draw Block by HUD:	Activity Draw Block Date by HUD:			
Not Blocked				
Block Drawdown By Grantee:	Total Budget:	\$ 84,326.00		
Not Blocked	Most Impacted and			
National Objective:	Distressed Budget:	\$ 0.00		
LMMI: Low, Moderate and Middle Income National Objective for	Other Funds:	\$ 0.00		
NSP Only	Total Funds:	\$ 84,326.00		

Benefit Report Type:

Direct (Households)

Proposed Beneficiaries	Total	Low	Mod	Low/Mod%
# Owner Households	1		1	100.00
# of Households	1		1	100.00
Proposed Accomplishments	Тс	otal		
# of Singlefamily Units	1			
# of Housing Units	1			

Proposed budgets for organizations carrying out Activity:

Responsible Organization	Organization Type	Proposed Budget
City of Columbus2	Local Government	\$ 84,326.00

Location Description:

1312 LEE AVE COLUMBUS, OH 43219

Activity Description:

New build to AWARE standards for sale to a homebuyer at or below 120% AMI.





Environmental Assessment:	COMPLETED	
Environmental Reviews:	None	
Activity Attributes:	None	
Activity Supporting Document	s:	No



440506-CHP 1333 SIGSBEE **CHP 1333 SIGSBEE**

Activity Type:	Activity Status:		
Construction of new housing	Completed		
Project Number:	Project Title:		
NSF-HO-E	(E)Redevelop; NSF-Hom	eownership	
Projected Start Date:	Projected End Date:		
09/26/2016	12/31/2017		
Project Draw Block by HUD:	Project Draw Block Date by HUD:		
Not Blocked			
Activity Draw Block by HUD:	Activity Draw Block D	ate by HUD:	
Not Blocked			
Block Drawdown By Grantee:	Total Budget:	\$ 40,967.83	
Not Blocked	Most Impacted and		
National Objective:	Distressed Budget:	\$ 0.00	
LMMI: Low, Moderate and Middle Income National Objective for	Other Funds:	\$ 0.00	
NSP Only	Total Funds:	\$ 40,967.83	

Benefit Report Type:

Direct (Households)

Proposed Beneficiaries	Total	Low	Mod	Low/Mod%
# Owner Households	1		1	100.00
# of Households	1		1	100.00
Proposed Accomplishments	Тс	otal		
# of Singlefamily Units	1			
# of Housing Units	1			

Proposed budgets for organizations carrying out Activity:

Responsible Organization	Organization Type	Proposed Budget
City of Columbus2	Local Government	\$ 40,967.83

Location Description:

1333 SIGSBEE COL, OH 43219

Activity Description:

New build to AWARE standards for sale to a homebuyer at or below 120% AMI.

Organization Type	Proposed Budget
Local Government	\$ 40,967.83



Environmental Assessment:	COMPLETED	
Environmental Reviews:	None	
Activity Attributes:	None	
Activity Supporting Document	s:	No



440506-CHP 1347 SIGSBEE CHP 1347 SIGSBEE

Activity Type:	Activity Status:	
Construction of new housing	Under Way	
Project Number:	Project Title:	
NSF-HO-E	(E)Redevelop; NSF-Hom	eownership
Projected Start Date:	Projected End Date:	
09/26/2016	12/31/2018	
Project Draw Block by HUD:	Project Draw Block Date by HUD:	
Not Blocked		
Activity Draw Block by HUD:	Activity Draw Block Date by HUI	
Not Blocked		
Block Drawdown By Grantee:	Total Budget:	\$ 93,582.00
Not Blocked	Most Impacted and	
National Objective:	Distressed Budget:	\$ 0.00
LMMI: Low, Moderate and Middle Income National Objective for	Other Funds:	\$ 0.00
NSP Only	Total Funds:	\$ 93,582.00

Benefit Report Type:

Direct (Households)

Proposed Beneficiaries	Total	Low	Mod	Low/Mod%
# Owner Households	1		1	100.00
# of Households	1		1	100.00
Proposed Accomplishments	Тс	otal		
# of Singlefamily Units	1			
# of Housing Units	1			

Proposed budgets for organizations carrying out Activity:

Responsible Organization	Organization Type	Proposed Budget
City of Columbus2	Local Government	\$ 93,582.00

Location Description:

1347 SIGSBEE COL, OH 43219

Activity Description:

New build to AWARE standards for sale to a homebuyer at or below 120% AMI.



Environmental Assessment:	COMPLETED	
Environmental Reviews:	None	
Activity Attributes:	None	
Activity Supporting Document	s:	No



440506-CHP 1352 Lee CHP 1352 Lee

Activity Type:	Activity Status:			
Rehabilitation/reconstruction of residential structures	Completed			
Project Number:	Project Title:			
NSF-HO-E	(E)Redevelop; NSF-Hom	(E)Redevelop; NSF-Homeownership		
Projected Start Date:	Projected End Date:			
12/19/2012	12/31/2013			
Project Draw Block by HUD:	Project Draw Block Date by HUD:			
Not Blocked				
Activity Draw Block by HUD:	Activity Draw Block D	ate by HUD:		
Not Blocked				
Block Drawdown By Grantee:	Total Budget:	\$ 173,437.00		
Not Blocked	Most Impacted and			
National Objective:	Distressed Budget:	\$ 0.00		
LMMI: Low, Moderate and Middle Income National Objective for	Other Funds:	\$ 0.00		
NSP Only	Total Funds:	\$ 173,437.00		

Benefit Report Type:

Direct (Households)

Proposed Beneficiaries	Total	Low	Mod	Low/Mod%
# Owner Households	1		1	100.00
# of Households	1		1	100.00
Proposed Accomplishments	Т	otal		
# of Singlefamily Units	1			
# of Housing Units	1			

Proposed budgets for organizations carrying out Activity:

Responsible Organization	Organization Type	Proposed Budget
City of Columbus2	Local Government	\$ 173,437.00

Location Description:

1352 Lee Ave Columbus, OH 43219

Activity Description:

New build to AWARE Standards for sale to homebuyer at or below 120% AMI.



Environmental Assessment:	COMPLETED	
Environmental Reviews:	None	
Activity Attributes:	None	
Activity Supporting Document	s:	No



440506-CHP 153 N 20th CHP 153 N 20th

Activity Type:	Activity Status:			
Rehabilitation/reconstruction of residential structures	Completed	Completed		
Project Number:	Project Title:			
NSF-HO-E	(E)Redevelop; NSF-Hom	(E)Redevelop; NSF-Homeownership		
Projected Start Date:	Projected End Date:			
02/01/2013	05/01/2013			
Project Draw Block by HUD:	Project Draw Block Date by HUD:			
Not Blocked				
Activity Draw Block by HUD:	Activity Draw Block Date by HUD:			
Not Blocked				
Block Drawdown By Grantee:	Total Budget:	\$ 231,542.52		
Not Blocked	Most Impacted and			
National Objective:	Distressed Budget:	\$ 0.00		
LMMI: Low, Moderate and Middle Income National Objective for	Other Funds:	\$ 0.00		
NSP Only	Total Funds:	\$ 231,542.52		

Benefit Report Type:

Direct (Households)

Proposed Beneficiaries	Total	Low	Mod	Low/Mod%
# Owner Households	1		1	100.00
# of Households	1		1	100.00
Proposed Accomplishments	Тс	otal		
# of Singlefamily Units	1			
# of Housing Units	1			

Proposed budgets for organizations carrying out Activity:

Responsible Organization	Organization Type	Proposed Budget
City of Columbus2	Local Government	\$ 231,542.52

Location Description:

153 N. 20th Columbus, OH 43203

Activity Description:

New build to AWARE Standards for sale to a homebuyer at or below 120% AMI.



Environmental Assessment:	COMPLETED	
Environmental Reviews:	None	
Activity Attributes:	None	
Activity Supporting Document	s:	No



440506-CHP 157 N 20th CHP 157 N 20th

Activity Type:	Activity Status:	
Rehabilitation/reconstruction of residential structures	Completed	
Project Number:	Project Title:	
NSF-HO-E	(E)Redevelop; NSF-Hom	eownership
Projected Start Date:	Projected End Date:	
02/01/2013	05/01/2013	
Project Draw Block by HUD:	Project Draw Block D	ate by HUD:
Not Blocked		
Activity Draw Block by HUD:	Activity Draw Block D	ate by HUD:
Not Blocked		
Block Drawdown By Grantee:	Total Budget:	\$ 91,561.14
Not Blocked	Most Impacted and	
National Objective:	Distressed Budget:	\$ 0.00
LMMI: Low, Moderate and Middle Income National Objective for	Other Funds:	\$ 0.00
NSP Only	Total Funds:	\$ 91,561.14

Benefit Report Type:

Direct (Households)

Proposed Beneficiaries	Total	Low	Mod	Low/Mod%
# Owner Households	1		1	100.00
# of Households	1		1	100.00
Proposed Accomplishments	г	Total		
# of Singlefamily Units	1			
# of Housing Units	1			

Proposed budgets for organizations carrying out Activity:

Responsible Organization	Organization Type	Proposed Budget
City of Columbus2	Local Government	\$ 91,561.14

Location Description:

157 N. 20th Columbus, OH 43203 Added amendment for \$41,561.14 from NSP1 Program Income.

Activity Description:

New build to AWARE Standards for sale to a homebuyer at or below 120% AMI.



Environmental Assessment:	COMPLETED	
Environmental Reviews:	None	
Activity Attributes:	None	
Activity Supporting Document	s:	No



440506-CHP 1585 E 12TH CHP 1585 E 12TH

Activity Type:	Activity Status:	
Construction of new housing	Completed	
Project Number:	Project Title:	
NSF-HO-E	(E)Redevelop; NSF-Hom	eownership
Projected Start Date:	Projected End Date:	
09/26/2016	12/31/2018	
Project Draw Block by HUD:	Project Draw Block D	ate by HUD:
Not Blocked		
Activity Draw Block by HUD:	Activity Draw Block D	ate by HUD:
Not Blocked		
Block Drawdown By Grantee:	Total Budget:	\$ 90,818.00
Not Blocked	Most Impacted and	
National Objective:	Distressed Budget:	\$ 0.00
LMMI: Low, Moderate and Middle Income National Objective for	Other Funds:	\$ 0.00
NSP Only	Total Funds:	\$ 90,818.00

Benefit Report Type:

Direct (Households)

Proposed Beneficiaries	Total	Low	Mod	Low/Mod%
# Owner Households	1		1	100.00
# of Households	1		1	100.00
Proposed Accomplishments	Тс	otal		
# of Singlefamily Units	1			
# of Housing Units	1			

Proposed budgets for organizations carrying out Activity:

Responsible Organization	Organization Type	Proposed Budget
City of Columbus2	Local Government	\$ 90,818.00

Location Description:

1585 E 12TH COLUMBUS, OH 43219

Activity Description:

New build to AWARE standards for sale to a homebuyer at or below 120% AMI.

Local Government	\$ 90,818.00



Environmental Assessment:	COMPLETED	
Environmental Reviews:	None	
Activity Attributes:	None	

Activity Supporting Documents:





440506-CHP 173 N 20th CHP 173 N 20th

Activity Type:	Activity Status:			
Rehabilitation/reconstruction of residential structures	Completed	Completed		
Project Number:	Project Title:	Project Title:		
NSF-HO-E	(E)Redevelop; NSF-Home	eownership		
Projected Start Date:	Projected End Date:	Projected End Date:		
02/01/2013	05/01/2013			
Project Draw Block by HUD:	Project Draw Block Date by HUD:			
Not Blocked				
Activity Draw Block by HUD:	Activity Draw Block D	ate by HUD:		
Not Blocked				
Block Drawdown By Grantee:	Total Budget:	\$ 156,857.41		
Not Blocked	Most Impacted and			
National Objective:	Distressed Budget:	\$ 0.00		
LMMI: Low, Moderate and Middle Income National Objective for	Other Funds:	\$ 0.00		
NSP Only	Total Funds:	\$ 156,857.41		

Benefit Report Type:

Direct (Households)

Proposed Beneficiaries	Total	Low	Mod	Low/Mod%
# Owner Households	1		1	100.00
# of Households	1		1	100.00
Proposed Accomplishments	Тс	otal		
# of Singlefamily Units	1			
# of Housing Units	1			

Proposed budgets for organizations carrying out Activity:

Responsible Organization	Organization Type	Proposed Budget
City of Columbus2	Local Government	\$ 50,000.00

Location Description:

173 N 20th Columbus, OH 43203

Activity Description:

New build to AWARE Standards for sale to a homebuyer at or below 120% AMI.



Environmental Assessment:	COMPLETED		
Environmental Reviews:	None		
Activity Attributes:	None		
Activity Supporting Document	s:	No	

Community Development Systems Disaster Recovery Grant Reporting System (DRGR)



440506-CHP 206 N 20th CHP 206 N 20TH

Activity Type:	Activity Status:		
Rehabilitation/reconstruction of residential structures	Completed		
Project Number:	Project Title:		
NSF-HO-E	(E)Redevelop; NSF-Homeownership		
Projected Start Date:	Projected End Date:		
02/26/2015	12/31/2015		
Project Draw Block by HUD:	Project Draw Block Date by HUD:		
Not Blocked			
Activity Draw Block by HUD:	Activity Draw Block Date by HUD:		
Not Blocked			
Block Drawdown By Grantee:	Total Budget:	\$ 69,952.92	
Not Blocked	Most Impacted and	+,	
National Objective:	Distressed Budget:	\$ 0.00	
LMMI: Low, Moderate and Middle Income National Objective for	Other Funds:	\$ 0.00	
NSP Only	Total Funds:	\$ 69,952.92	

Benefit Report Type:

Direct (Households)

Proposed Beneficiaries	Total	Low	Mod	Low/Mod%
# Owner Households	1			0.00
# of Households	1			0.00
Proposed Accomplishments	Т	otal		
# of Singlefamily Units	1			
# of Housing Units	1			

Proposed budgets for organizations carrying out Activity:

Responsible Organization

City of Columbus2

Location Description:

206 N 20TH

Activity Description:

Partial funding for full development of residential housing.

Organization Type	Proposed Budget
Local Government	\$ 69,952.92



Environmental Assessment:	COMPLETED		
Environmental Reviews:	None		
Activity Attributes:	None		
Activity Supporting Document	s:	No	

Community Development Systems Disaster Recovery Grant Reporting System (DRGR)



Grantee Activity Number:

440506-COLUMBUS COMPACT-Lease Purchase

Activity Title:

COLUMBUS COMPACT

Activity Type:	Activity Status:			
Rehabilitation/reconstruction of residential structures	Completed	•		
Project Number:	Project Title:			
NSF-HO-E	(E)Redevelop; NSF-Hom	eownership		
Projected Start Date:	Projected End Date:			
11/19/2009	05/30/2013	05/30/2013		
Project Draw Block by HUD:	Project Draw Block Date by HUD:			
Not Blocked				
Activity Draw Block by HUD:	Activity Draw Block Date by HUD:			
Not Blocked				
Block Drawdown By Grantee:	Total Budget:	\$ 323,210.85		
Not Blocked	Most Impacted and			
National Objective:	Distressed Budget:	\$ 0.00		
LMMI: Low, Moderate and Middle Income National Objective for	Other Funds:	\$ 0.00		
NSP Only	Total Funds:	\$ 323,210.85		

Direct (Households)

Proposed Beneficiaries	Total	Low	Mod	Low/Mod%
# Owner Households	2			0.00
# of Households	2			0.00
Proposed Accomplishments	Тс	otal		
# of Singlefamily Units	2			
# of Housing Units	2			
# of Properties	2			

Proposed budgets for organizations carrying out Activity:

Responsible Organization

City of Columbus1

Location Description:

379-381 Ohio Ave

Activity Description:

Organization Type	Proposed Budget
Unknown	\$ 323,210.85



2 properties converted to Lease Purchases based on attached memo description.

Environmental A	Assessment:	COMPLETED
Environmental I	Reviews:	None
Activity Attribut	es:	None
Activity Supporting Documents:		
Document	S45C-11305211256	0.pdf





440506-FDA 136 Dakota FDA 136 Dakota

Activity Type:	Activity Status:		
Rehabilitation/reconstruction of residential structures	Completed		
Project Number:	Project Title:		
NSF-HO-E	(E)Redevelop; NSF-Homeownership		
Projected Start Date:	Projected End Date:		
06/06/2014	12/31/2014		
Project Draw Block by HUD:	Project Draw Block D	ate by HUD:	
Not Blocked			
Activity Draw Block by HUD:	Activity Draw Block D	Date by HUD:	
Not Blocked			
Block Drawdown By Grantee:	Total Budget:	\$ 34,561.87	
Not Blocked	Most Impacted and		
National Objective:	Distressed Budget:	\$ 0.00	
LMMI: Low, Moderate and Middle Income National Objective for	Other Funds:	\$ 0.00	
NSP Only	Total Funds:	\$ 34,561.87	

Benefit Report Type:

Direct (Households)

Proposed Beneficiaries	Total	Low	Mod	Low/Mod%
# Owner Households	1		1	100.00
# of Households	1		1	100.00
Proposed Accomplishments		Total		
# of Singlefamily Units		1		
# of Housing Units		1		

Proposed budgets for organizations carrying out Activity:

Responsible	Organization
recoponiciono	organization

City of Columbus2

Location Description:

136 Dakota Cols, OH 43222

Activity Description:

New construction of residential property to Aware standards.

Organization Type	Proposed Budget
Local Government	\$ 1,000.00



Environmental Assessment:	COMPLETED	
Environmental Reviews:	None	
Activity Attributes:	None	
Activity Supporting Document	s:	No

Community Development Systems Disaster Recovery Grant Reporting System (DRGR)



440506-FDA 140 W Park FDA 140 W Park

Activity Type:	Activity Status:		
Rehabilitation/reconstruction of residential structures	Completed		
Project Number:	Project Title:		
NSF-HO-E	(E)Redevelop; NSF-Homeownership		
Projected Start Date:	Projected End Date:		
06/06/2014	12/31/2014		
Project Draw Block by HUD:	Project Draw Block Date by HUD:		
Not Blocked			
Activity Draw Block by HUD:	Activity Draw Block D	ate by HUD:	
Not Blocked			
Block Drawdown By Grantee:	Total Budget:	\$ 1,000.00	
Not Blocked	Most Impacted and		
National Objective:	Distressed Budget:	\$ 0.00	
LMMI: Low, Moderate and Middle Income National Objective for	Other Funds:	\$ 0.00	
NSP Only	Total Funds:	\$ 1,000.00	

Benefit Report Type:

Direct (Households)

Proposed Beneficiaries	Total	Low	Mod	Low/Mod%
# Owner Households	1		1	100.00
# of Households	1		1	100.00
Proposed Accomplishments		Total		
# of Singlefamily Units		1		
# of Housing Units		1		

Proposed budgets for organizations carrying out Activity:

Responsible Organization

City of Columbus2

Location Description:

140 W Park Cols, OH 43222

Activity Description:

New construction of residential property to Aware standards.

Organization Type	Proposed Budget
Local Government	\$ 1,000.00



Environmental Assessment:	COMPLETED	
Environmental Reviews:	None	
Activity Attributes:	None	
Activity Supporting Document	s:	No

Community Development Systems Disaster Recovery Grant Reporting System (DRGR)



440506-FDA 145 CYPRESS FDA 145 CYPRESS

Activity Type:	Activity Status:		
Rehabilitation/reconstruction of residential structures	Completed		
Project Number:	Project Title:		
NSF-HO-E	(E)Redevelop; NSF-Homeownership		
Projected Start Date:	Projected End Date:		
05/06/2016	12/31/2016		
Project Draw Block by HUD:	Project Draw Block D	ate by HUD:	
Not Blocked			
Activity Draw Block by HUD:	Activity Draw Block D	ate by HUD:	
Not Blocked			
Block Drawdown By Grantee:	Total Budget:	\$ 233,936.35	
Not Blocked	Most Impacted and		
National Objective:	Distressed Budget:	\$ 0.00	
LMMI: Low, Moderate and Middle Income National Objective for	Other Funds:	\$ 0.00	
NSP Only	Total Funds:	\$ 233,936.35	

Benefit Report Type:

Direct (Households)

Proposed Beneficiaries	Total	Low	Mod	Low/Mod%
# Owner Households	1			0.00
# of Households	1			0.00
Proposed Accomplishments	Тс	otal		
# of Singlefamily Units	1			
# of Housing Units	1			

Proposed budgets for organizations carrying out Activity:

Responsible Organization	Res	ponsible	• Organization	
--------------------------	-----	----------	----------------	--

City of Columbus2

Location Description:

145 S CYPRESS COLUMBUS, OH 43222

Activity Description:

Single family residential new construction.

Organization Type	Proposed Budget
Local Government	\$ 233,936.35



Environmental Assessment:	COMPLETED	
Environmental Reviews:	None	
Activity Attributes:	None	
Activity Supporting Document	s:	No

Community Development Systems Disaster Recovery Grant Reporting System (DRGR)



440506-FDA 149 CYPRESS FDA 149 CYPRESS

Activity Type:	Activity Status:	
Rehabilitation/reconstruction of residential structures	Completed	
Project Number:	Project Title:	
NSF-HO-E	(E)Redevelop; NSF-Home	ownership
Projected Start Date:	Projected End Date:	
05/05/2016	12/30/2017	
Project Draw Block by HUD:	Project Draw Block Da	ate by HUD:
Not Blocked		
Activity Draw Block by HUD:	Activity Draw Block Da	ate by HUD:
Not Blocked		
Block Drawdown By Grantee:	Total Budget:	\$ 0.00
Not Blocked	Most Impacted and	
National Objective:	Distressed Budget:	\$ 0.00
LMMI: Low, Moderate and Middle Income National Objective for	Other Funds:	\$ 0.00
NSP Only	Total Funds:	\$ 0.00

Benefit Report Type:

Direct (Households)

Proposed Beneficiaries	Total	Low	Mod	Low/Mod%
# Owner Households	1			0.00
# of Households	1			0.00
Proposed Accomplishments	I	Fotal		
# of Singlefamily Units	1	l		
# of Housing Units	1	I		

Proposed budgets for organizations carrying out Activity:

Responsible Organization	Organization Type	Proposed Budget
City of Columbus2	Local Government	\$ 0.00

Location Description:

149 S CYPRESS COLUMBUS, OH 43222

Activity Description:

SINGLE FAMILY RESIDENTIAL NEW CONSTRUCTION



Environmental Assessment:	COMPLETED	
Environmental Reviews:	None	
Activity Attributes:	None	
Activity Supporting Document	s:	No

Community Development Systems Disaster Recovery Grant Reporting System (DRGR)



440506-FDA 158 W Park FDA 158 W Park

Activity Type:	Activity Status:		
Rehabilitation/reconstruction of residential structures	Completed		
Project Number:	Project Title:		
NSF-HO-E	(E)Redevelop; NSF-Homeownership		
Projected Start Date:	Projected End Date:		
06/06/2014	12/31/2014		
Project Draw Block by HUD:	Project Draw Block D	ate by HUD:	
Not Blocked			
Activity Draw Block by HUD:	Activity Draw Block	Date by HUD:	
Not Blocked			
Block Drawdown By Grantee:	Total Budget:	\$ 49,956.49	
Not Blocked	Most Impacted and	. ,	
National Objective:	Distressed Budget:	\$ 0.00	
LMMI: Low, Moderate and Middle Income National Objective for	Other Funds:	\$ 0.00	
NSP Only	Total Funds:	\$ 49,956.49	

Benefit Report Type:

Direct (Households)

Proposed Beneficiaries	Total	Low	Mod	Low/Mod%
# Owner Households	1		1	100.00
# of Households	1		1	100.00
Proposed Accomplishments		Total		
# of Singlefamily Units		1		
# of Housing Units		1		

Proposed budgets for organizations carrying out Activity:

Responsible	Organization
Responsible	organization

City of Columbus2

Location Description:

158 W Park Cols, OH 43222

Activity Description:

New construction of residential to Aware standards.

Organization Type	Proposed Budget
Local Government	\$ 1,000.00



Environmental Assessment:	COMPLETED	
Environmental Reviews:	None	
Activity Attributes:	None	

Activity Supporting Documents:





440506-FDA-36 Martin FDA-36 Martin

Activity Type:	Activity Status:			
Rehabilitation/reconstruction of residential structures	Completed			
Project Number:	Project Title:			
NSF-HO-E	(E)Redevelop; NSF-Home	(E)Redevelop; NSF-Homeownership		
Projected Start Date:	Projected End Date:			
12/20/2012	03/29/2013			
Project Draw Block by HUD:	Project Draw Block Date by HUD:			
Not Blocked				
Activity Draw Block by HUD:	Activity Draw Block D	ate by HUD:		
Not Blocked				
Block Drawdown By Grantee:	Total Budget:	\$ 207,000.00		
Not Blocked	Most Impacted and			
National Objective:	Distressed Budget:	\$ 0.00		
LMMI: Low, Moderate and Middle Income National Objective for	Other Funds:	\$ 0.00		
NSP Only	Total Funds:	\$ 207,000.00		

Benefit Report Type:

Direct (Households)

Proposed Beneficiaries	Total	Low	Mod	Low/Mod%
# Owner Households	1		1	100.00
# of Households	1		1	100.00
Proposed Accomplishments	т	otal		
# of Singlefamily Units	1			
# of Housing Units	1			

Proposed budgets for organizations carrying out Activity:

Responsible Organization	Organization Type	Proposed Budget
City of Columbus2	Local Government	\$ 39,700.00

Location Description:

36 Martin Ave Columbus, OH 43222

Activity Description:

Pre and Full Development expenses for the demolition and reconstruction of a property being marketed for homeownership in the Franklinton neighborhood.



Environmental Assessment:	COMPLETED	
Environmental Reviews:	None	
Activity Attributes:	None	
Activity Supporting Document	s:	No

Community Development Systems Disaster Recovery Grant Reporting System (DRGR)



4410-440506-CCC-CONDO PROJECTS NPSI/CCC/MAINMCALLISTER/09

Activity Type:	Activity Status:		
Rehabilitation/reconstruction of residential structures	Completed		
Project Number:	Project Title:		
NSF-HO-E	(E)Redevelop; NSF-Home	eownership	
Projected Start Date:	Projected End Date:		
1/11/2010	02/28/2010		
Project Draw Block by HUD:	Project Draw Block Date by HUD:		
lot Blocked			
Activity Draw Block by HUD:	Activity Draw Block D	ate by HUD:	
lot Blocked			
Block Drawdown By Grantee:	Total Budget:	\$ 3,420.00	
lot Blocked	Most Impacted and		
lational Objective:	Distressed Budget:	\$ 0.00	
MMI: Low, Moderate and Middle Income National Objective for	Other Funds:	\$ 0.00	
NSP Only	Total Funds:	\$ 3,420.00	

Benefit Report Type:

Direct (Households)

Proposed Beneficiaries	Total	Low	Mod	Low/Mod%
# Owner Households	8			0.00
# of Households	8			0.00
Proposed Accomplishments		Total		
# of Singlefamily Units		8		
# of Housing Units		8		
# of Properties		4		

Proposed budgets for organizations carrying out Activity:

Responsible Organization	Organization Type	Proposed Budget
City of Columbus1	Unknown	\$ 3,420.00

Location Description:

1023-25 , 1037-39, 1041-43, 1047-49 MAIN ST, COLUMBUS, OHIO 43205

Activity Description:

This project originally consisted of four duplexes which are being redeveloped in a historically accurate and energy efficient manner to be used as condominiums or lease/purchase opportunities. The project has been



reduced to the funds disbursed on Pre Development expenses for 2 properties that didn't move forward 1080-82 & 1089 Mcallister. 2 separate Activity's have been set up for Lease Purchase and Rental for this project per the attached memo.

Environmental	Assessment:			
Environmental	Reviews:	None		
Activity Attribut	tes:	None		
Activity Supporting Documents:				
Document	S45C-11305310	8530.pdf		

Community Development Systems Disaster Recovery Grant Reporting System (DRGR)



4410-440506-CDFAP CDFAP

Activity Type:	Activity Status:		
Rehabilitation/reconstruction of residential structures	Completed		
Project Number:	Project Title:		
NSF-HO-E	(E)Redevelop; NSF-Hom	eownership	
Projected Start Date:	Projected End Date:		
11/19/2009	11/19/2010		
Project Draw Block by HUD:	Project Draw Block Date by HUD:		
Not Blocked	-	-	
Activity Draw Block by HUD:	Activity Draw Block D	ate by HUD:	
Not Blocked			
Block Drawdown By Grantee:	Total Budget:	\$ 2,531,721.32	
Not Blocked	Most Impacted and		
National Objective:	Distressed Budget:	\$ 0.00	
LMMI: Low, Moderate and Middle Income National Objective for	Other Funds:	\$ 0.00	
NSP Only	Total Funds:	\$ 2,531,721.32	

Benefit Report Type:

Direct (Households)

Proposed Beneficiaries	Total	Low	Mod	Low/Mod%
# Owner Households	10		10	100.00
# of Households	10		10	100.00
Proposed Accomplishments	т	otal		
# of Singlefamily Units	1	0		
# of Housing Units	1	0		
# of Properties	1	0		

Proposed budgets for organizations carrying out Activity:

Responsible Organization	Organization Type	Proposed Budget
City of Columbus1	Unknown	\$ 2,531,721.32

Location Description:

766 Carpenter St. 829 Carpenter St. 733 Heyl Pre Dev 808 Heyl 833 Heyl 898 Heyl

Organization Type	Proposed Budget
Unknown	\$ 2,531,721.32



905 Heyl 740 S. 18th 847 S. 18th 853 S. 18th 875 S. 18th 886 S. 18th split funded w/ NSP2, units added to NSP2

Activity Description:

This project consists of ten single family homes which are being redeveloped for sale or lease purchase. Reduced budget by \$273.74 for cancelled balance of P.O. on 847-49 S 18th. Reduced budget by \$8,327.35 for cancelled balance of P.O. on 808 Heyl. Increased budget for split funded project at 886 S 18th (\$24,134.83). Units and beneficiaries listed under NSP2 Action Plan for CDFAP. Added Full Dev funds in NSP1: \$129,594.14. Additional \$7,676.65 added for FD out of NSP1. Reduced budget by \$10,621.31 for cancelled balance of P.O. on 833-35 Heyl. Reduced budget by \$529.48 for cancelled balance of P.O. on 853-55 S 18th. Reduced budget by \$163.51 + \$1,860.95 for cancelled balance of P.O. on 875 S 18th. Reduced budget by \$1,925.00 for cancelled balance of P.O. on 787-89 Heyl. Reduced budget by \$2,060.00 for cancelled balance of P.O. on 733 Heyl. Reduced budget by \$5,815.70 for cancelled balance of P.O. on 898 Heyl.

None

Environmental Assessment: COMPLETE		
Environmental Reviews:	None	
Activity Attributes:	None	
Activity Supporting Documen	ts:	

Community Development Systems Disaster Recovery Grant Reporting System (DRGR)



4410-440506-CHP CHP- SINGLE FAMILY HOUSING

Activity Type:	Activity Status:	
Construction of new housing	Completed	
Project Number:	Project Title:	
NSF-HO-E	(E)Redevelop; NSF-Hom	eownership
Projected Start Date:	Projected End Date:	
10/19/2010	04/02/2011	
Project Draw Block by HUD:	Project Draw Block D	ate by HUD:
Not Blocked		
Activity Draw Block by HUD:	Activity Draw Block D	ate by HUD:
Not Blocked		
Block Drawdown By Grantee:	Total Budget:	\$ 2,103,224.80
Not Blocked	Most Impacted and	
National Objective:	Distressed Budget:	\$ 0.00
.MMI: Low, Moderate and Middle Income National Objective for	Other Funds:	\$ 0.00
NSP Only	Total Funds:	\$ 2,103,224.80

Benefit Report Type:

Direct (Households)

Proposed Beneficiaries	Total	Low	Mod	Low/Mod%
# Owner Households	10		10	100.00
# of Households	10		10	100.00
Proposed Accomplishments	-	Total		
# of Singlefamily Units		10		
# of Housing Units		10		

Proposed budgets for organizations carrying out Activity:

Responsible	Organization
Receptioners	organization

City of Columbus1	
-------------------	--

Location Description:

278 N. 20th St. 171 N. 21st St. 175 N. 21st St. 176 N. 21st St. 232 N. 21st St. 276 N. 21st St. 280 N. 21st St.

Organization Type	Proposed Budget
Unknown	\$ 2,103,224.80



253 N. 22nd St. 257 N. 22nd St. 195 N. 21st St.

Activity Description:

This project consists of nine new build single family homes.

Cancelled balance of PO for project completion on 253 N 22nd (29,825.22).

Cancelled balance of remaining funds for 175 N 21st (15,160.42) Re obligated \$4,507 prior to deadline for newly reported expenditures.

Cancelled balance of remaining funds for 195 N 21st (91,045.16), could not be expended prior to 100% completion deadline. Re obligated \$60,000 prior to deadline for newly reported expenditures. Reduced final balance by \$304.20 to use for other projects.

Cancelled balance of \$450 and moved it to FDA 158 W Park to use funds. Updated 1/2/15 Reduced budget by \$36.47, funds no longer needed. 10/6/16

Environmental Assessment:	COMPLETED	
Environmental Reviews:	None	
Activity Attributes:	None	
Activity Supporting Document	s:	None





Grantee Activity Number:

4410-440506-CHP-1072 LONG CONDO PROJECTS

Activity Title:

COLUMBUS HOUSING PART.

Activity Type:	Activity Status:		
Rehabilitation/reconstruction of residential structures	Completed		
Project Number:	Project Title:		
NSF-HO-E	(E)Redevelop; NSF-Hom	eownership	
Projected Start Date:	Projected End Date:		
11/19/2009	11/19/2019		
Project Draw Block by HUD:	Project Draw Block Date by HUD:		
Not Blocked			
Activity Draw Block by HUD:	Activity Draw Block	Date by HUD:	
Not Blocked			
Block Drawdown By Grantee:	Total Budget:	\$ 1,634,940.51	
Not Blocked	Most Impacted and		
National Objective:	Distressed Budget:	\$ 0.00	
LMMI: Low, Moderate and Middle Income National Objective for	Other Funds:	\$ 0.00	
NSP Only	Total Funds:	\$ 1,634,940.51	
Ranafit Banart Tuna			
Benefit Report Type:			

Direct (Households)	
---------------------	--

Proposed Beneficiaries # Owner Households # of Households	Total 7 7	Low	Mod	Low/Mod% 0.00 0.00
Proposed Accomplishments		Total		
# of Singlefamily Units		7		
# of Housing Units		7		
# of Properties		7		

Proposed budgets for organizations carrying out Activity:

Responsible Organization

City of Columbus1

Location Description:

1072 E LONG ST COLUMBUS 43215

Activity Description:

Organization Type	Proposed Budget
Unknown	\$ 1,634,940.51



A new build condominium project with 7 units. Added \$98,000 to the budget to cover additional costs on the project. Reduced budget by \$5,062.27 for Pre Dev costs that were not expended.

Cancelled balance of funds not expended prior to the 100% expenditure deadline, to be used for other projects. (\$267,783.13) Re obligated \$155,000 for expenditures submitted prior to the 100% deadline. Re obligated \$4,785.91 for expenditures to finish 145 N 21st as part of this project.

Environmental Assessment:	COMPLETED
Environmental Reviews:	None
Activity Attributes:	None

Activity Supporting Documents:





4410-440506/AHT/CUL AFFORDABLE HOUSING TRUST/CUL

Activity Type:	Activity Status:			
Rehabilitation/reconstruction of residential structures	Completed			
Project Number:	Project Title:			
NSF-HO-E	(E)Redevelop; NSF-Hom	(E)Redevelop; NSF-Homeownership		
Projected Start Date:	Projected End Date:	Projected End Date:		
07/31/2010	02/28/2011			
Project Draw Block by HUD:	Project Draw Block Date by HUD:			
Not Blocked				
Activity Draw Block by HUD:	Activity Draw Block D	Date by HUD:		
Not Blocked				
Block Drawdown By Grantee:	Total Budget:	\$ 1,158,133.93		
Not Blocked	Most Impacted and			
National Objective:	Distressed Budget:	\$ 0.00		
LMMI: Low, Moderate and Middle Income National Objective for	Other Funds:	\$ 0.00		
NSP Only	Total Funds:	\$ 1,158,133.93		

Benefit Report Type:

Direct (Households)

Proposed Beneficiaries	Total	Low	Mod	Low/Mod%
# Owner Households	5			0.00
# of Households	5			0.00
Proposed Accomplishments	т	otal		
# of Singlefamily Units	5			
# of Housing Units	5			
# of Properties	5			

Proposed budgets for organizations carrying out Activity:

Responsible Organization	Organization Type	Proposed Budget
City of Columbus1	Unknown	\$ 942,287.00

Location Description:

617 Gilbert St. 681 Gilbert St. 649 S. 22nd St. 706 S. 22nd St. 807 Ann St.



Activity Description:

REHAB RECONSTRUCTION OF 5 HOUSING UNITS Reduced budget by \$33,065.05 for cancelled balance of P.O.'s on 649 S 22nd (15,812.41), and 617 Gilbert (17,252.64).

Activity Supporting Documents	:	None	
Activity Attributes:	None		
Environmental Reviews:	None		
Environmental Assessment:	COMPLETED		





4410-440509 COLUMBUS URBAN LEAGUE CUL/HOMEBUYER ED

		•••••				
Activity Type:			Activity Status:			
Public services		Completed				
Project Number:			Project Title:			
NSF-HO-E			(E)Redevelop; NSF-Hor	neownership		
Projected Start Date:		Projected End Date:				
10/01/2009			07/31/2010			
Project Draw Block by HUD: F		Project Draw Block Date by HUD:				
Not Blocked						
Activity Draw Block by HUD:			Activity Draw Block	Date by HUD:		
Not Blocked						
Block Drawdown By Grantee:			Total Budget:	\$ 115,195.27		
Not Blocked			Most Impacted and			
National Objective:			Distressed Budget:	\$ 0.00		
LMMI: Low, Moderate and Middle Ind	come National Objective for		Other Funds:	\$ 0.00		
NSP Only			Total Funds:	\$ 115,195.27		
Benefit Report Type: Direct (Households)		Tatal				
Proposed Beneficiaries # of Households		Total 140	Low	Mod Low/Mod% 0.00		
Proposed budgets for organiza	ations carrying out Activity:	:				
Responsible Organization City of Columbus1			Organization Type Unknown	Proposed Budget \$ 0.00		
Location Description:						
788 Mt. Vernon Ave Columbus, OH	43203-1408					
Activity Description: HOMEBUYER EDUCATION 24CFR570.201(E)PS FOR HB COUI Original estimate of 140 households Added \$73,693 for new contract to u	to receive Homebuyer Education	n Counseli	ng.			
Environmental Assessment:	EXEMPT					
Environmental Reviews:	None					
Activity Attributes:	None					



Environmental Reviews: None

Activity Supporting Documents:





4410-440509 MORPC/HOMEBUYER ED MORPC/HOMEBUYER ED

Activity Type:		Activity Status:		
Public services		Completed		
Project Number:		Project Title:		
NSF-HO-E		(E)Redevelop; NSF-Ho	omeow	nership
Projected Start Date: Projected End Date			:	
10/01/2009	07/31/2010			
Project Draw Block by HUD:	Project Draw Block Date by HUD:			by HUD:
Not Blocked				
Activity Draw Block by HUD:		Activity Draw Block	k Date	by HUD:
Not Blocked				
Block Drawdown By Grantee:		Total Budget:	\$	89,209.27
Not Blocked		Most Impacted and		
National Objective:		Distressed Budget:	: \$	0.00
LMMI: Low, Moderate and Middle Income National Objective for		Other Funds:	\$	0.00
NSP Only		Total Funds:	\$	89,209.27
Benefit Report Type:				
Direct (Households)				
Proposed Beneficiaries	Total	Low	Mod	Low/Mod%
# of Households	100	2011		0.00
Proposed budgets for organizations carrying out Activity:				
Responsible Organization		Organization Type		Proposed Budget
City of Columbus1		Unknown		\$ 49,269.00

Location Description:

50 W. GAY ST SUB - MORPC 111 LIBERTY ST STE 100 COLS OH 43215

Activity Description:

HOMEBUYER EDUCATION 24CFR570.201(E)PS FOR HB COUNSELING Original estimate of 100 households to receive Homebuyer Education Counseling. Added \$43,033 for new contract to use available NSP1 funds.



Environmental Assessment:	EXEMPT
Environmental Reviews:	None
Activity Attributes:	None

Activity Supporting Documents:





4410-440509-OSU/Homebuyer Ed Homebuyer Ed-OSU-440509

		440505		
Activity Type:		Activity Status:		
Public services Completed				
Project Number:	Project Title:			
NSF-HO-E		(E)Redevelop; NSF-Homeownership		
Projected Start Date:		Projected End Date:		
06/01/2012		12/31/2012		
			Data by U	יחוי
Project Draw Block by HUD: Not Blocked		Project Draw Block		00.
		Activity Drow Block	Data by U	חוו.
Activity Draw Block by HUD: Not Blocked		Activity Draw Block	а рате ру п	UD:
Block Drawdown By Grantee:		Total Budget:	\$ 26,29	8.11
Not Blocked		Most Impacted and		
National Objective:		Distressed Budget:	+	
LMMI: Low, Moderate and Middle Income National Objective for		Other Funds:	\$ 0.00	
NSP Only		Total Funds:	\$ 26,29	8.11
Benefit Report Type: Direct (Households)				
Proposed Beneficiaries	Total	Low	Mod	Low/Mod%
# of Households	100	100		100.00
Proposed budgets for organizations carrying out Activity:		Organization Turn	Dron	acad Budgat
Responsible Organization City of Columbus2		Organization Type Local Government		osed Budget
		Local Government	ψ 20,-	00.00
Location Description:				
Activity Description: Provide homebuyer education and credit counseling to NSP1 eligible I	homebuy	ers.		
Environmental Assessment: EXEMPT				
Environmental Reviews: None				
Activity Attributes: None				
Activity Supporting Documents: None				

394



None

Grantee Activity Number: Activity Title:

4410-440509/CHP/HOMEBUYER ED CHP/HOMEBUYER ED 440509

Activity Type:		Activity Status:		
Public services	Completed			
Project Number:	Project Title:			
NSF-HO-E	(E)Redevelop; NSF-Homeownership			hip
Projected Start Date:	Projected End Date:			
07/01/2009		07/31/2010		
Project Draw Block by HUD:		Project Draw Block	Date by H	HUD:
Not Blocked				
Activity Draw Block by HUD:		Activity Draw Block	Date by	HUD:
Not Blocked				
Block Drawdown By Grantee:		Total Budget:	\$ 216	,931.00
Not Blocked		Most Impacted and		,001100
National Objective:		Distressed Budget:)
LMMI: Low, Moderate and Middle Income National Objective for		Other Funds:	\$ 0.00)
NSP Only		Total Funds:	\$ 216	,931.00
Benefit Report Type: Direct (Households)				
Proposed Beneficiaries	Total	Low	Mod	Low/Mod%
# of Households	680			0.00

Proposed budgets for organizations carrying out Activity:

Responsible Organization	Organization Type	Proposed Budget
City of Columbus1	Unknown	\$ 100,344.00

Location Description:



COLUMBUS HOUSING PARTNERSHIP 562 E MAIN ST COLS 43215

Activity Description:

HOMEBUYER EDUCATION 24CFR570.201(E)PS FOR HB COUNSELING Original estimate of 680 households to receive Homebuyer Education Counseling. Additional contract added 6/20/12 for \$116,587

Environmental Assessment:	EXEMPT	
Environmental Reviews:	None	
Activity Attributes:	None	
Activity Supporting Documents:		None





4410-440509/HOTH/HOMEBUYER ED HOTH/HOMEBUYER ED

······································				
Activity Type:		Activity Status:		
Public services		Completed		
Project Number:	iber: Project Title:			
NSF-HO-E	(E)Redevelop; NSF-Homeownership			nership
Projected Start Date:		Projected End Date:		
10/01/2009		08/31/2010		
Project Draw Block by HUD:		Project Draw Block Date by HUD:		
Not Blocked				
Activity Draw Block by HUD:		Activity Draw Block	< Date	e by HUD:
Not Blocked				
Block Drawdown By Grantee:		Total Budget:	9	\$ 79,540.00
Not Blocked		Most Impacted and		-,
National Objective:		Distressed Budget	: \$	S 0.00
LMMI: Low, Moderate and Middle Income National Objective for		Other Funds:	\$	S 0.00
NSP Only		Total Funds:	\$	\$ 79,540.00
Benefit Report Type: Direct (Households)				
Proposed Beneficiaries	Total	Low	Mod	Low/Mod%
# of Households	100			0.00
Proposed budgets for organizations carrying out Activity	:			
Responsible Organization		Organization Type		Proposed Budget
City of Columbus1		Unknown		\$ 42,306.00
Location Description:				
50 WEST GAY ST. COLS. OHIO 43215				
SUB - HOTH 4318 WESTLAND MALL, COLS 43229				
Activity Description:				
HOMEBUYER EDUCATION 24CFR570.201(E)PS FOR HB COUNSELING				

Original estimate of 100 households to receive Homebuyer Education Counseling. Added \$37,234 for new contract to use available NSP1 funds.



Environmental Assessment:EXEMPTEnvironmental Reviews:NoneActivity Attributes:None

Activity Supporting Documents:

None

Project # / NSF-RO-E / (E) Rental Over 50% AMI





Grantee Activity Number: Activity Title:

440506-COLUMBUS COMPACT-Rental Compact-Rental

Activity Type:	Activity Status:			
Rehabilitation/reconstruction of residential structures	Completed			
Project Number:	Project Title:			
NSF-RO-E	(E) Rental Over 50% AMI			
Projected Start Date:	Projected End Date:			
09/19/2010	05/30/2013			
Project Draw Block by HUD:	Project Draw Block D	ate by HUD:		
Not Blocked				
Activity Draw Block by HUD:	Activity Draw Block D	ate by HUD:		
Not Blocked				
Block Drawdown By Grantee:	Total Budget:	\$ 543,369.15		
Not Blocked	Most Impacted and			
National Objective:	Distressed Budget:	\$ 0.00		
LMMI: Low, Moderate and Middle Income National Objective for	Other Funds:	\$ 0.00		
NSP Only	Total Funds:	\$ 543,369.15		

Benefit Report Type:

Direct (Households)

Proposed Beneficiaries	Total	Low	Mod	Low/Mod%
# Renter Households	3	3		100.00
# of Households	3	3		100.00
Proposed Accomplishments	т	otal		
# of Singlefamily Units	3			
# of Housing Units	3			
# of Properties	3			

Proposed budgets for organizations carrying out Activity:

Responsible Organization	Organization Type	Proposed Budget
City of Columbus2	Local Government	\$ 543,369.15

Location Description:

1023-25 E Main 1049 E Main

Activity Description:



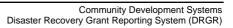


3 properties converted to Rental units based on the attached memo description.

Environmental Assessment:	COMPLETED	
Environmental Reviews:	None	
Activity Attributes:	None	
Activity Supporting Document	s:	N

None

Project # / SetAside-HO-B / (B) Purchase & Rehab; 25% SetAside for





4410-440510-HFHGC HFHGC-25% SET ASIDE

Activity Type:	Activity Status:	
Construction of new housing	Completed	
Project Number:	Project Title:	
SetAside-HO-B	(B) Purchase & Rehab; 2	5% SetAside for
Projected Start Date:	Projected End Date:	
08/31/2010	04/30/2011	
Project Draw Block by HUD:	Project Draw Block Date by HUD:	
Not Blocked		
Activity Draw Block by HUD:	Activity Draw Block D	Date by HUD:
Not Blocked		
Block Drawdown By Grantee:	Total Budget:	\$ 999,800.22
Not Blocked	Most Impacted and	
National Objective:	Distressed Budget:	\$ 0.00
LH25: Funds targeted for housing for households whose incomes	Other Funds:	\$ 0.00
are at or under 50% Area Median Income.	Total Funds:	\$ 999,800.22

Benefit Report Type:

Direct (Households)

Proposed Beneficiaries	Total	Low	Mod	Low/Mod%
# Owner Households	11			0.00
# of Households	11			0.00
Proposed Accomplishments		Total		
# of Singlefamily Units		11		
# of Housing Units		11		

Proposed budgets for organizations carrying out Activity:

Responsible Organization

City of Colum	nbus1
---------------	-------

Location Description:

1354 Minnesota 1358 Minnesota 1664 Minnesota 1455 Myrtle 83 S. Eureka - balance of \$199.78 cancelled per Randi, not needed 280 S. Eureka 287 S. Eureka

Organization Type	Proposed Budget
Unknown	\$ 999,800.22



323 S. Eureka 388 S. Eureka 62 N. Burgess 1362 Minnesota

Activity Description:

This project consists of eleven single family homes which are being redeveloped or new built for sale.

Environmental Assessment:	COMPLETED		
Environmental Reviews:	None		
Activity Attributes:	None		
Activity Supporting Documents	:	None	

Project # / SetAside-RO-B / (B) Purchase & Rehab; 25% SetAside for





Grantee Activity Number:

Activity Title:

4410-440511 BOULEVARD HOMES - 25% -RENTAL NSP1/7-0109/269/ SCATTERED SITES

Activity Type:	Activity Status:		
Rehabilitation/reconstruction of residential structures	Completed		
Project Number:	Project Title:		
SetAside-RO-B	(B) Purchase & Rehab; 25% SetAside for		
Projected Start Date:	Projected End Date:		
09/01/2010	09/01/2011		
Project Draw Block by HUD:	Project Draw Block D	ate by HUD:	
Not Blocked			
Activity Draw Block by HUD:	Activity Draw Block D	Date by HUD:	
Not Blocked			
Block Drawdown By Grantee:	Total Budget:	\$ 521,050.00	
Not Blocked	Most Impacted and		
National Objective:	Distressed Budget:	\$ 0.00	
LH25: Funds targeted for housing for households whose incomes	Other Funds:	\$ 0.00	
are at or under 50% Area Median Income.	Total Funds:	\$ 521,050.00	
Benefit Report Type:			

Direct (Households)

Proposed Beneficiaries # Renter Households # of Households	Total 15 15	Low	Mod	Low/Mod% 0.00 0.00
Proposed Accomplishments # of Singlefamily Units # of Housing Units	T (15			

Proposed budgets for organizations carrying out Activity:

Responsible Organization	Organization Type	Proposed Budget
City of Columbus1	Unknown	\$ 521,050.00

Location Description:

42 West Park 134 West Park 210 West Park 297 West Park 124 S. Princeton 208 S. Princeton



274 Avondale 41 Dakota 300 Dakota 82 Cypress 245 Cypress 251 Cypress 261 Hawkes 849 Rich St 259 S. Yale

Activity Description:

15 scattered SF homes for new build or rehab of existing structures to be used for rental housing.

Activity Supporting Document	s:	None
Activity Attributes:	None	
Environmental Reviews:	None	
Environmental Assessment:	COMPLETED	



Grantee Activity Number:

Activity Title:

4410-440511 CHP - WHITTIER 25% SET ASIDE -RENTAL WHITTIER LANDING/NSP/7-0109/270

Activity Type:	Activity Status:		
Rehabilitation/reconstruction of residential structures	Completed		
Project Number:	Project Title:		
SetAside-RO-B	(B) Purchase & Rehab; 2	5% SetAside for	
Projected Start Date:	Projected End Date:		
08/20/2010	08/11/2011		
Project Draw Block by HUD:	Project Draw Block Date by HUD:		
Not Blocked			
Activity Draw Block by HUD:	Activity Draw Block D	ate by HUD:	
Not Blocked			
Block Drawdown By Grantee:	Total Budget:	\$ 1,505,400.00	
Not Blocked	Most Impacted and		
National Objective:	Distressed Budget:	\$ 0.00	
LH25: Funds targeted for housing for households whose incomes	Other Funds:	\$ 0.00	
are at or under 50% Area Median Income.	Total Funds:	\$ 1,505,400.00	

Direct (Households)

Proposed Beneficiaries # Renter Households # of Households	Total 27 27	Low	Mod	Low/Mod% 0.00 0.00
Proposed Accomplishments	T	Total		
# of Singlefamily Units	2	27		
# of Housing Units	2	27		
# of Properties	2	27		

Proposed budgets for organizations carrying out Activity:

Responsible Organization

City of Columbus1

Location Description:

875 Gilbert876 Linwood834 Gilbert871 Gilbert

Organization Type	Proposed Budget
Unknown	\$ 1,505,400.00



874 Gilbert 1123 Columbus 1129 E. Columbus St. 785 S. 22nd 898 S. 22nd 571 Seiber 939 Wilson 720 Seibert 1147 Sycamore 1151 Sycamore 1110 Stanley 961Oakwood 951 Seymour 1092 Seymour 795 S. Champion 871 Studer 915 Studer 939 Studer 871 Wilson 992 Wilson 935 Wilson 973 Wilson 1051 - 1053 Oakwood

Activity Description:

Scattered site single family homes that are new build/rehab projects to provide affordable rental housing.

Environmental Assessment:	COMPLETED	
Environmental Reviews:	None	
Activity Attributes:	None	
Activity Supporting Document	s:	None





Grantee Activity Number:

4410-440511 FRANKLINTON - 25% - RENTAL

Activity Title:

FDA/NSP1/2-2610/271

Activity Type:	Activity Status:		
Rehabilitation/reconstruction of residential structures	Completed		
Project Number:	Project Title:		
SetAside-RO-B	(B) Purchase & Rehab; 25% SetAside for		
Projected Start Date:	Projected End Date:		
06/02/2010	08/10/2010		
Project Draw Block by HUD:	Project Draw Block Date by HUD:		
Not Blocked			
Activity Draw Block by HUD:	Activity Draw Block D	ate by HUD:	
Not Blocked			
Block Drawdown By Grantee:	Total Budget:	\$ 858,022.00	
Not Blocked	Most Impacted and		
National Objective:	Distressed Budget:	\$ 0.00	
LH25: Funds targeted for housing for households whose incomes	Other Funds:	\$ 0.00	
are at or under 50% Area Median Income.	Total Funds:	\$ 858,022.00	
Benefit Report Type:			

Direct (Households)

Proposed Beneficiaries # Renter Households # of Households	Total 4 4	Low	Mod	Low/Mod% 0.00 0.00
Proposed Accomplishments # of Singlefamily Units # of Housing Units	T c 7 7	otal		

Proposed budgets for organizations carrying out Activity:

Responsible Organization	Organization Type	Proposed Budget
City of Columbus1	Unknown	\$ 37,200.00

Location Description:

28-30, 85-87 CYPRESS, 147-49 DAKOTA, 817-19 BELLOWS

Activity Description:

3 duplexes and 1 SF home to be demolished and new built or rehab to the existing structure and used for rental properties.



Environmental Assessment:COMPLETEDEnvironmental Reviews:NoneActivity Attributes:NoneActivity Supporting Documents:

None



Grantee Activity Number: Activity Title:

4410-440511 HILLTOP-25% RENTAL HILLTOP HOUSING/NSP1/7-0109/265

Activity Type:	Activity Status:			
Rehabilitation/reconstruction of residential structures	Completed			
Project Number:	Project Title:	Project Title:		
SetAside-RO-B	(B) Purchase & Rehab; 2	(B) Purchase & Rehab; 25% SetAside for		
Projected Start Date:	Projected End Date:	Projected End Date:		
08/13/2010	08/13/2011			
Project Draw Block by HUD:	Project Draw Block Date by HUD:			
Not Blocked				
Activity Draw Block by HUD:	Activity Draw Block D	ate by HUD:		
Not Blocked				
Block Drawdown By Grantee:	Total Budget:	\$ 1,565,054.67		
Not Blocked	Most Impacted and			
National Objective:	Distressed Budget:	\$ 0.00		
LH25: Funds targeted for housing for households whose incomes	Other Funds:	\$ 0.00		

Benefit Report Type:

Direct (Households)

Proposed Beneficiaries	Total	Low	Mod	Low/Mod%
# Renter Households	30			0.00
# of Households	30			0.00
Proposed Accomplishments		Total		
# of Singlefamily Units		30		
# of Housing Units		30		

Proposed budgets for organizations carrying out Activity:

Responsible Organization	Organization Type	Proposed Budget
City of Columbus1	Unknown	\$ 1,565,054.67

Location Description:

109 N. Burgess	147 Belvidere Ave.
271 S. Highland Ave	162 N. Eureka Ave.
75 Powell	716 S. Terrace Ave
102 N. Ogden	682 S. Ogden Ave
112 S. Richardson	664 S. Wayne Ave.
137 S. Richardson Ave	575 S. Eureka Ave.
349 S. Wheatland Ave	563 S. Wayne Ave



96 S. Warren Ave.	433 S. Burgess Ave.
146 N. Ogden Ave.	364 Midland Ave
166 N. Wayne Ave.	361 S. Richardson Ave.
230 S. Eureka Ave.	361 S. Burgess Ave.
337 S. Ogden Ave.	334 N. Ogden Ave.
2227 Safford Ave.	320 Midland Ave.
227 Columbian Ave.	205 N. Powell Ave.
211 N. Terrace Ave.	271 S. Highland Ave

Activity Description:

Scattered site, single family development for new build/rehab projects to provide affordable rental housing. Project completed, cancelled remaining balance of \$11,174.33.

Environmental Assessment:	COMPLETED
Environmental Reviews:	None
Activity Attributes:	None

Activity Supporting Documents:

None



Grantee Activity Number: Activity Title:

4410-440511-AHT 25% - RENTAL AHT/CORNERSTONE/NSP1/2-2610/272

Activity Type:	Activity Status:		
Rehabilitation/reconstruction of residential structures	Completed		
Project Number:	Project Title:		
SetAside-RO-B	(B) Purchase & Rehab; 2	(B) Purchase & Rehab; 25% SetAside for	
Projected Start Date:	Projected End Date:		
08/10/2010	08/11/2011		
Project Draw Block by HUD:	Project Draw Block Date by HUD:		
Not Blocked			
Activity Draw Block by HUD:	Activity Draw Block D	ate by HUD:	
Not Blocked			
Block Drawdown By Grantee:	Total Budget:	\$ 469,460.18	
Not Blocked	Most Impacted and		
National Objective:	Distressed Budget:	\$ 0.00	
LH25: Funds targeted for housing for households whose incomes	Other Funds:	\$ 0.00	
are at or under 50% Area Median Income.	Total Funds:	\$ 469,460.18	

Benefit Report Type:

Direct (Households)

Proposed Beneficiaries	Total	Low	Mod	Low/Mod%
# Renter Households	4			0.00
# of Households	4			0.00
Proposed Accomplishments		Total		
# of Singlefamily Units		4		
# of Housing Units		4		
# of Properties		1		
# of Singlefamily Units # of Housing Units		4		

Proposed budgets for organizations carrying out Activity:

Responsible Organization	Organization Type	Proposed Budget
City of Columbus1	Unknown	\$ 423,771.00

Location Description:

1221-1227 S. 22ND ST

Activity Description:

Quad rehab project to provide affordable rental housing.

Unknown	\$ 423,771.00	



Environmental Assessment:	COMPLETED	
Environmental Reviews:	None	
Activity Attributes:	None	
Activity Supporting Document	s:	None

Action Plan Comments:

MILLER, All activities reviewed to date (6-25-09) are found to be acceptable with no further corrective actions noted. All activities entered into DRGR through 6-25-09 are approvable.
MILLER, All NSP activities reviewed to date (7-9-09) are found to be acceptable with no further corrective actions noted. All activities entered into DRGR through 7-9-09 are approvable.

- MILLER, All of the activities reviewed to date (8-13-08) are found to be acceptable without any further corrective actions noted as part of the review. All activities entered into DRGR thourgh 8-13-09 are approvable.
- MILLER, All activities reviewed to date (8-31-09 are found to be acceptable without any further corrective actions noted as part of the review. All activities entered into DRGR through 8-31-09 are approvable.

MILLER, All activities review to 12-01-09 are found to be acceptable without any further corrective actions noted as part of the review. All activities entered into DRGR through 12-01-09 are approvable.

MILLER, All activities reviewed to 12-01-09 are found to be acceptable without any further corrective actions noted as part of the review. All activities entered into DRGR through 12-01-09 are approvable.

Bilodeau, Action Plan updates are found to be acceptable without any further corrective actions noted as part of the review. - BLG 4/5/10

Bilodeau, Action Plan updates are found to be acceptable without any further corrective actions noted as part of the review. - BLG 4/21/10

Approved - TB - 4/22/10

Reviewer - Approved: Richard Hendershot 4/30/10



- Darton, Kyle Action Plan updates are found to be acceptable without any further corrective actions noted as part of the review.-KJD 6/30/2010
- Reviewer Action Plan is found to be acceptable, but the grantee will be required to change the landbanking activity that claims LH25 as the National Objective. BLG 7/28/10
- Darton, Kyle Grantee updated action plan activities to reflect progress. Still need to change LH25 land banking activities (after QPR submission). KD 10.27.10
- Darton, Kyle grantee updated activities to comply with program progress. Changes found to be acceptable. KJD 01.24.11
- Reviewer Concurrence with Reviewer's comments and we recommend approval: RTH 1/24/11
- Darton, Kyle Grantee updated action plan to reflect 'action item' update request. Changes found to be acceptable. KD 2.18.11
- Reviewer Concurrence with Reviewer's comments and we recommend approval: RTH 2/18/11
- Darton, Kyle Grantee made minor changes to the action plan, updating redevelopment and LH25 budgets. Changes found to be acceptable. KD 4.27.11
- Reviewer Concurrence and approval: RTH 4/28/11
- Reviewer Grantee made changes to reflect the activity that had occured in the second quarter of 2011. All changes deem acceptable.-BW 7/19/11
- Bilodeau, Approved TB 7/19/11
- Reviewer Grantee made only minor changes to Action Plan this quarter. After reviewing the Action Plan, I find the document to be acceptable and recommend approval. -BW 10/24/11
- Bilodeau, Approved TB 10/25/11
- Reviewer Grantee added estimated PI to the action plan. Made slight changes to budgets to account for 2012 Q1 upcoming activity. Recommend Approval. BW 1/27/12.
- Reviewer Recommend approval. RTH 1/27/12
- Reviewer Grantee made quarterly changes to their program. The major change was to deduct \$200,000 from Finance staff and place that into the program for housing. They are waiting for projects to materialize before it is placed into an activity or project. Recommend Approval. BW 4/23/12
- Reviewer Recommend Approval. RTH 4/23/12
- Reviewer Per discussion with Program Manager, approving Action Plan so grantee can submit QPR. BW 7/26/12
- Reviewer Grantee has made slight changes to budget for the third quarter of 2012. Budgets sum up to an amount below the Grant amount and estimated PI. Recommend Approval. BW 10/22/12
- Reviewer Recommend approval: RTH 10/23/12
- Reviewer Grantee has made minor changes that will more accurately implement the NSP 1 program. They sent us an email that details the changes made from the last quarter. Admin is still under the 10% cap that encompasses the grant amount plus the estimated PI. Recommend Approval. BW 1/24/13
- Reviewer Recommend Approval: RTH 1/25/13



- Reviewer Grantee has made minor changes to correspond to the actual budgets spent in the 1st Quarter of 2013. Admin is under the cap and their LH25 has been met at this point. Recommend Approval. BW 4/25/13
- Reviewer Recommend Approval: RTH 4/26/13
- Reviewer Grantee has marked activities as completed, thus meaning they had to submit their action plan for approval. No budgetary changes. Recommend Approval. BW 7/23/13
- Reviewer Recommend Approval: RTH 7/23/13
- Reviewer Recommend Approval: RTH 11/7/13
- Reviewer Recommend Approval: RTH
- Reviewer Recommend Approval: RTH
- White, Brian No issues. Money moved around to finish a few houses. Recommend Approval. BW 10/28/14
- White, Brian No issues found. Action plan changes needed to add expenditures into QPR. Recommend approval. BW 11/24/14
- White, Brian Action plan amendments were to one activity to finish the project. No issues. Recommend Approval. BW 1/20/15
- White, Brian Amendments to add money to a property to finish the project. No other issues. Recommend Approval. BW 4/24/15
- White, Brian No issues found. Admin well within 10% cap. Recommend Approval. BW 7/28/15
- White, Brian No issues found. No changes made to plan. Recommend Approval. BW 4/22/16
- White, Brian Rejecting the Action Plan so the city of Columbus can add an activity to the plan. BW 10/4/16
- White, Brian City added the activity for 145 Cypress. No other changes made. Admin under 10% cap. Recommend Approval. BW 10/5/16
- White, Brian City went through the action plan and updated the activities by marking them complete when appropriate. Recommend Approval. BW 10/12/16
- White, Brian No changes reported by the grantee. Recommend Approval. BW 1/9/17
- White, Brian The city added five activities for homes for those up to 120% of AMI. Budgets were switched around to add these activities. Recommend Approval. BW 7/20/17
- White, Brian NO changes in the Action Plan. Recommend Approval. BW 1/10/18
- White, Brian City made action plan changes associated with flags generated by DRGR. Budget was decreased due to a finished project not using allocated funding. Recommend Approval. BW 1/29/18
- White, Brian City changed some flagged issues within the action plan. No issues found. Recommend Approval. BW 4/10/18
- White, Brian Changed the budget on a few activities this quarter. Recommend Approval. BW 1/28/21

Action Plan History

Version

Date



B-08-MN-39-0005 AP#26 B-08-MN-39-0005 AP#25 B-08-MN-39-0005 AP#24 B-08-MN-39-0005 AP#23 B-08-MN-39-0005 AP#22 B-08-MN-39-0005 AP#21 B-08-MN-39-0005 AP#20 B-08-MN-39-0005 AP#19 B-08-MN-39-0005 AP#18 B-08-MN-39-0005 AP#17 B-08-MN-39-0005 AP#16 B-08-MN-39-0005 AP#15 B-08-MN-39-0005 AP#14 B-08-MN-39-0005 AP#13 B-08-MN-39-0005 AP#12 B-08-MN-39-0005 AP#11 B-08-MN-39-0005 AP#10 B-08-MN-39-0005 AP#9 B-08-MN-39-0005 AP#8 B-08-MN-39-0005 AP#7 B-08-MN-39-0005 AP#6 B-08-MN-39-0005 AP#5 B-08-MN-39-0005 AP#4 B-08-MN-39-0005 AP#3 B-08-MN-39-0005 AP#2 B-08-MN-39-0005 AP#1

01/28/2021 04/10/2018 01/29/2018 01/10/2018 07/20/2017 01/09/2017 10/12/2016 10/05/2016 04/22/2016 07/28/2015 04/24/2015 01/20/2015 11/24/2014 10/28/2014 07/22/2014 04/28/2014 11/07/2013 07/23/2013 04/26/2013 01/25/2013 10/23/2012 07/26/2012 04/23/2012 01/27/2012 10/25/2011 07/28/2010

